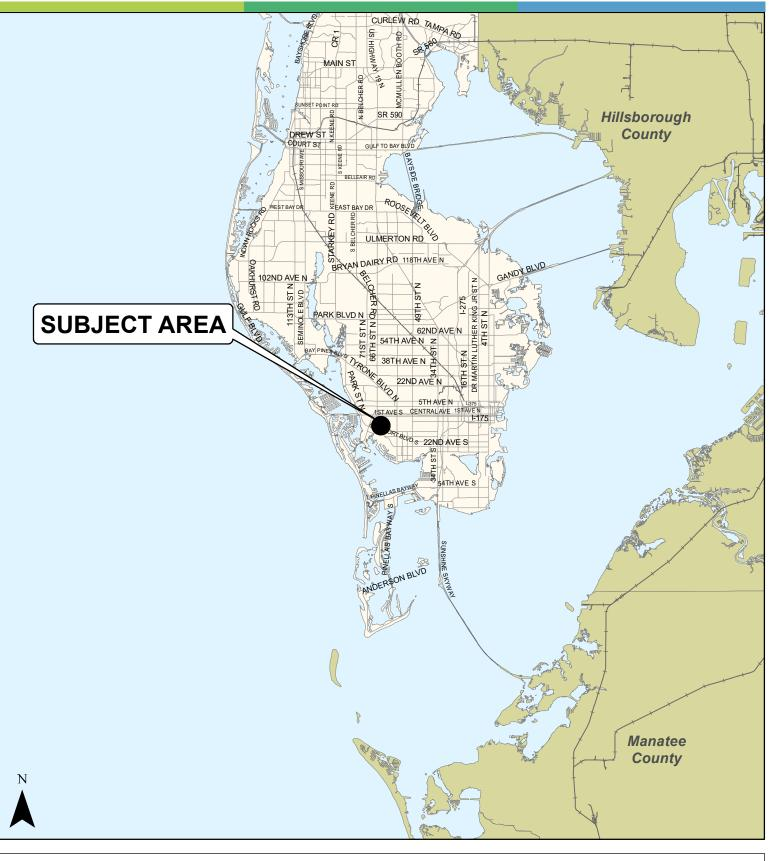
Case CW20-16 Map 1: Location Map

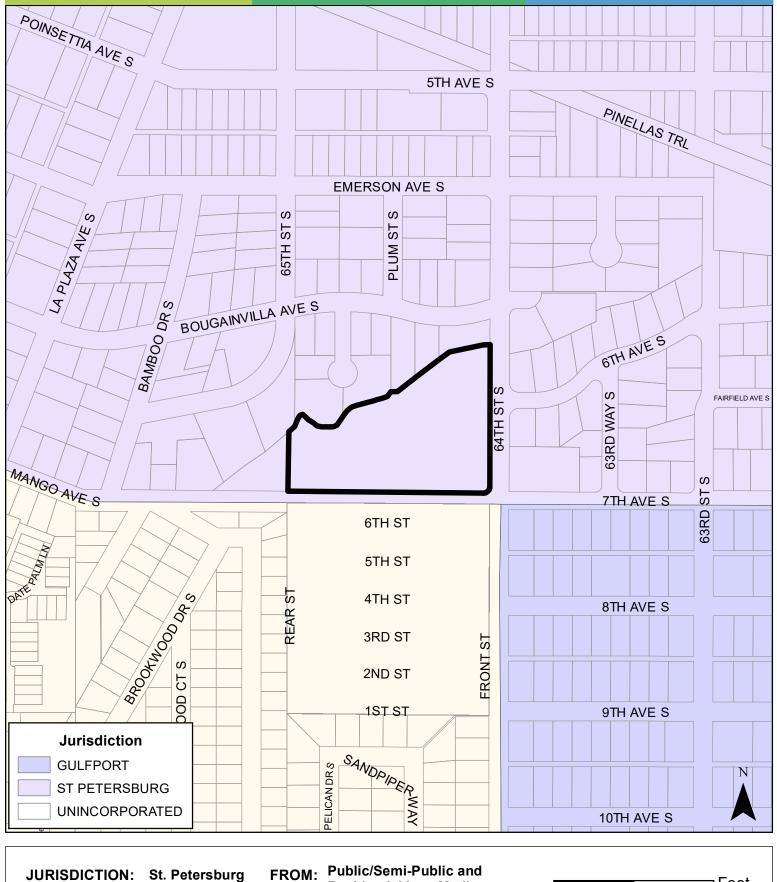




JURISDICTION: St. Petersburg	FROM:	M: Public/Semi-Public and Residential Low Medium	Miles			
AREA:	4.37 Acres	TO:	Residential Medium and Residential Low Medium	0	4	8

Case CW20-16 Map 2: Jurisdictional Map

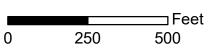




AREA: 4.37 Acres

E Public/Semi-Public and Residential Low Medium Residential Medium and Residential Low Medium

TO:



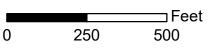
Case CW20-16 Map 3: Aerial Map





JURISDICTION:	St. Petersburg	FRO
AREA:	4.37 Acres	TO:

Public/Semi Public and COM: Residential Low Medium Residential Medium and Residential Low Medium



Case CW20-16 Map 4: Current Countywide Plan Map

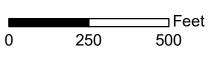




AREA: 4

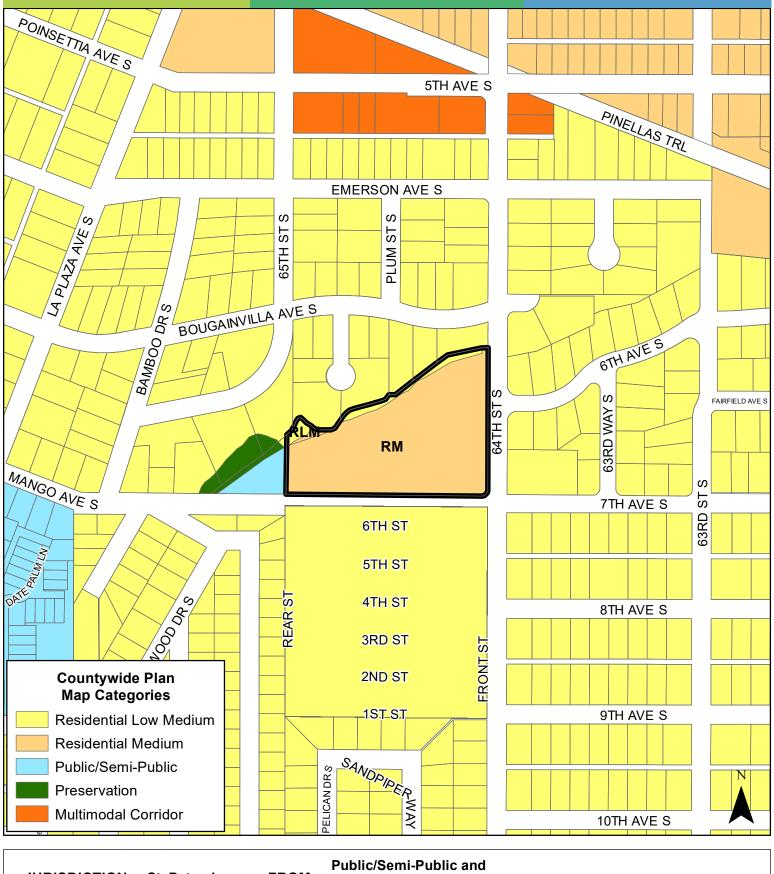
4.37 Acres TO:

Public/Semi-Public and Residential Low Medium Residential Medium and Residential Low Medium



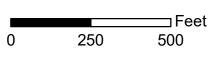
Case CW20-16 Map 5: Proposed Countywide Plan Map





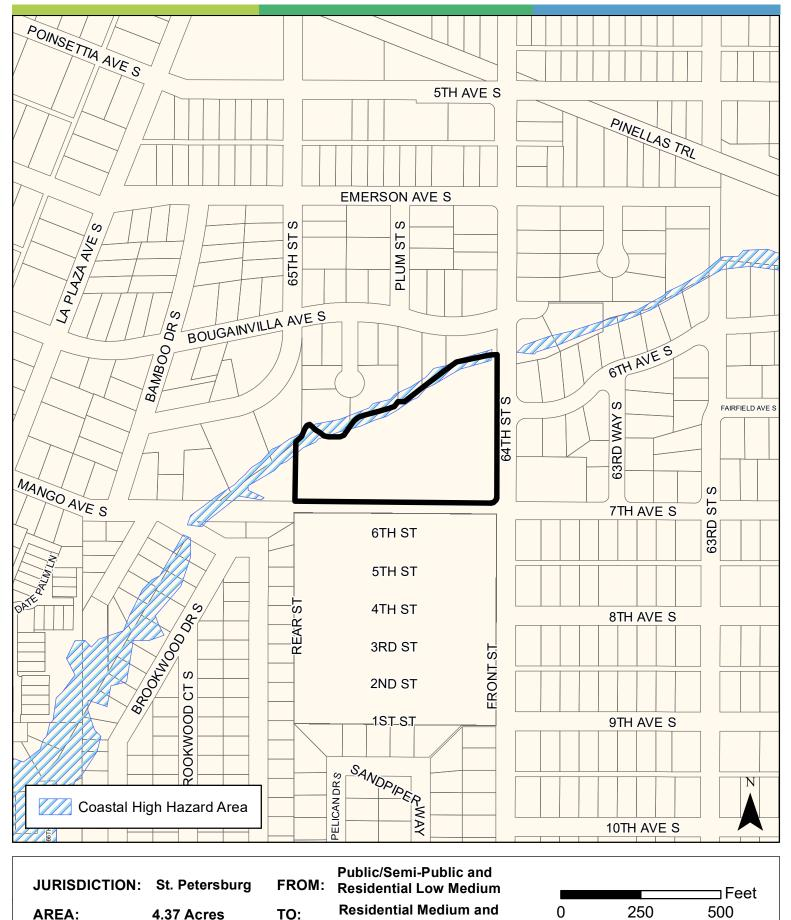
JURISDICTION:St. PetersburgFROM:AREA:4.37 AcresTO:

Public/Semi-Public and Residential Low Medium Residential Medium and Residential Low Medium



Case CW20-16 Map 6: Coastal High Hazard Area





Public/Semi-Public