

OFFICIAL RECORDS AND

LEGISLATIVE SERVICES

CITY OF CLEARWATER

Post Office Box 4748, Clearwater, Florida 33758-4748 600 Cleveland Street, Suite 600, Clearwater, FL 33755 Telephone (727) 562-4090 Fax (727) 562-4086

February 8, 2021

Mr. Charles Thomas Pinellas County Tax Collector 315 Court Street Clearwater, FL 33756

Dear Mr. Thomas:

Pursuant to Florida Statutes, Section 171.091, we have enclosed for filing copies of Ordinance No. 9416-21 & 9422-21 passed and adopted by the City Council of the City of Clearwater on January 21, 2021, annexing certain properties into the municipal boundaries of the City of Clearwater.

When known, the property address is indicated in the title of the first page of each ordinance. If you have any questions, please call me at (727) 562-4093.

Very truly yours,

Judith LaCosse Staff Assistant

Enclosure(s)
Cc: Secretary of State Detizher - (Certified Copies)
State of FL, Exec Office of the Governor - Alexandra La Torre
State of FL, FL Legislative Office of Economic & Demographic
Research -Pam Schenker
Supervisor of Elections Office - Nicole Foglio
Pinellas County Property Appraiser - Mapping Department
County Administrator - Mark S. Woodard
Pinellas County Planning Dept. - Renea Vincent

Frank V. Hibbard, Mayor

Mark Bunker, Councilmember Kathleen Beckman, Councilmember



David Allbritton, Councilmember Hoyt Hamilton, Councilmember

"Equal Employment and Affirmative Action Employer"

KEN BURKE, CLERK OF COUNTY, FL AND COMPTROLLER PINELLAS COUNTY, FL INST# 2021028061 01/28/2021 10:47 AM OFF REC BK: 21362 PG: 870-872 DocType:GOV RECORDING: \$27.00

ORDINANCE NO. 9416-21

AN ORDINANCE OF THE CITY OF CLEARWATER, FLORIDA, ANNEXING CERTAIN REAL PROPERTY LOCATED ON THE NORTH SIDE OF SEDEEVA CIRCLE NORTH, APPROXIMATELY 380 FEET WEST OF NORTH BETTY LANE, WHOSE POST OFFICE ADDRESS IS 1266 SEDEEVA CIRCLE NORTH, CLEARWATER, FLORIDA 33755 INTO THE CORPORATE LIMITS OF THE CITY, AND REDEFINING THE BOUNDARY LINES OF THE CITY TO INCLUDE SAID ADDITION; PROVIDING AN EFFECTIVE DATE.

WHEREAS, the owners of the real property described herein and depicted on the map attached hereto as Exhibit A have petitioned the City of Clearwater to annex the property into the City pursuant to Section 171.044, Florida Statutes, and the City has complied with all applicable requirements of Florida law in connection with this ordinance; now, therefore,

BE IT ORDAINED BY THE CITY COUNCIL OF THE CITY OF CLEARWATER, FLORIDA:

<u>Section 1</u>. The following-described property is hereby annexed into the City of Clearwater and the boundary lines of the City are redefined accordingly:

Lot 8, FLORADEL SUBDIVISION, according to the map or plat thereof as recorded in Plat Book 15, Page 7, Public Records of Pinellas County, Florida.

(ANX2020-10010)

The map attached as Exhibit A is hereby incorporated by reference.

Section 2. The provisions of this ordinance are found and determined to be consistent with the City of Clearwater Comprehensive Plan. The City Council hereby accepts the dedication of all easements, parks, rights-of-way and other dedications to the public, which have herebofore been made by plat, deed or user within the annexed property. The City Engineer, the City Clerk and the Community Development Coordinator are directed to include and show the property described herein upon the official maps and records of the City.

<u>Section 3</u>. This ordinance shall take effect immediately upon adoption. The City Clerk shall file certified copies of this ordinance, including the map attached hereto, with the Clerk of the Circuit Court and with the County Administrator of Pinellas County, Florida, within 7 days after adoption, and shall file a certified copy with the Florida Department of State within 30 days after adoption.

PASSED ON FIRST READING

DEC 17 2020

PASSED ON SECOND AND FINAL READING AND ADOPTED

JAN 2 1 2021

V. Holbard

Frank V. Hibbard Mayor


Approved as to form:

Michael P. Fuino Assistant City Attorney

Attest:

all Dø **Rosemarie Call**

City Clerk



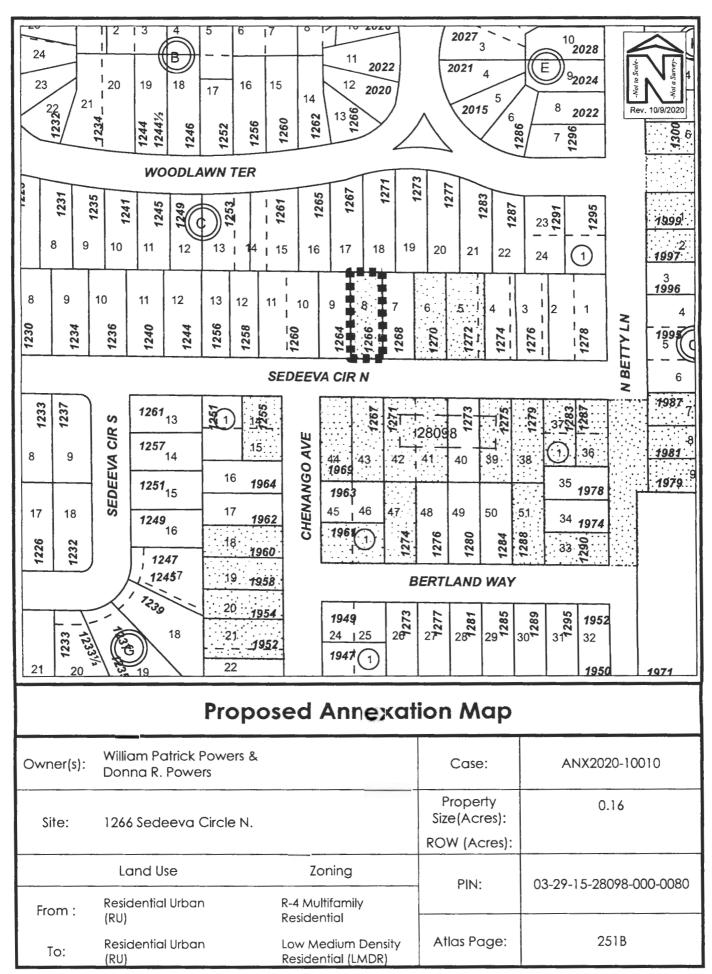


Exhibit A

ORDINANCE NO. 9422-21

AN ORDINANCE OF THE CITY OF CLEARWATER, FLORIDA, ANNEXING A PORTION OF REAL PROPERTY LOCATED ON THE NORTH SIDE OF GULF TO BAY BOULEVARD APPROXIMATELY 280 FEET WEST OF BAYVIEW AVENUE, WHOSE POST OFFICE ADDRESS IS 2970 GULF TO BAY BOULEVARD, CLEARWATER, FLORIDA 33759 INTO THE CORPORATE LIMITS OF THE CITY, AND REDEFINING THE BOUNDARY LINES OF THE CITY TO INCLUDE SAID ADDITION; PROVIDING AN EFFECTIVE DATE.

WHEREAS, the owner of the real property described herein and depicted on the map attached hereto as Exhibit B has petitioned the City of Clearwater to annex the property into the City pursuant to Section 171.044, Florida Statutes, and the City has complied with all applicable requirements of Florida law in connection with this ordinance; now, therefore,

BE IT ORDAINED BY THE CITY COUNCIL OF THE CITY OF CLEARWATER, FLORIDA:

<u>Section 1</u>. The following-described property is hereby annexed into the City of Clearwater and the boundary lines of the City are redefined accordingly:

See attached Exhibit A for legal description;

(ANX2020-10012)

The map attached as Exhibit B is hereby incorporated by reference.

Section 2. The provisions of this ordinance are found and determined to be consistent with the City of Clearwater Comprehensive Plan. The City Council hereby accepts the dedication of all easements, parks, rights-of-way and other dedications to the public, which have heretofore been made by plat, deed or user within the annexed property. The City Engineer, the City Clerk and the Community Development Coordinator are directed to include and show the property described herein upon the official maps and records of the City.

Section 3. This ordinance shall take effect immediately upon adoption. The City Clerk shall file certified copies of this ordinance, including the map attached hereto, with the Clerk of the Circuit Court and with the County Administrator of Pinellas County, Florida, within 7 days after adoption, and shall file a certified copy with the Florida Department of State within 30 days after adoption.

KEN BURKE, CLEKK OF COUNTY, FL AND COMPTROLLER PINELLAS COUNTY, FL INST# 2021028062 01/28/2021 10:47 AM OFF REC BK: 21362 PG: 873-876 DocType:GOV RECORDING: \$35.50 PASSED ON FIRST READING

DEC 1 7 2020

PASSED ON SECOND AND FINAL READING AND ADOPTED JAN 2 1 2021

V. Idbad

Frank V. Hibbard Mayor

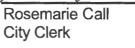
Approved as to form:

Attest:

M

Michael P. Fuino Assistant City Attorney

Lesemarie Call





Ordinance No. 9422-21

Exhibit A

ANX2020-10012; 17-29-16-00000-140-0600; A portion of 2970 Gulf to Bay Boulevard

Legal Description:

NORTH 20' OF THE FOLLOWING DESCRIBED PROPERTY

COMMENCE AT THE SOUTHEAST CORNER OF THE SOUTHEAST 1/4 OF THE NORTHEAST 1/4 OF SAID SECTION 17 AND RUN NORTH 0 DEG. 37' 03" EAST, ALONG THE EASTERLY BOUNDARY LINE OF SAID SECTION 17, A DISTANCE OF 50.00 FEET TO A POINT INTERSECTING THE NORTHERLY RIGHT-OF-WAY LINE OF STATE ROAD NO. 60; THENCE RUN SOUTH 89 DEG. 46' 01" WEST, ALONG SAID RIGHT-OF-WAY LINE, A DISTANCE OF 213.00 FEET TO THE POINT OF BEGINNING.

THENCE CONTINUE ALONG THE PREVIOUS COURSE, A DISTANCE OF 150.00 TO A POINT; LEAVING SAID RIGHT-OF-WAY LINE, RUN NORTH 0 DEG. 37' 03" EAST, A DISTANCE OF 300.00 FEET TO A POINT; THENCE RUN NORTH 89 DEG. 46' 01" EAST, A DISTANCE OF 150.00 FEET TO A POINT; THENCE RUN SOUTH 0 DEG. 37' 03" WEST, A DISTANCE OF 300.00 FEET TO THE POINT OF BEGINNING, LESS THAT PORTION TAKEN FOR ROAD RIGHT-OF-WAY PURPOSES BY ORDER OF TAKING RECORDED IN O.R. BOOK 6750, PAGE 808, PUBLIC RECORDS OF PINELLAS COUNTY, FLORIDA.

