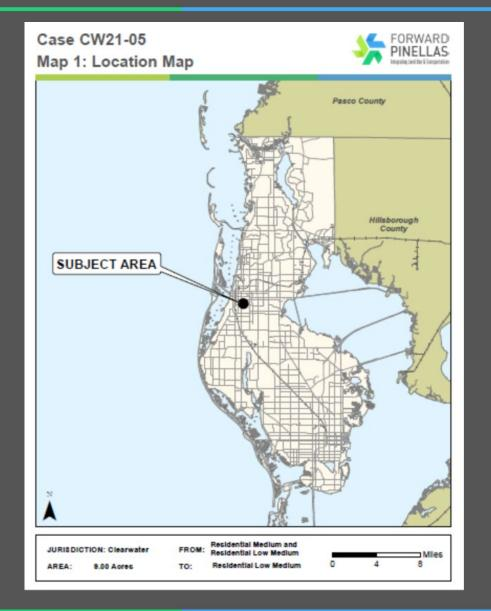


Countywide Planning Authority Countywide Plan Map Amendment

CW 21-05 City of Clearwater April 13, 2021



- The City of Clearwater seeks to amend a property from the Residential Medium and Residential Low Medium categories to the Residential Low Medium category.
- The purpose of the proposed amendment is to address a nonconformity with the existing mobile home park, and to allow for the redevelopment of an administrative office into a clubhouse.



Site Description

- Location: 1280 and 1298 Lakeview Road
- Area Size: 9.00 acres
- Existing Uses: Mobile home park
- **Surrounding Uses:** Retail, single-family residential





Subject property from north (Jeffords Street)






East of the subject property (from Jeffords Street)





West of the subject property (from Jeffords Street)





• **Category:** Residential Low Medium

Permitted Uses Not Subject to Acreage Threshold	Permitted Uses Subject to Three Acre Maximum	Permitted Uses Subject to Five Acre Maximum
 Residential; Residential Equivalent Vacation Rental pursuant to the provisions of Section 509.242(1)(c), FS Accessory Dwelling Unit Public Educational Facility Recreation/Open Space Community Garden Agricultural-Light; Agricultural 	 Ancillary Nonresidential Office Personal Service/Office Support Retail Commercial Transportation/Utility 	 Institutional (except Public Educational Facilities which are not subject to this threshold, pursuant to the provisions of Section 6.5.4.2)

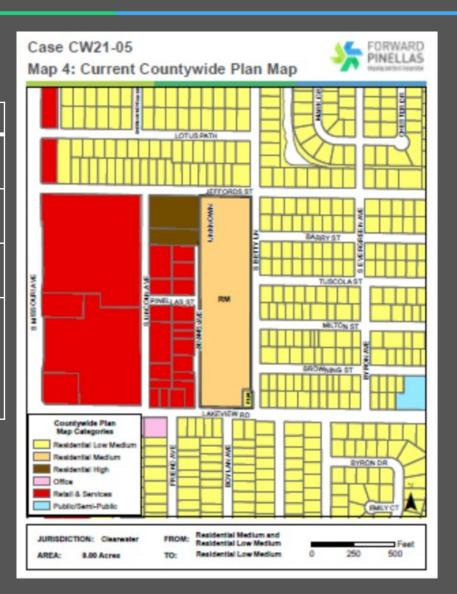




Current Countywide Plan Map Category

• **Category:** Residential Medium

Use	Density/Intensity Standard
Residential and Vacation Rental Use	Shall not exceed 15 units per acre (UPA)
Residential Equivalent Use	Shall not exceed an equivalent of 3.0 beds per permitted dwelling unit at 15 UPA
Nonresidential Use	Shall not exceed a floor area ratio (FAR) of .50, nor an impervious surface ratio (ISR) of .75
Mixed Use	Shall not exceed, in combination, the respective number of UPA and FAR permitted, when allocated in their respective proportion to the net land area of the property. In the alternative, the mixed-use bonus provisions of Section 4.2.3.6

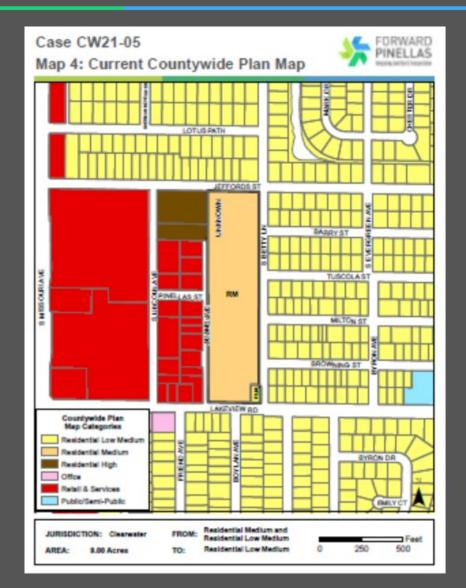




Current Countywide Plan Map Category

Category: Residential Low Medium

Permitted Uses Not Subject to Acreage Threshold	Permitted Uses Subject to One Acre Maximum	Permitted Uses Subject to Three Acre Maximum	Permitted Uses Subject to Five Acre Maximum
 Residential; Residential Equivalent Vacation Rental pursuant to the provisions of Section 509.242(1)(c), FS Accessory Dwelling Unit Public Educational Facility Recreation/Open Space Community Garden Agricultural-Light; Agricultural 	 Office Personal Service/Office Support Retail Commercial 	 Ancillary Nonresidential Transportation/Utility 	 Institutional (except Public Educational Facilities which are not subject to this threshold, pursuant to the provisions of Section 6.5.4.2)

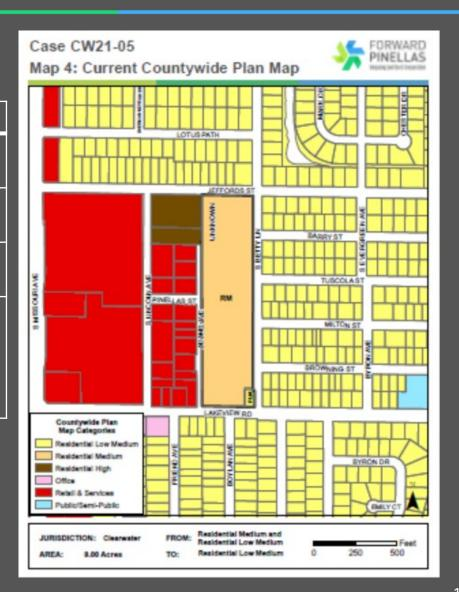




Current Countywide Plan Map Category

Category:	Residential	Low Medium
-----------	-------------	------------

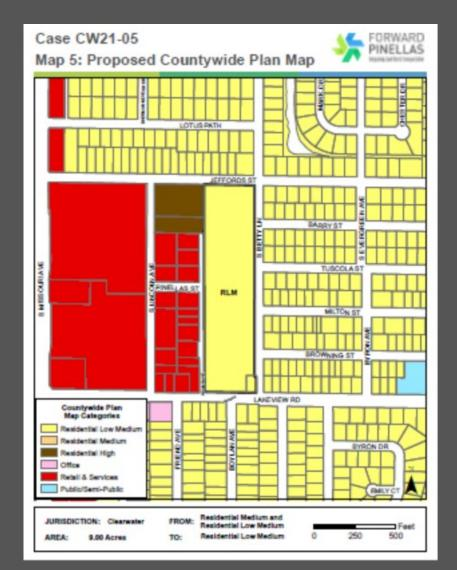
Use	Density/Intensity Standard
Residential and Vacation Rental Use	Shall not exceed 10 units per acre (UPA)
Residential Equivalent Use	Shall not exceed an equivalent of 3.0 beds per permitted dwelling unit at 10 UPA
Nonresidential Use	Shall not exceed a floor area ratio (FAR) of .50, nor an impervious surface ratio (ISR) of .75
Mixed Use	Shall not exceed, in combination, the respective number of UPA and FAR permitted, when allocated in their respective proportion to the net land area of the property. In the alternative, the mixed-use bonus provisions of Section 4.2.3.6





• **Category:** Residential Low Medium

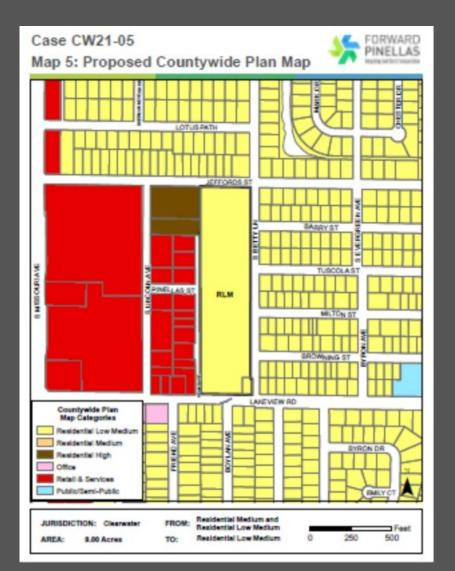
Permitted Uses Not Subject to Acreage Threshold	Permitted Uses Subject to One Acre Maximum	Permitted Uses Subject to Three Acre Maximum	Permitted Uses Subject to Five Acre Maximum
 Residential; Residential Equivalent Vacation Rental pursuant to the provisions of Section 509.242(1)(c), FS Accessory Dwelling Unit Public Educational Facility Recreation/Open Space Community Garden Agricultural-Light; Agricultural 	 Office Personal Service/Office Support Retail Commercial 	 Ancillary Nonresidential Transportation/Utility 	 Institutional (except Public Educational Facilities which are not subject to this threshold, pursuant to the provisions of Section 6.5.4.2)





• **Category:** Residential Low Medium

Use	Density/Intensity Standard
Residential and Vacation Rental Use	Shall not exceed 10 units per acre (UPA)
Residential Equivalent Use	Shall not exceed an equivalent of 3.0 beds per permitted dwelling unit at 10 UPA
Nonresidential Use	Shall not exceed a floor area ratio (FAR) of .50, nor an impervious surface ratio (ISR) of .75
Mixed Use	Shall not exceed, in combination, the respective number of UPA and FAR permitted, when allocated in their respective proportion to the net land area of the property. In the alternative, the mixed-use bonus provisions of Section 4.2.3.6





Conclusion:

- The proposed amendment is appropriate for the intended purpose, and is consistent with the locational characteristics for the Residential Low Medium category.
- On balance, it can be concluded that the proposed amendment is consistent with the Relevant Countywide Considerations contained in Section 6.5.3.1 of the Countywide Rules.



Relevant Countywide Considerations

- 1. <u>Consistency with the Countywide Rules</u>: Consistent with purpose and locational characteristics.
- 2. <u>Adopted Roadway Level of Service (LOS) Standard</u>: The amendment area is located near a roadway segment where the existing Level of Service is operating at a LOS "D" or better; therefore, those policies are not applicable.
- 3. <u>Location on a Scenic/Noncommercial Corridor (SNCC)</u>: The amendment area is not located within a SNCC; therefore, those policies are not applicable.
- 4. <u>Coastal High Hazard Areas (CHHA)</u>: The amendment area is not located on a CHHA; therefore, those policies are not applicable.
- 5. <u>Activity Center and Multimodal Corridor Plan Categories</u>: Does not involve AC or MMC.
- 6. <u>Adjacent to or Impacting an Adjoining Jurisdiction or Public Educational Facility</u>: The proposed amendment is not adjacent to a public education facility; the proposed amendment is adjacent to Unincorporated Pinellas county, who were contacted and found no issues with the amendment.
- 7. <u>Reservation of Industrial Land:</u> The proposed amendment does not involve the reduction of Industrial land.



Public Comments

• There were no public comments for Case CW 21-05.

