Case CW21-07 Map 1: Location Map

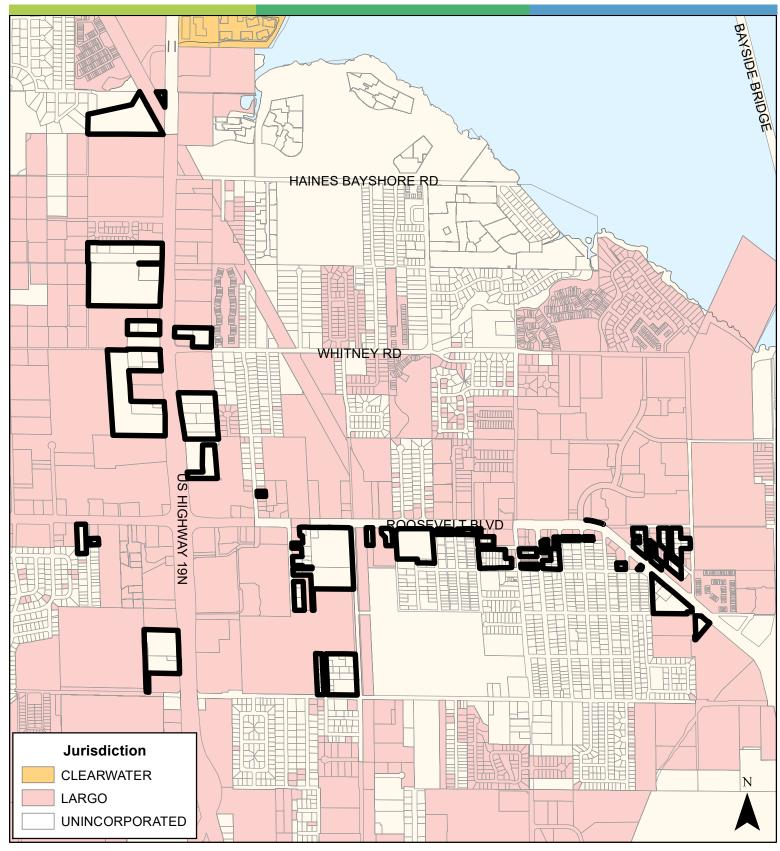






Case CW21-07 Map 2: Jurisdictional Map







Case CW21-07 Map 3: Aerial Map

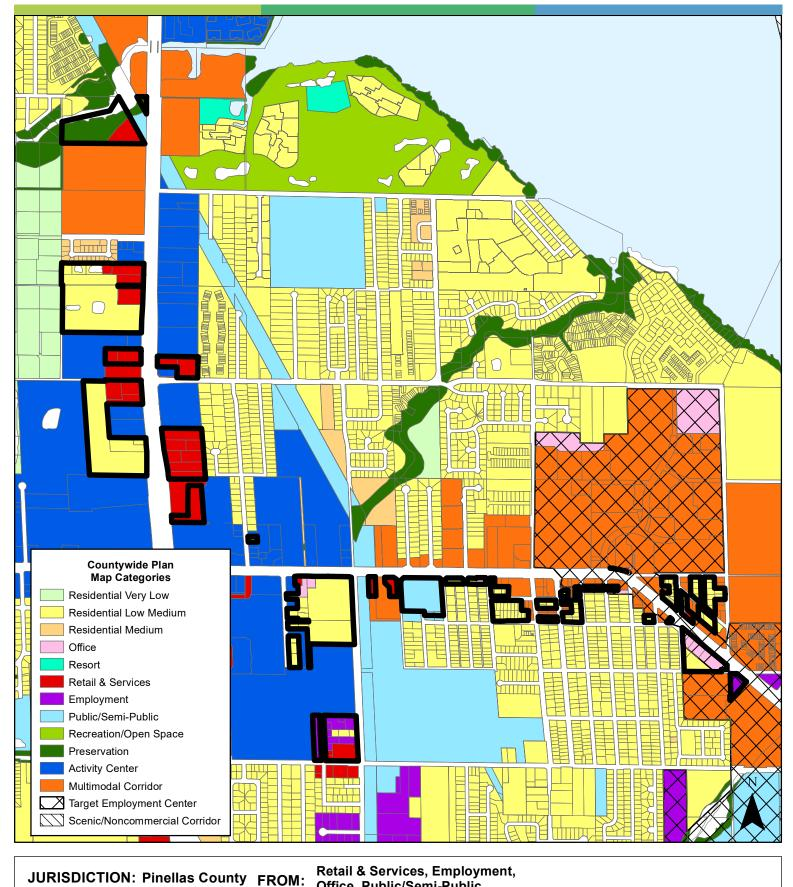




JURISDICTION: Pinellas CountyFROM:Retail & Services, Employment,
Office, Public/Semi-Public,
Residential Low Medium, PreservationFeetAREA: 140.46 AcresTO:Multimodal Corridor and Activity Center01,1002,200

Case CW21-07 Map 4: Current Countywide Plan Map





TO:

Office, Public/Semi-Public, **Residential Low Medium, Preservation Multimodal Corridor and Activity Center**

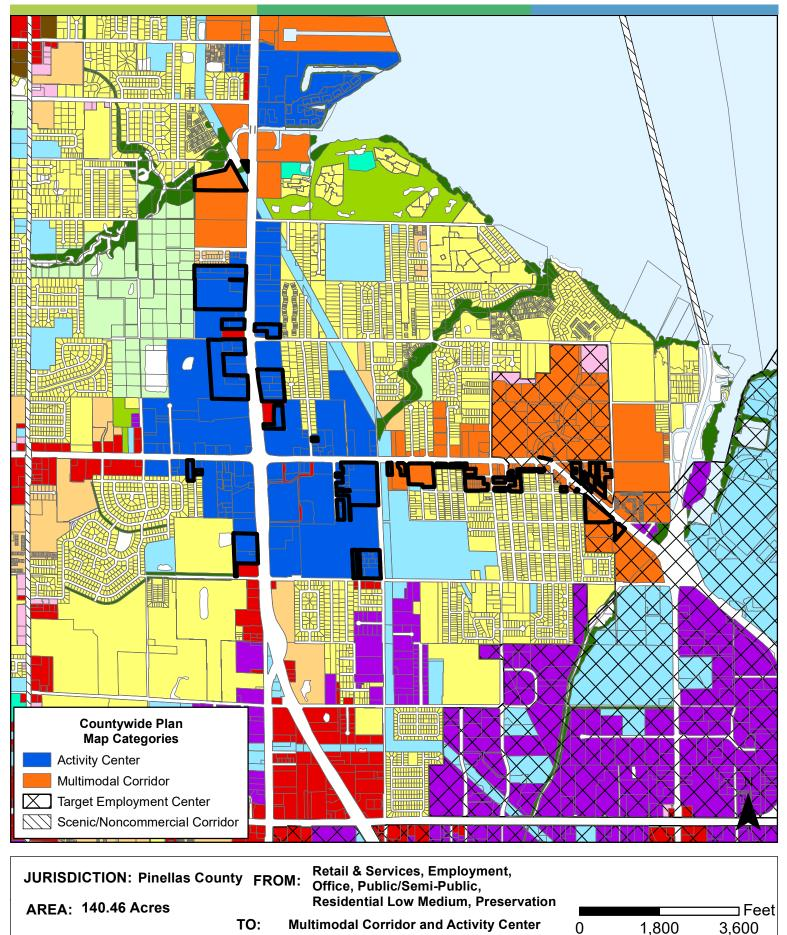


2,200

⊐Feet

Case CW21-07 Map 5: Proposed Countywide Plan Map





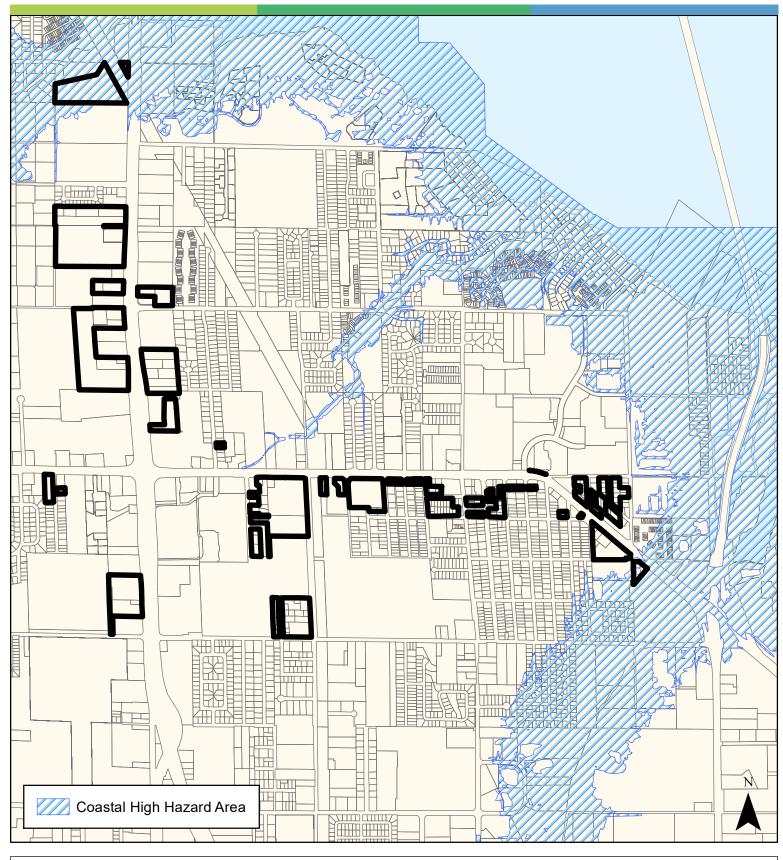
TO: **Multimodal Corridor and Activity Center**

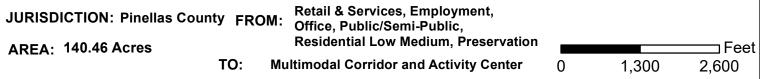
0

1,800

Case CW21-07 Map 6: Coastal High Hazard Area





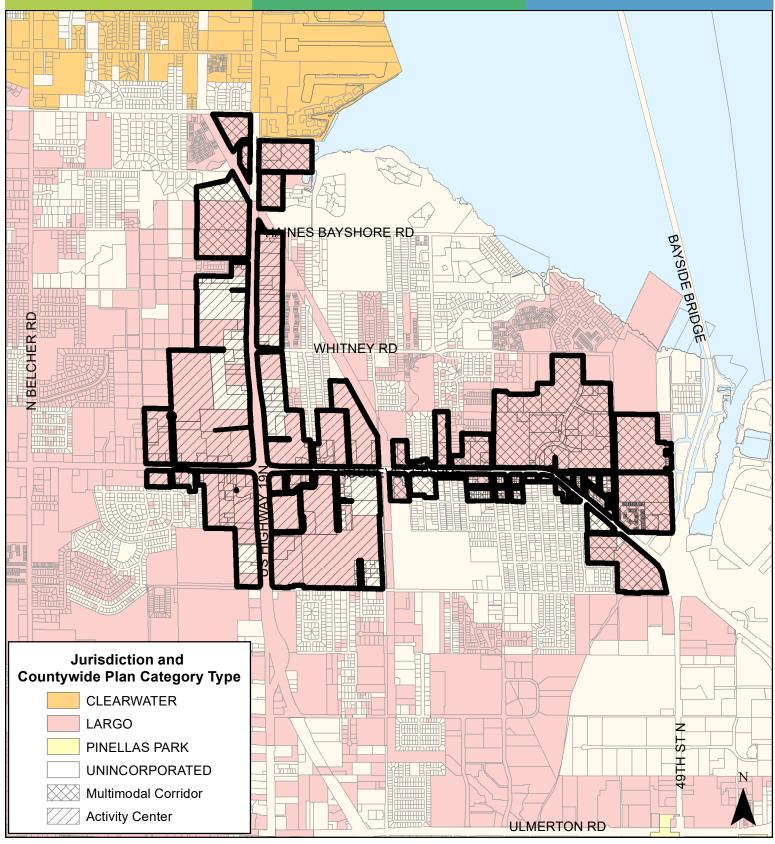


Case CW21-07 Map 7: Largo Tri-City Special Area Plan Amendment Area



∃Feet

3,600



Largo and FROM JURISDICTION: Pinellas County		FROM:	Retail & Services, Employment, Office, Public/Semi-Public, Residential Medium, Residential Low Medium, Recreation/Open Space and Preservation		
AREA:	881 Acres	TO:	Multimodal Corridor and Activity Center	0	1,800