Board of County Commissioners

Case #ZLU-20-12 February 23, 2021





Our Vision:

To Be the Standard for Public Service in America.

Request



Subject Property

Approximately 2.18 acres at 1736 Winchester Road in unincorporated Largo Vacant except for a barn and sheds

Future Land Use Amendment

From: Residential Suburban (RS) – 2.5 units per acre

To: Residential Low (RL) – 5 units per acre

Zoning Atlas Amendment

From: R-R (Rural Residential) – 16,000 sf minimum lots

To: R-3 (Single Family Residential) – 6,000 sf minimum lots

Proposed Use

Single family subdivision – maximum 11 units based on acreage

Location





Surrounding property owners within 400 feet were notified by mail.

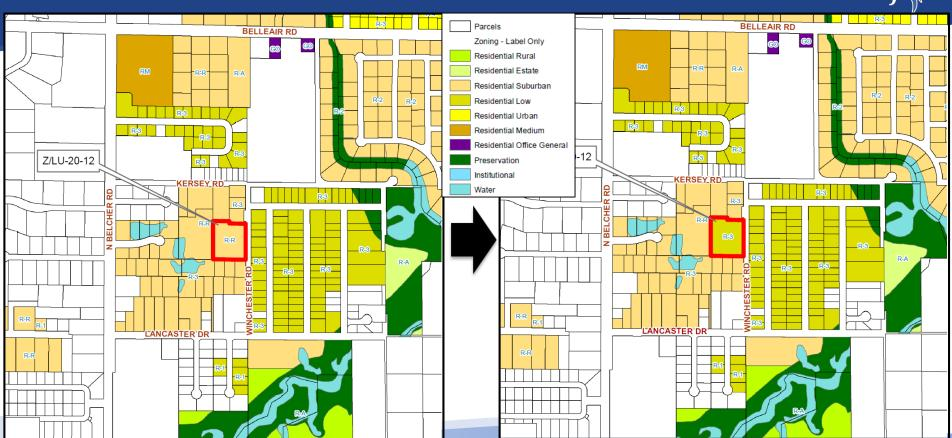




Future Land Use

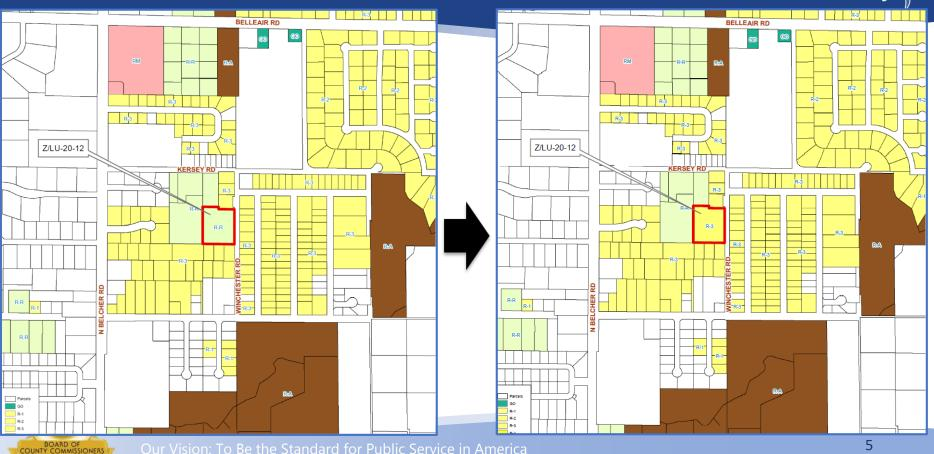
BOARD OF COUNTY COMMISSIONERS





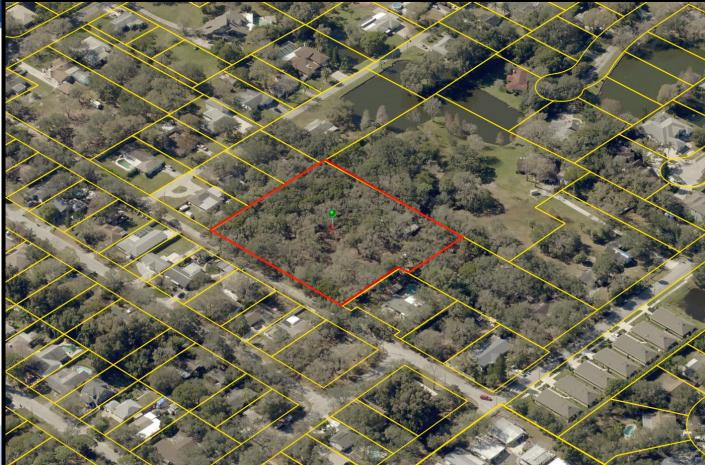
Zoning





Site Photos







Site Photos





Looking at subject property from Winchester Road

Our Vision: To Be the Standard for Public Service in America

Site Photos







Looking north and south down Winchester Road



Additional Information



Intended Use

Single-family detached subdivision

11 units maximum based on acreage

Final number of units subject to site plan review (drainage, etc.)

Potential Traffic Impacts

Approval could generate up to 58 additional daily trips Will not change the Level of Service on surrounding roadways

Belcher Road closest roadway regulated for level of service
Winchester Road will need improvements – developer responsible



Recommendation



Proposed Land Use and Zoning amendments

- Surrounding area is a mix of RS and RL land use categories
- R-3 zoning contiguous on three sides of the subject property
- Consistent with the Comprehensive Plan
- Consistent with the Countywide Plan Map would not require changes

Staff recommends Approval

Local Planning Agency – Recommended Approval (4-2 vote)

