

CITY OF CLEARWATER

OFFICIAL RECORDS & LEGISLATIVE SERVICES

600 CLEVELAND STREET, SUTTE 600, CLEARWATER, FLORIDA 33755 Telephone (727) 562-4090 Fax (727) 562-4086

November 19, 2020

Mr. Charles Thomas Pinellas County Tax Collector 315 Court Street Clearwater, FL 33756

Dear Mr. Thomas:

Pursuant to Florida Statutes, Section 171.091, we have enclosed for filing a copy of Ordinance No.'s 9399-20, 9402-20, and 9405-20 passed and adopted by the City Council of the City of Clearwater on November 5, 2020, annexing certain properties into the municipal boundaries of the City of Clearwater.

When known, the property address is indicated in the title of the first page of each ordinance. If you have any questions, please call me at (727) 562-4099.

Very truly yours,

Susan Chase

Documents & Records Specialist

Enclosure(s)

Cc: Secretary of State Detzner - (Certified Copies)

State of FL, Exec Office of the Governor - Alexandra La Torre State of FL, FL Legislative Office of Economic & Demographic

Research -Pam Schenker

Supervisor of Elections Office - Nicole Foglio

Pinellas County Property Appraiser - Mapping Department

County Administrator - Mark S. Woodard

Pinellas County Planning Dept. - Renea Vincent

ORDINANCE NO. 9399-20

AN ORDINANCE OF THE CITY OF CLEARWATER, FLORIDA, ANNEXING CERTAIN REAL PROPERTIES LOCATED ON THE NORTH SIDE OF CAROLYN LANE APPROXIMATELY 330 FEET WEST OF NORTH HIGHLAND AVENUE AND LOCATED ON THE WEST SIDE OF WEST DRIVE APPROXIMATELY 410 FEET NORTH OF GREENLEA DRIVE, WHOSE POST OFFICE ADDRESSES ARE 1468 CAROLYN LANE AND 1824 WEST DRIVE, ALL IN CLEARWATER, FLORIDA 33755, INTO THE CORPORATE LIMITS OF THE CITY, AND REDEFINING THE BOUNDARY LINES OF THE CITY TO INCLUDE SAID ADDITION; PROVIDING AN EFFECTIVE DATE.

WHEREAS, the owners of the real properties described herein and depicted on the map attached hereto as Exhibit B have petitioned the City of Clearwater to annex the properties into the City pursuant to Section 171.044, Florida Statutes, and the City has complied with all applicable requirements of Florida law in connection with this ordinance; now, therefore,

BE IT ORDAINED BY THE CITY COUNCIL OF THE CITY OF CLEARWATER, FLORIDA:

<u>Section 1</u>. The following-described properties are hereby annexed into the City of Clearwater and the boundary lines of the City are redefined accordingly:

See attached Exhibit A for Legal Descriptions;

(ANX2020-06007, ANX2020-07009)

The map attached as Exhibit B is hereby incorporated by reference.

Section 2. The provisions of this ordinance are found and determined to be consistent with the City of Clearwater Comprehensive Plan. The City Council hereby accepts the dedication of all easements, parks, rights-of-way and other dedications to the public, which have heretofore been made by plat, deed or user within the annexed property. The City Engineer, the City Clerk and the Community Development Coordinator are directed to include and show the property described herein upon the official maps and records of the City.

Section 3. This ordinance shall take effect immediately upon adoption. The City Clerk shall file certified copies of this ordinance, including the map attached hereto, with the Clerk of the Circuit Court and with the County Administrator of Pinellas County, Florida, within 7 days after adoption, and shall file a certified copy with the Florida Department of State within 30 days after adoption.

PASSED ON FIRST READING PASSED ON SECOND AND FINAL READING AND ADOPTED	OCT 1 4 2020 NOV 0 5 2020	0
	Frank Hibbard Mayor	Thand
Approved as to form:	Attest:	CARWATCO
Michael P. Fuino Assistant City Attorney	Rosemarie Call City Clerk	
		4BUSHED WILL

LEGAL DESCRIPTIONS

ANX2020-06007 & ANX2020-07009

 No. Parcel ID
 Lot No., Block No.
 Address

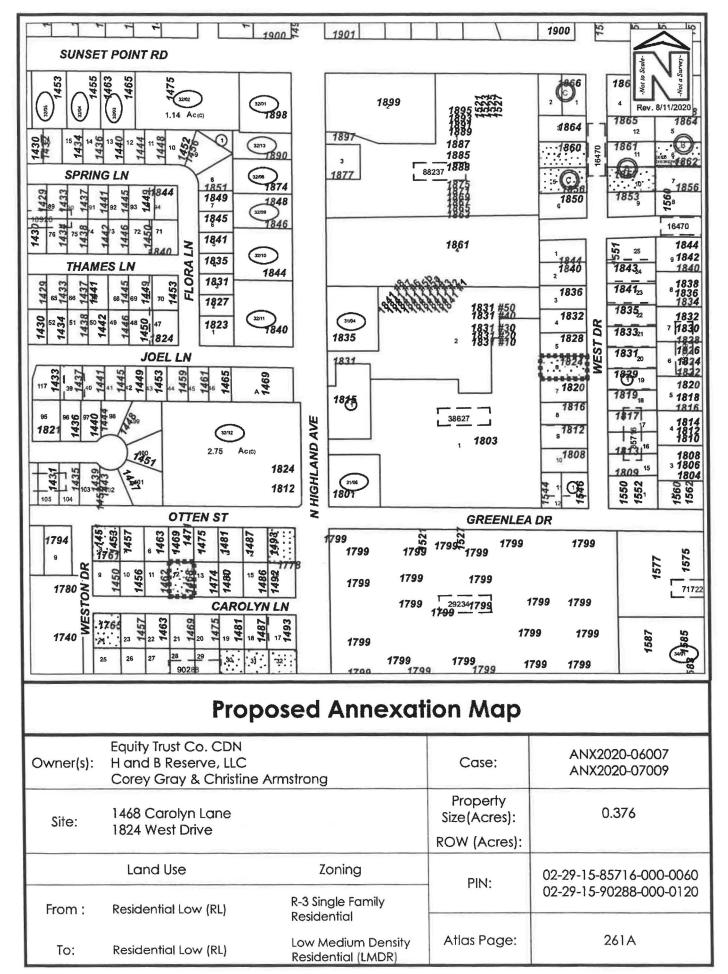
 1. 02-29-15-90288-000-0120
 Lot 12
 1468 Carolyn Lane

The above in TERRA ALTO ESTATES, as recorded in PLAT BOOK 45, PAGE 5, of the Public Records of Pinellas County, Florida.

 No. Parcel ID
 Lot No., Block No.
 Address

 2. 02-29-15-85716-000-0060
 Lot 6
 1824 West Drive

The above in SUBAN'S SUBDIVISION, as recorded in PLAT BOOK 40, PAGE 32, of the Public Records of Pinellas County, Florida.



ORDINANCE NO. 9402-20

AN ORDINANCE OF THE CITY OF CLEARWATER. ANNEXING CERTAIN REAL FLORIDA. PROPERTY LOCATED ON THE NORTH SIDE OF SAN BERNADINO STREET, APPROXIMATELY 600 FEET EAST MCMULLEN BOOTH ROAD, WHOSE POST OFFICE ADDRESS 3142 BERNADINO IS SAN STREET. CLEARWATER, FLORIDA 33759 INTO THE CORPORATE LIMITS OF THE CITY, AND REDEFINING THE BOUNDARY LINES OF THE CITY TO INCLUDE SAID ADDITION; PROVIDING AN EFFECTIVE DATE.

WHEREAS, the owners of the real property described herein and depicted on the map attached hereto as Exhibit A have petitioned the City of Clearwater to annex the property into the City pursuant to Section 171.044, Florida Statutes, and the City has complied with all applicable requirements of Florida law in connection with this ordinance; now, therefore,

BE IT ORDAINED BY THE CITY COUNCIL OF THE CITY OF CLEARWATER, FLORIDA:

<u>Section 1</u>. The following-described property is hereby annexed into the City of Clearwater and the boundary lines of the City are redefined accordingly:

Lot 40, of DEL ORO GARDENS SUBDIVISION, according to the plat thereof, as recorded in Plat Book 45, at Page 74, of the Public Records of Pinellas County, Florida.

(ANX2020-06008)

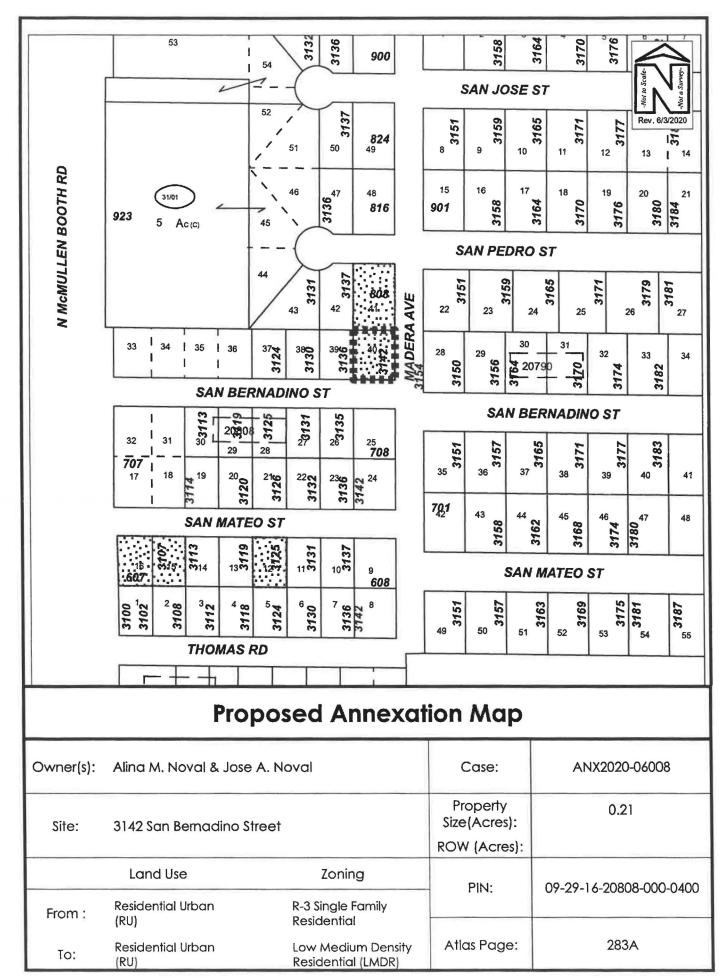
The map attached as Exhibit A is hereby incorporated by reference.

Section 2. The provisions of this ordinance are found and determined to be consistent with the City of Clearwater Comprehensive Plan. The City Council hereby accepts the dedication of all easements, parks, rights-of-way and other dedications to the public, which have heretofore been made by plat, deed or user within the annexed property. The City Engineer, the City Clerk and the Community Development Coordinator are directed to include and show the property described herein upon the official maps and records of the City.

Section 3. This ordinance shall take effect immediately upon adoption. The City Clerk shall file certified copies of this ordinance, including the map attached hereto, with the Clerk of the Circuit Court and with the County Administrator of Pinellas County, Florida, within 7 days after adoption, and shall file a certified copy with the Florida Department of State within 30 days after adoption.

PASSED ON FIRST READING	UCT 1 4 2020
PASSED ON SECOND AND FINAL READING AND ADOPTED	NOV 0 5 2020
	Frank V. Hibbard Mayor
Approved as to form:	Attest:
Michael P. Fuino Assistant City Attorney	Rosemarie Call City Clerk

OCT 1 4 2020



ORDINANCE NO. 9405-20

AN ORDINANCE OF THE CITY OF CLEARWATER. FLORIDA. ANNEXING CERTAIN REAL PROPERTY COMPRISED OF 300 FEET OF ELIZABETH AVENUE RIGHT-OF-WAY LOCATED APPROXIMATELY 970 FEET NORTH OF GULF TO BAY BOULEVARD, ABUTTING REAL PROPERTY WHOSE POST OFFICE ADDRESS IS 327 DAVID AVENUE, CLEARWATER, FLORIDA 33759 INTO OF CORPORATE LIMITS THE CITY. REDEFINING THE BOUNDARY LINES OF THE CITY TO INCLUDE SAID ADDITION; PROVIDING AN EFFECTIVE DATE.

WHEREAS, the real property described herein is comprised of 0.08 acres of rightof-way which is currently in Pinellas County's jurisdiction; and

WHEREAS, Pinellas County does not object to the City of Clearwater's request to annex the real property described herein and depicted on the map attached hereto as Exhibit B into the City pursuant to Section 171.044, Florida Statutes, and the City has complied with all applicable requirements of Florida law in connection with this ordinance; now, therefore,

BE IT ORDAINED BY THE CITY COUNCIL OF THE CITY OF CLEARWATER, FLORIDA:

<u>Section 1</u>. The following-described property is hereby annexed into the City of Clearwater and the boundary lines of the City are redefined accordingly:

See attached Exhibit A for Legal Description

(ANX2020-05005)

The map attached as Exhibit B is hereby incorporated by reference.

Section 2. The provisions of this ordinance are found and determined to be consistent with the City of Clearwater Comprehensive Plan. The City Council hereby accepts the dedication of all easements, parks, rights-of-way and other dedications to the public, which have heretofore been made by plat, deed or user within the annexed property. The City Engineer, the City Clerk and the Community Development Coordinator are directed to include and show the property described herein upon the official maps and records of the City.

Section 3. This ordinance shall take effect immediately upon adoption. The City Clerk shall file certified copies of this ordinance, including the map attached hereto, with the Clerk of the Circuit Court and with the County Administrator of Pinellas County, Florida, within 7 days after adoption, and shall file a certified copy with the Florida Department of State within 30 days after adoption.

PASSED ON FIRST READING

JUL 1 6 2020

PASSED ON SECOND AND FINAL READING AND ADOPTED

NOV 0 5 2020

Frank V. Hibbard

Mayor

Approved as to form:

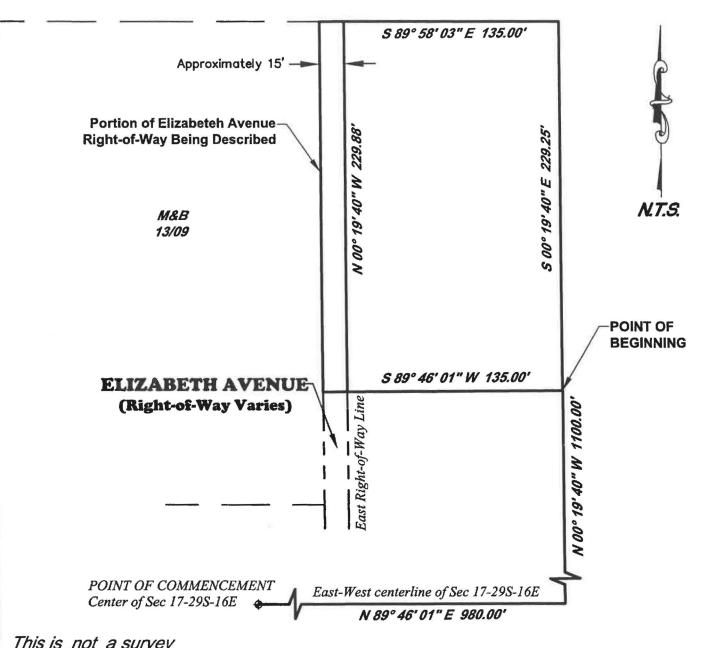
Attest:

Michael P. Fuino

Assistant City Attorney

Rosemarie Call

City Clerk



This is not a survey

- Legal Description

All Elizabeth Avenue Right-of-Way abutting the following described tract:

Commence at the center of Section 17, Township 29 South, Range 16 East, Pinellas County, Florida; thence North 89°46'01" East, along the East-West centerline of said Section 17, 980.00 feet; thence North 00°19'40" West, 1100.00 feet to the Point of Beginning; thence South 89°46'01" West, 135.00 feet to the East Right-of-Way line of Elizabeth Avenue; thence North 00°19'40" West, along said East Right-of-Way line, 229.88 feet; thence South 89°58'03" East, 135.00 feet; thence South 00°19'40" East, 229.25 feet to the Point of Beginning.

	CITY OF CLEARWATER ENGINEERING DEPARTMENT Exhibit A		Lgl_2020-05	1 OF	1 - 16 E
DRAWN BY Jim Benwell	CHECKED BY Tom Mahony	A Portion of Elizabeth Avenue Right-of-Way	SEC-TWNSP-RNG 1 DATE DRAWN	04/15/2	

