EXHIBIT C

Transfer of Easements from COUNTY to CITY

ASSIGNMENT OF EASEMENTS - 7 SHEETS

- C1 3 SHEETS
- **C2 1 SHEET**
- C3 6 SHEETS
- C4 1 SHEET
- **C5 1 SHEET**
- **C6 1 SHEET**
- **C7 1 SHEET**
- **C8 1 SHEET**
- C9 2 SHEETS
- **C10 1 SHEET**
- **C11 1 SHEET**
- **C12 8 SHEETS**
- **C13 1 SHEET**
- C14 1 SHEET
- **C15 3 SHEETS**
- **C16 3 SHEETS**
- **C17 2 SHEETS**
- **C18 1 SHEET**
- **C19 3 SHEETS**
- **C20 2 SHEETS**
- C21 3 SHEETS
- **C22 2 SHEETS**
- **C23 4 SHEETS**
- **C24 8 SHEETS**
- **C25 1 SHEET**
- **C26 1 SHEET**
- **C27 1 SHEET**
- **C28 2 SHEETS**
- **C29 1 SHEET**
- **C30 1 SHEET**
- **C31 1 SHEET**
- **C32 1 SHEET**
- **C33 1 SHEET**
- **C34 2 SHEETS**
- **C35 3 SHEETS**

Prepared by and return to: Real Property Division Attn: Jeff Harris 509 East Ave. South Clearwater, FL 33756

EXHIBIT "C" TO INTERLOCAL AGREEMENT ASSIGNMENT OF EASEMENTS

This Assignment of Easements, made this ______ day of ______, 2021, by and between PINELLAS COUNTY, Attention: Real Property Division, whose address is 509 East Avenue South, Clearwater, FL 33756, a political subdivision of the State of Florida, hereinafter referred to as "COUNTY" and the CITY OF PINELLAS PARK FLORIDA, a municipal corporation of the State of Florida, Attention: City Clerk, whose address is 5141 78th Avenue North, Pinellas Park, Florida 33781, hereinafter referred to as "CITY".

WITNESSETH:

WHEREAS, a perpetual grading and drainage easement was entered into on August 8th, 1983, by and between WILLIAM A. & GERALD L. GEHRAND and COUNTY that did grant and convey unto COUNTY, a perpetual grading and drainage easement, subsequently recorded in Official Records Book 5689, Page 1319-1321, the nature and description of said easement is further described in the attachment as Attachment "C-1"; and

WHEREAS, a perpetual drainage easement was entered into on March 29, 1973, by and between D.L. MUSGRAVE AND SIBYL C. MUSGRAVE and COUNTY that did grant and convey unto COUNTY, a perpetual drainage easement, subsequently recorded in Official Records Book 4011, Page 156, the nature and description of said easement is further described in the attachment as Attachment "C-2"; and

WHEREAS, the COUNTY passed RESOLUTION 97-194 on July 22, 1997 that did vacate a portion of 82nd Avenue North and retained unto the COUNTY a drainage and utility easement, subsequently recorded in Official Records Book 9786, Pages 2242-2247, the nature and description of said Resolution and easement are further described in the attached as Attachment "C-3"; and

WHEREAS, a perpetual drainage easement was entered into on September 26, 1979, by and between THOMAS L. JONES, EARL F. SIEFERT, JR., and CHRISTOPHER R. BARTKUS and COUNTY that did grant and convey unto COUNTY, a perpetual drainage easement, subsequently recorded in Official Records Book 4994, Page 990, the nature and description of said easement is further described in the attached as Attachment "C-4"; and

WHEREAS, a perpetual drainage easement was entered into on September 26, 1979, by and between DONALD F. TEAL and MARGARET G. TEAL and COUNTY that did grant and convey unto COUNTY, a perpetual drainage easement, subsequently recorded in Official Records Book 4994, Page 991, the nature and description of said easement is further described in the attached as

WHEREAS, a perpetual drainage easement was entered into on August 2, 1968, by and between PETER DALENTA and COUNTY that did grant and convey unto COUNTY, a perpetual drainage easement, subsequently recorded in Official Records Book 2892, Page 454, the nature and description of said easement is further described in the attached as Attachment "C-6"; and

WHEREAS, a perpetual sidewalk easement was entered into on May 14, 1971, by and between A. M. WHITE and COUNTY that did grant and convey unto COUNTY, a perpetual sidewalk easement, subsequently recorded in Official Records Book 3546, Page 41, the nature and description of said easement is further described in the attached as Attachment "C-7"; and

WHEREAS, a perpetual drainage easement was entered into on August 24, 1980, by and between SPAHN HOMES, INC. and COUNTY that did grant and convey unto COUNTY, a perpetual drainage easement, subsequently recorded in Official Records Book 5131, Page 225, the nature and description of said easement is further described in the attached as Attachment "C-8"; and

WHEREAS, a perpetual drainage and utility easement was entered into on March 11, 1988, by and between DON J. AULETTA and GARY K. PORTER and COUNTY that did grant and convey unto COUNTY, a perpetual drainage and utility easement, subsequently recorded in Official Records Book 6700, Page 278-279, the nature and description of said easement is further described in the attached as Attachment "C-9"; and

WHEREAS, a perpetual drainage easement was entered into on March 30, 1977 by and between GIHLS PROPERTIES, INC. and COUNTY that did grant and convey unto COUNTY, a perpetual drainage easement, subsequently recorded in Official Records Book 4542, Page 532, the nature and description of said easement is further described in the attached as Attachment "C-10"; and

WHEREAS, a perpetual drainage easement was entered into on July 11, 1983, by and between WADSWORTH HOMES DEVELOPMENT CORPORATION and COUNTY that did grant and convey unto COUNTY, a perpetual drainage easement, subsequently recorded in Official Records Book 5647, Page 1334, the nature and description of said easement is further described in the attached as Attachment "C-11"; and

WHEREAS, the COUNTY passed RESOLUTION 07-179 on November 20, 2007 that did vacate a portion of 71st Avenue North and retained unto the COUNTY a drainage and utility easement, subsequently recorded in Official Records Book 16082, Pages 2262-2269, the nature and description of said Resolution and easement are further described in the attached as Attachment "C-12"; and

WHEREAS, a perpetual utility easement was entered into on February 27, 1981, by and between A&M SUPPLY, INC. and COUNTY that did grant and convey unto COUNTY, a perpetual utility easement, subsequently recorded in Official Records Book 5239, Page 1849, the nature and description of said easement is further described in the attached as Attachment "C-13"; and

WHEREAS, a perpetual sidewalk easement was entered into on March 4, 1987 by and between JOHN P. LAURANCE and COUNTY that did grant and convey unto COUNTY, a perpetual sidewalk easement, subsequently recorded in Official Records Book 6454, Page 1072, the nature and description of said easement is further described in the attached as Attachment "C-14"; and

WHEREAS, a perpetual drainage and utility easement was entered into on June 1, 1970, by and between UNITED TOOL SUPPLY COMPANY, INC., ABA INDUSTRIES, INC., JEG CORPORATION, and MODERN TOOL & DIE COMPANY and COUNTY that did grant and convey unto COUNTY, a perpetual drainage and utility easement, subsequently recorded in Official Records Book 3342, Pages 128-130, the nature and description of said easement is further described in the attached as Attachment "C-15"; and

WHEREAS, a perpetual drainage easement was entered into on July 10, 1980, by and between JAMES T. PAUL and COUNTY that did grant and convey unto COUNTY, a perpetual drainage easement, subsequently recorded in Official Records Book 5133, Pages 511-513, the nature and description of said easement is further described in the attached as Attachment C-16"; and

WHEREAS, a perpetual drainage easement was entered into on August 29, 1989, by and between VERNON R. HASTINGS and COUNTY that did grant and convey unto COUNTY, a perpetual drainage easement, subsequently recorded in Official Records Book 7078, Pages 1586-1587, the nature and description of said easement is further described in the attached as Attachment "C-17"; and

WHEREAS, an easement for public right-of-way was entered into on November 27, 1974, by and between the SCHOOL BOARD OF PINELLAS COUNTY and COUNTY that did grant and convey unto COUNTY, an easement for public right-of-way, subsequently recorded in Official Records Book 4310, Page 634, the nature and description of said easement is further described in the attached as Attachment "C-18"; and

WHEREAS, a perpetual sidewalk easement was entered into on October 3, 1984, by and between AUBREY D. CLAY and ALICE E. CLAY and COUNTY that did grant and convey unto COUNTY, a perpetual sidewalk easement, subsequently recorded in Official Records Book 5853, Pages 667-669, the nature and description of said easement is further described in the attached as Attachment "C-19"; and

WHEREAS, a perpetual easement for public right of way was entered into on February 24, 1993, by and between the SCHOOL BOARD OF PINELLAS COUNTY and COUNTY that did grant and convey unto COUNTY, subsequently recorded in Official Records Book 8232, Pages 433-434, the nature and description of said easement is further described in the attached as Attachment "C-20"; and

WHEREAS, a perpetual drainage easement was entered into on July 7, 2000, by and between ALLEN F. GATES, AS TRUSTEE OF THE ALLEN F. GATES TRUST, DATED AS OF OCTOBER 22, 1982 AND GRETCHEN H. GATES, TRUSTEE OF THE GRETCHEN H. GATES TRUST DATED OCTOBER 22, 1982, and COUNTY that did grant and convey unto

COUNTY, a perpetual drainage easement, subsequently recorded in Official Records Book 11158, Pages 1715-1717, the nature and description of said easement is further described in the attached as Attachment "C-21"; and

WHEREAS, a perpetual drainage easement was entered into on July 7, 2000, by and between ALLEN F. GATES, AS TRUSTEE UNDER AN UNRECORDED LAND TRUST DATED AS OF MARCH 8, 1996 and COUNTY that did grant and convey unto COUNTY, a perpetual drainage easement, subsequently recorded in Official Records Book 11158, Pages 1718-1719, the nature and description of said easement is further described in the Attachment "C-22"; and

WHEREAS, a perpetual drainage easement was entered into on July 7, 2000, by and between ALLEN F. GATES, AS TRUSTEE OF THE ALLEN G. GATES TRUST, DATED AS OF OCTOBER 22, 1982 and COUNTY that did grant and convey unto COUNTY, a perpetual drainage easement, subsequently recorded in Official Records Book 11158, Pages 1720-1723, the nature and description of said easement is further described in the attached as Attachment "C-23"; and

WHEREAS, the COUNTY passed RESOLUTION 17-27 that did vacate a portion of 34th Street North and retained unto the COUNTY a drainage and utility easement, subsequently recorded in Official Records Book 19632, Pages 823-830 are further described in the attached as Attachment "C-24"; and

WHEREAS, a perpetual drainage easement was entered into on December 21, 1978, by and between RICHARD E. FEDASH and COUNTY that did grant and convey unto COUNTY, a perpetual drainage easement, subsequently recorded in Official Records Book 4792, Pages 264, the nature and description of said easement is further described in the attached as Attachment "C-25"; and

WHEREAS, a perpetual drainage easement was entered into on March 21, 1979, by and between RICHARD FEDASH, and COUNTY that did grant and convey unto COUNTY, a perpetual drainage easement, subsequently recorded in Official Records Book 4829, Page 1018, the nature and description of said easement is further described in the attached as Attachment C-26"; and

WHEREAS, a perpetual drainage easement was entered into on May 30, 1979, by and between GATEWAY PROPERTIES, a Florida General Partnership, and COUNTY that did grant and convey unto COUNTY, a perpetual drainage easement, subsequently recorded in Official Records Book 4870, Page 1936, the nature and description of said easement is further described in the attached as Attachment "C-27"; and

WHEREAS, a perpetual drainage easement was entered into on May 1, 1978, by and between DONALD R. LE GAULT & MARIETTE LE GAULT, and COUNTY that did grant and convey unto COUNTY, a perpetual drainage easement, subsequently recorded in Official Records Book 4708, Pages 608-609, the nature and description of said easement is further described in the attached as Attachment "C-28"; and

WHEREAS, a perpetual drainage easement was entered into on May 31, 1979, by and between JOE K. SILVERNAIL & WILLIAM A. GEHRAND, and COUNTY that did grant and

convey unto COUNTY, a perpetual drainage easement, subsequently recorded in Official Records Book 4882, Page 1144, the nature and description of said easement is further described in the attached as Attachment "C-29"; and

WHEREAS, a perpetual drainage easement was entered into on July 18, 1979, by and between GATEWAY PROPERTIES, a Florida General Partnership, and COUNTY that did grant and convey unto COUNTY, a perpetual drainage easement, subsequently recorded in Official Records Book 4884, Page 1386, the nature and description of said easement is further described in the attached as Attachment "C-30"; and

WHEREAS, a perpetual drainage easement was entered into on July 13, 1979, by and between R. P. SCHERER CORPORATION, a Delaware Corporation, and COUNTY that did grant and convey unto COUNTY, a perpetual drainage easement, subsequently recorded in Official Records Book 4887, Page 267, the nature and description of said easement is further described in the attached as Attachment "C-31"; and

WHEREAS, a perpetual drainage easement was entered into on July 16, 1979, by and between SPERRY RAND CORPORATION, a Delaware Corporation, and COUNTY that did grant and convey unto COUNTY, a perpetual drainage easement, subsequently recorded in Official Records Book 4889, Page 57, the nature and description of said easement is further described in the attached as Attachment "C-32"; and

WHEREAS, a perpetual drainage easement was entered into on May 12, 1972, by and between KIETH D. WHITE and ELEANOR A. WHITE, and COUNTY that did grant and convey unto COUNTY, a perpetual drainage easement, subsequently recorded in Official Records Book 3810, Page 227, the nature and description of said easement is further described in the attached as Attachment "C-33"; and

WHEREAS, a perpetual drainage and utility easement was entered into on August 26, 1996, by and between HARDY HUNTLEY and JANET HUNTLEY, and COUNTY that did grant and convey unto COUNTY, a perpetual drainage and utility easement, subsequently recorded in Official Records Book 9448, Pages 119-120, the nature and description of said easement is further described in the attached as Attachment "C-34"; and

WHEREAS, an easement for public right-of-way was entered into on January 6, 1977, by and between the BOARD OF TRUSTEES OF THE INTERNAL IMPROVEMENT TRUST FUND of the State of Florida and COUNTY that did grant and convey unto COUNTY, an easement for public right-of-way, subsequently recorded in Official Records Book 4517, Pages 2189-2191, the nature and description of said easement is further described in the attached as Attachment "C-35"; and

WHEREAS, the COUNTY desires to assign all said easements and deeds to the CITY; and

WHEREAS, the CITY desires to accept all said easements from the COUNTY, including the rights and responsibility to operate and maintain the easements referenced herein to the CITY as of the effective date shown above; and WHEREAS, said assignment of easements will divest the COUNTY of any further rights or responsibility to operate and maintain the easements referenced herein as of the effective date shown above; and

WHEREAS, said assignment of the easements herein will not affect or release any public right-of-way for any portion of the easements.

NOW THEREFORE, the parties hereto agree as follows:

- 1. The COUNTY, for and in consideration of the sum of One Dollar (\$1.00) and other good and valuable consideration to them in hand paid, the sufficiency and receipt of which is hereby acknowledged, does hereby grant, assign and transfer to the CITY, its successors in title and assigns forever all easements or portions thereof described in and attached hereto as Attachments "1-34".
- 2. The purpose of the easements as established in the above-referenced documents shall remain as described in said respective documents.
- 3. The COUNTY does not guarantee the fitness or character of the aforesaid property for use by the CITY, and the CITY shall have the right to use and maintain such portion of said easements as may be necessary for the uses contemplated by the previously mentioned documents.
- 4. This Assignment of Easements shall run with the land and shall be binding to the benefit of the parties hereto, their successors in title and assigns.

[SIGNATURE PAGE TO FOLLOW]

IN WITNESS WHEREOF, CITY and COUNTY have hereunder set their respective hands and seals on the day and year referenced below.

SIGNED, SEALED AND DELIVERED IN THE PRESENCE OF:

WITNESSES:	PINELLAS COUNTY, FLORIDA by and through its Board of County Commissioners
Name:	Ву:
	Dave Eggers, Chairman
Name:	
APPROVED AS TO FORM: Chelsea Hardy	ATTEST: KEN BURKE Clerk of the Circuit Court
Assistant County Attorney	By:
	Deputy Clerk
COUNTER SIGNED: By: Mu May Shallbuy Sandra Bradbury, Mayor	CITY OF PINELLAS PARK, FLORIDA A municipal corporation of the State of Florida By: Doug Lewis, City Manager
APPROVED AS TO FORM:	ATTEST:
By: John Sheull	By: placene Maine
James Denhardt, City Attorney	Diane Corna, City Clerk

84018133

c. i. 5689 race 1319

JAN 27 4 33 PH 184

PERPETUAL GRADING AND DRAINAGE EASEMENT

THIS INDENTURE made this 8H day of August, A.D. 1983

BETWEEN WILLIAM A, GEHRAND & GERALD L. GEHRAND,	as Joint Tenants with rights of
of the first part, and PINELLAS COUNTY, a politic	of Florida , parties al subdivision of the State of
Florida, party of the second part, whose mailing a Clearwater, Florida 33516.	address is 315 Court Street,
WITNESSETH, that the said parties of to consideration of the sum of One Dollar and other	
to them in hand paid by the said party of the se is hereby acknowledged, do hereby grant and r	cond part, the receipt whereof
the second part, a perpetual easement over and ac	ross the following described
property, lying in the County of Pinellas, State	
See "EXHIBIT" on a separate page attach reference made a part hereof,	ed hereto and by this
The purpose of this easement is to permit grading provide a gradual transition conforming to the gradual within the limits designated, and to provide	ade of construction of the new
IN WITNESS WHEREOF, the said parties of their hands and seals the day and year first a	
Signed, sealed and delivered	
in the present of: (Two witnesses required by Florida law)	
Clames M. Winter	William Personers.
Mariou Houk	(William A. Gehrand) L.S.
	Skyld Schred L.S.
	(Gerald L. Gehrand) L.S.
(Signature of two witnesses required	
Бу Florida Law)	14 1457252 0 72
STATE OF FLORIDA COUNTY OF PINELLAS	TOTAL 9.45 CASH
I HEREBY CERTIFY that on this day person duly authorized to administer oaths and take acknowledge.	
William A. Gehrand & Geral	ld L. Gehrand
to me well known and known to me to be the person the foregoing instrument and who acknowledged be same freely and voluntarily for the purposes there	fore me that they executed the ein expressed.
WITNESS my hand and official seal this A.D. 1983.	8th day of august,
My Commission Expires:	
Notary Public, Florida, State at Large	
My Commission Expires September 24, 1984 Bonded thru Jedco Insurance Agency	Lurince J. Houk
Ol Cash II Ohg	Notary Public
40 Rec NC Documentary Tax Pd. \$	•
01 Cash 11 Ohg 40 Rec NC Documentary Tax Pd. \$	
iol	

HOLD FOR:
PINELLAS COUNTY RAY
SPECIAL ACCOUNT - RIP

PINELLAS COUNTY ENGINEERING DEPARTMENT LAND SURVEY DIVISION

C. P. 5689 FACE 1320

Parcel No.: 104.1

Grantors : William A. Gehrand and Gerald

L. Gehrand, as Joint

Tenants with Right of

Survivorship

34th Street No. Project

Prepared by: KPM Date: 7/20/83 Date: 7/20/83 Checked by 1 Sife Approved by: Dates

DESCRIPTION

An irregular shaped parcel, lying, situate and being within the Southwest 1/4 of Section 11, Township 30 South, Range 16 East, Pinellas County, Florida.

Commencing at the Northwest Corner of the Southwest 1/4 of said Section 11:

S 00°08'59" E, 378.16 ft.

along the West line of said Southwest 1/4 to a point of intersection with the westerly prolongation of the South Right-of-Way line of 125th Avenue North (an 80 ft, right-of-way);

S 89°58'33" E, 50.00 ft.

along said prolongation, to a point on the East Right-of-Way line of 34th Street North, as recorded in O.R. 4837, Page 1053, Public Records of Pinellas County and the Point of Beginning;

S 89°58'33" E, 25.00 ft.

along aforesaid South Right-of-Way line of 125th Street North, to a point 75 ft. east of aforementioned West

line of said Southwest 1/4;

S 44°56'14" W, 24.01 ft.

leaving said South Right-of-Way line, along a line, to a point 58 ft. east

of said West line;

S 00°08'59" E, 35.32 ft.

along a line being parallel with and 58 ft. east of said West line;

S 02º08'27" W, 200.16 ft.

along a line, to a point of intersection with the aforemenioned East Right-of-Way line of 34th Street North, the same being 50 ft. east of

said West line;

N 00°08'59" W, 252.35 ft.

along said East Right-of-Way line of 34th Street North, the same being 50 ft. east of and parallel with said West line, to the Point of Beginning.

Containing: 1363 sq. ft. or 0.031 acres M.O.L.

Subject to easements and restrictions of record.

This description prepared without benefit of Abstract of Title; legal ownership analysis or comprehensive field survey.

Basis of Bearings:

Bearings are on an assumed meridian based on the West line of the Southwest 1/4 of Section 11, Township 30 South, Range 16 East, Pinellas County, Plorida, being S 00°08'59" E.

Prepared under the direction of: Pinellas County Engineering Department

Richard Emmett FitzPatrick P.L.S

Pla. Reg. Land Surveyor No. 3928

July 20, 1983

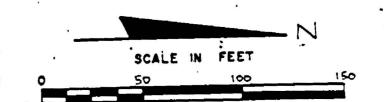
EXHIBIT



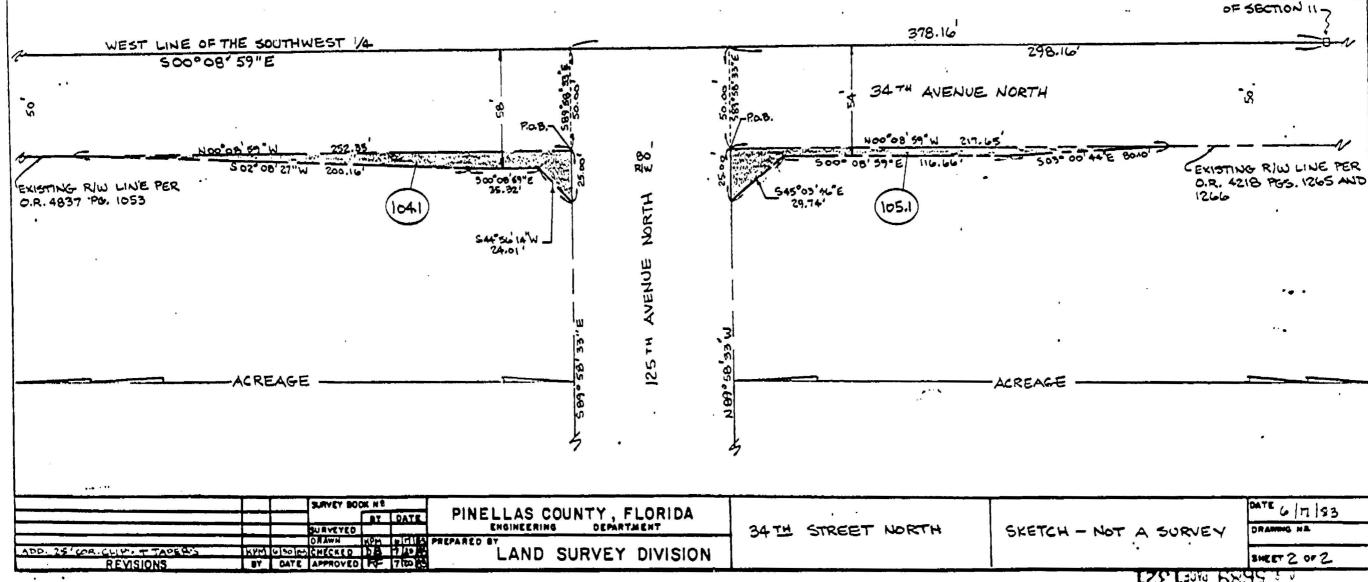
SECTION II, TOWNSHIP 30 SOUTH, RANGE 16 EAST

BASIS OF BEARINGS

BEARINGS INDICATED ARE ON AN ASSUMED MERIDIAN BASED ON THE WEST LINE OF THE SOUTHWEST 1/4
OF SECTION 11, TOWNSHIP 30 SOUTH, RANGE 16 EAST,
PINELLAS COUNTY, FLORIDA, BEING 500° 08' 59"E.




NORTHWEST CORNER OF THE SOUTHWEST 1/4



1SE 13049 P832 2 4

73042720



DRAINAGE EASEMENT

0. R. 4011 PAGE 156 , A.D. 1993.

THIS INDENTURE, made this 29 th day of BETWEEN D. L. MUSGRAVE and SIBYL C. MUSGRAVE, his wife, and State of Florida of the County of Pinellas , part ies of the first part, and

PINELLAS COUNTY, a political subdivision of the State of Florida, party of the second part,

WITNESSETH, that the said parties of the first part, for and in consideration of the sum of One Dollar and other good and valuable considerations to them in hand paid by the said party of the second part, the receipt whereof is hereby acknowledged, do hereby grant and release unto the said party of the second part, a perpetual drainage easement over and across the following described property, lying in the County of Pinellas, State of Florida, to-wit:

A forty (40) foot wide drainage easement lying within twenty (20) feet on each side of the following described centerline: From the intersection of the north line of Lot 14 in the SW% of Section 10, Township 30 South, Range 16 East of PINELLAS GROVES, INC., as recorded in Plat Book 1, Page 55, Public Records of Pinellas County, Florida, and the north-south centerline of said Section 10, run northerly along said centerline a distance of twenty (20) feet; thence run westerly parallel to and twenty (20) feet north of said north line of Lot 14, a distance of one hundred five (105) feet for a P.O.B.; thence continue westerly to a point of intersection with the east line of Lot 11, PINELLAS GROVES, in said SW2 of said Section 10, said point of intersection being six hundred forty (640) feet south of the northeast corner of said Lot 11, and being the point of terminus.

It is a condition of this easement that spoil from any excavation therein will be deposited on grantor's bordering lands.

IN WITNESS WHEREOF, the said parties of the first part have hereunto set their hand s and seal s the day and year first above written.

Signed, sealed and delivered compet

med Mullindone CLERK CIRCUIT COURT

APR 2 4 03 PH 173

FLURIUA

APR-2'73

L.S. L.S. DOCUMENTARY.

SURTY

00.55

STATE OF FLORIDA COUNTY OF PINELLAS

I HEREBY CERTIFY that on this day personally appeared before me, an officer duly authorized to administer oaths and take acknowledgements, '

D. L. MUSGRAVE and SIBYL C. MUSGRAVE, his wife,

to me well known and known to me to be the person s described in and who executed the foregoing instrument and they acknowledged before me that they executed the same freely and voluntarily for the purposes therein expressed.

WITNESS my hand and official seal this 25th day of , A.D. 1973 .

My Commission Expires: Notary Public, State of Florida at Large My Commission Expires OCT. 31, 1975

RETURN TO: PINELLAS COUNTY R/W SPECIAL ACCOUNT -

Prepared by Paul Bumiller 315 Haven Street Clearwater, Florida 33516

(0)

DI

0.

RESOLUTION NO. 97-194

PINELLAS COUNTY FLA. OFF.REC.BK 9786 PG 2242

RESOLUTION VACATING A PORTION OF A 60.0 FOOT RIGHT OF WAY KNOWN AS 82ND AVENUE N., ADJACENT TO AND SOUTH OF THE ROCKING "R" SUB, AS RECORDED IN PLAT BOOK 64, PAGE 9, AND ADJACENT TO AND NORTH OF FARM 23, PINELLAS FARMS, AS RECORDED IN HILLSBOROUGH PLAT BOOK 7, PAGES 4 & 5, RESERVING A DRAINAGE AND UTILITY EASEMENT OVER THE NORTH 30.0 FEET OF THE AREA TO BE VACATED, PORTIONS OF THIS RIGHT OF WAY WERE OBTAINED IN O.R. 4708, PAGE 610 AND O.R. 4642, PAGE 319, LOCATED IN THE NORTHWEST 1/4 OF SECTION 30, TOWNSHIP 30 SOUTH, RANGE 16 EAST.

WHEREAS, Hardy Huntley and Janet A. Huntley, petitioned this Board of County Commissioners to vacate the following described property:

lands described in legal description attached hereto

and by this reference made a part hereof; and

WHEREAS, the Petitioners have shown that the requested vacation will not cause injury to surrounding property or property owners, and said property sought to be vacated does not now serve, and is not needed for any public purpose; and

WHEREAS, Pinellas County is reserving a drainage and utility easement over the North 30.0 feet of the area to be vacated; and

WHEREAS, the Publisher's Affidavit, showing compliance with the notice requirement of Chapter 336.10 of the Florida Statutes, has been received by the Board.

HOLDOVER FOR BOARD RECORDS

ATTACHMENT "C-3"

PINELLAS COUNTY FLA. OFF.REC.BK 9786 PG 2243

NOW, THEREFORE, BE IT RESOLVED by the Board of County Commissioners of Pinellas County, Florida, in regular session duly assembled on this 22nd day of July, 1997, that the above described property be, and the same is hereby vacated insofar as this Board has the authority to do so.

BE IT FURTHER RESOLVED that this resolution, the proof of publication of the notice of public hearing, and the proof of publication of the notice of adoption hereof, be recorded in the deed records of Pinellas County, Florida.

Commissioner Seibert offered the foregoing resolution and moved its adoption which was seconded by Commissioner Parks and upon roll call, the vote was:

AYES: Stewart, Todd, Parks, Seibert and Harris.

NAYS: None.

ABSENT AND NOT VOTING: None.

HOLDOVER FOR BOARD RECORDS

Ė

PINELLAS COUNTY FLA. OFF.REC.BK 9786 PG 2244

I, KARLEGA F. Do BLAKEA, Clerk of the Object Court and Clerk Emplicio, Exard of County Continues inners, do heroey certify that the above and foreusing is a true and correct chap of the pregnal of County Commissioners (4.0) of the Board of County Commissioners (4.7) inplias County, Sprida.

Deputy Clark

PINELLAS COUNTY FLA. OFF.REC.BK 9786 PG 2245

Published Weekly Clearwater, Pinellas County, Florida

COUNTY OF HILLSBOROUGH

STATE OF FLORIDA

1

who on oath says tha	signed authority personally appeared <u>Christine Nguyen</u> t she is Associate Controller of Warfield's Tampa Bay Review, a weekly at Clearwater, in Pinellas County, Florida; that the attached copy of adver-
being a	NOTICE OF PUBLIC HEARING
in the matter of	PETITION OF HARDY H. HUNTLEY,
	REPRESENTED BY JOHN A. SKICEWICZ
in the	Court, was published in said newspaper in the
issues of	JULY 4, 1997
Clearwater, Pinellas (hat the said Warfield's Tampa Bay Review is a newspaper published at County, Florida, and that the said newspaper has heretofore been

continuously published and has been entered as second-class matter at the Post Office in Clearwater, in said Pinellas County, Florida, for a period of one year next preceding the first publication of the attached copy of advertisement, and affiant further says that she has neither paid nor promised any person, firm or corporation any discount, rebate, commission or refund for the purpose of securing this advertisement for publication in said newspaper.

Christine Nguyen

Sworn to and subscribed before me this

A.D., 1997, day of by Christine Nguyen, who is personally known to me.

Diana Campbell

Notary Public, State of Florida (SEAL)



Diana Campbell My Commission CC515237 Expires Dec. 04, 1999

NOTICE OF PUBLIC HEARING

Notice is hereby given that on the 22nd day of July, 1997, beginning at 9:30 A.M.: a public hearing will be held by the Board of County Commissioners in the County Commission Assembly Room, Fifth Floor, Finelias County Courthouse, 315 Court Street, Clear water, Florida to consider the petition of Hardy H. Huntley, represented by John A. Skiccewicz, to vacate and quitt claim the following:

A portion of a 6:0.0 fool Right of Way known as 82nd Avenue N., adjacent to and South of THE ROCKING "R" SUB, as recorded in Plat Book 64, Page 9, and adjacent to and North of Farm 23, PINELLAS FARMS, as recorded in Hillsborough Plat Book 7, Pages 4 & 5, reserving a drainage and utility casement over the North 30.0 feet of the area to be vacated, portions of this Right of Way were obtained in O.R. 4708, Page 610 and O.R. 4642, Page 319, located in the Northwest 1/4 of Section 30, Township 30 South, Range 16 East.

"Persons are advised that, if they decide to appeal any decision made at this meeting/hearing, they will need to ensure that a verbatim record of the proceedings is made, which record includes the testimony and evidence upon which the appeal is to be based."

"IF YOU ARE A PERSON WITH A DISABILITY WHO NEEDS ANY ACCOMMO-DATION IN ORDER TO PARTICIPATE IN THIS PROCEEDING, YOU ARE ENTI-TIED, AT NO COST TO YOU, TO THE PROVISION OF CERTAIN ASSISTANCE. WITHIN TWO (2) WORKING DAYS OF YOUR RECEIPT OF THIS (DESCRIBE NOTICE/ORDER), PLEASE CONTACT THE OFFICE OF HUMAN RIGHTS, 400 S. FT. HARRISON AVE., STE. 300, CLEARWATER, FLORIDA 34616. (813) 464-4062 (V/TDD)."

KARLEEN F. DeBLAKER, CLERK TO THE BOARD OF COUNTY COMMISSIONERS By Deloris R. Barnes, Deputy Clerk

July 4, 1997

4527044

PINELLAS COUNTY FLA. OFF.REC.BK 9786 PG 2246

WARFIELD'S TAMPA BAY

REVIEW

JLL	J V III	Y Y
LAW, HEAL E	STATE, UUSINESS & THE	INTERNET
Cleary	Published Weekly vater, Pinellas County, Flo	orida
COUNTY OF HILLSBOROUGH		
S.S. STATE OF FLORIDA		
Before the undersigned author who on oath says that she is Assoc newspaper published at Clearwater, tisement,	iate Controller of Warfie	ld's Tampa Bay Review, a weekly
being a	(PUBLIC NOT	PICE
in the matter of	TION TO VACATE	
HAI	DY H. AND JANET	1
in theissues of	Court, was p	ublished in said newspaper in the
publication of the attached copy of a paid nor promised any person, firm for the purpose of securing this adve	or corporation any disco	unt, rebate, commission or refund
Sworn to and subscribed before me t	his	
25TH day of JULY by Christine Nguyen, who is persona		PUBLIC NOTICE
Diana Campbell Diana Campbell Notary Public, S	State of Florida	You will please take notice that the Board of County Commissioners of Pinellas County at its regular meeting of July 22, 1997, in the County Commission Assembly Room, Pinellas County Courthouse, Clearwater, Florida, adopted a resolution vacaling the following legally described property as petitioned by Hardy H. and Janet A. Huntley, re the following:
Diana Campbell My Commission CC Expires December	515237	A portion of a 60.0 foot right of way known as 82nd Avenue N., adjacent to and South of THE ROCKING "R" SUB, as recorded in Plat Book 64, Page 9, and adjacent to and North of Farm 23, PINELLAS FARMS as recorded in Hillsborough Plat Book 7, Pages 4 and 5, reserving a drainage and utility easement over the North 30.0 feet of the area to be vacated, portions of this Right of Way were obtained in O.R. Book 4708, Page 610 and O.R. 4642, Page 319, located in the Northwest 1/4 of Section 30, Township 30 South, Range 16 East.
CORDS		KARLEEN F. De BLAKER, CLERK TO THE BOARD OF COUNTY COMMISSIONERS By Deloris R. Barnes, Deputy Clerk July 25, 1997 4530124

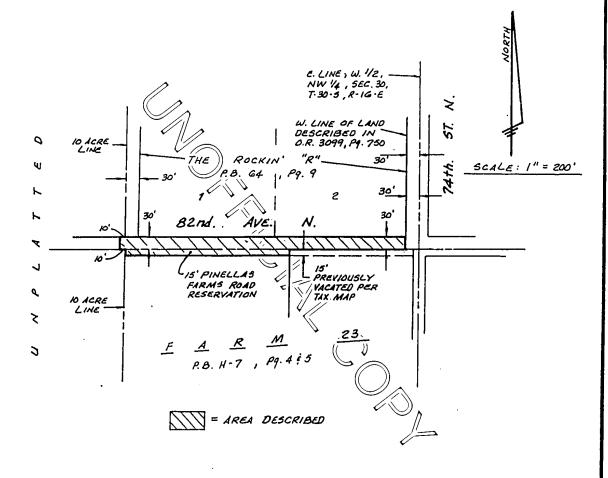
HOLDOVER FOR BOARD RECORDS

AREA BEING VACATED:

PINELLAS COUNTY FLA.
OFF.REC.BK 9786 PG 2247

ALL THAT PART OF 82ND AVENUE NORTH IN THE WEST 1/2 OF THE NW 1/4 OF SECTION 30, TOWNSHIP 30 SOUTH, RANGE 16 EAST, PINELLAS COUNTY, FLORIDA, LYING WEST OF THE WEST LINE EXTENDED SOUTH OF THOSE LANDS DEEDED TO PINELLAS COUNTY, FOR PUBLIC ROAD BY DEED RECORDED IN O.R. BOOK 3099, PAGE 750 OF THE PUBLIC RECORDS OF PINELLAS COUNTY, FLORIDA.

THE NORTH 30.0 FEET THEREOF TO BE RESERVED FOR DRAINAGE AND/OR PUBLIC UTILITIES EASEMENT.



HOLDOVER FOR OARD RECORD

Enst? Stern

NOT A SURVEY
SKETCH PREPARED TO ACCOMPANY
ABOVE LEGAL DESCRIPTION

EVERETT L. STEVENS

FLORIDA REGISTERED LAND SURVEYOR #4079



HARRY W. MARILOW INC.

3941-68TH. AVE.N. PINELLAS PARK, FL.34665 (813) 525-6945 DRAWN BY: J.D. CHECKED BY: TS

DATE: /2/3//96 SCALE: /" = 200'

FIELD BOOK: N/A

PAGE:

FILE NO.: M - 5892

80040417

O.R. 4994 PAGE 990

DRAINAGE EASEMENT

THIS INDENTURE, made this 26 day of September ,A.D. 1979,

BETWEEN Thomas L. Jones, Earl F. Seifert, Jr. & Christopher R. Bartkus

of the County of Pinellas and State of Florida , parties of the first part, and PINELLAS COUNTY, a political subdivision of the State of Florida, party of the second part,

WITHESSETH, that the said part of the first part, for and in consideration of the sum of One Dollar and other good and valuable considerations to in hand paid by the said party of the second part, the receipt whereof is hereby acknowledged, do hereby grant and release unto the said party of the second part, a perpetual drainage easement over, under and across the following described property, lying in the County of Pinellas, State of Florida, to wit:

That part of Lot 11 situated in the Southwest 1/4 of Section 10, Township 30 south, range 16 east, Pinellas County, Florida, being further described as follows:

Beginning at the southwest corner of Section 10, Township 30 South, range 16 east, Pinellas County, Florida and run thence s89°51'48"E 1004.88 feet to the centerline of 44th Street North; thence N00°05'34"E 667.83 feet; thence s89°49'24"E 40.00 feet to the east right of way of 44th Street North. For a point of beginning; thence N0°05'34"E 164.14 feet along the east right of way of 44th Street North; thence s89°49'24"E 15.00 feet; thence S0°05'34"W 139.14 feet; thence s89°49'24"E 279.52 feet to the east line of said Lot 11, thence S0°03'20"W 25.00 feet along said east line; thence N89°49'24"W 294.52 feet to the point of beginning. For construction, operation and maintenance of a drainage facility/

IN WITNESS WHEREOF, the said part of the first part ha hereunto set hand and seal the day and year first above written to the day and year first part ha hereunto the day and year first above written to the day and year first above which will be day and year first above w

.40 DS .40 CA

Signed, sealed and delivered in the presence of:

in the presence of:

Han & Bartens Si Sherry A. Serfert

(ilthur Beh) 1 m 1 h (signature of two witnesses

required by Florida Law)

STATE OF FLORIDA COUNTY OF PINELLAS Thomas of fores 1.5.

PINELLAS CO. FICKION L.S.

Ma 12 11 55 AH :80

CLEAR GIRCUIT COURT

I HEREBY CERTIFY that on this day personally appeared before me, an officer duly authorized to administer oaths and take acknowledgments,

Thomas L. Jones, Christopher R. Bartkus and Earl F. Seifert, Jr. to me well known and known to me to be the persons described in and who executed the foregoing instrument and they acknowledged before me that they executed the same freely and voluntarily for the purposes therein expressed.

A.D. 1979.

Wy Counission Expires: Holdy Pasts, Sister of Holds at large My Counision Expres March 28, 1981

HOLD FOR:
PINELLAS COUNTY R/W
SPECIAL ACCOUNT --

General Public Gel

THE CONTRACTOR OF THE CONTRACT

Paul Duraller 015 Klaven Street

O.R. 4994 PAGE 991

80040418

DRAINAGE EASEMENT

THIS INDENTURE, made this 26 day of September ,A.D. 1979 ,

BETWEEN Donald F. Teal and Margaret G. Teal, his wife

of the County of Pinellas and State of Florida , parties of the first part, and PINELLAS COUNTY, a political subdivision of the State of Florida, party of the second part,

of the first part, for and in consid-WITNESSETH, that the said part eration of the sum of One Dollar and other good and valuable considerations to in hand paid by the said party of the second part, the receipt whereof is hereby acknowledged, do hereby grant and release unto the said party of the second part, a perpetual drainage easement over, under and across the following described property, lying in the County of Pinellas, State of Florida,

That part of Lot 11 situated in the southwest 1/4 of Section 10, Township 30 south, Range 16 east, Pinellas County, Florida, being further described as follows:

Beginning at the southwest corner of Section 10, Township 30 South, range 16 east, Pinellas County, Florida and run thence s89°51'48"E 1004.88 feet to the centerline of 44th Street North; Thence N00°05'34"E 667.83 feet; thence S89°49'24"E 40.00 feet to the est right of way of 44th Street North. For a point of beginning: Thence continue S89°49'24"E294.52 feet to the east line of Lot 11; thence S0°03'20"W 15.00 feet along said east line; thence N89°49'24"W 294.53 feet to the east right of way of 44th Street North; thence NO°03'34"E 15.00 feet to the point of beginning. 14 14298759 72 0001.

OBAMS I .40 ns .40 CA

L.S.

L.S.

IN WITNESS WHEREOF, the said part of the first part ha hereunto hand and seal the day and year first above written, set

For maintenance of a drainage facility

Signed, sealed and delivered in the presence of:

(signature of two witnesses required by Florida Law)

STATE OF COUNTY OF

L.S. L.S.

PINELLAS CO.FLORIDA Luci Min CLERK CIRCUIT COURT

12 11 55 M!#

I HEREBY CERTIFY that on this day personally appeared before me, an officer duly authorized to administer oaths and take acknowledgments,

to me well known and known to me to be the person's described in and who executed the foregoing instrument and they acknowledged before me that They executed the same freely and voluntarily for the purposes therein expressed.

WITHESS my hand and official seal this

A.D. 1979

My Compassion Express by 12, 1980 Build It Aresento & Great Cichar

HOLD F('3: PINELLAS COUNTY RAY SPECIAL ACCOUNT --

STATE OF FLORIDE Fa MARIZED (CI 12

D.R. 2892 PAGE 454

DRAINAGE EASEMENT

THIS INDENTURE, made this

2 day of

A.D. 1968,

🔿 Peter Dalenta, a single man BETWEEN

of the County of and State of first part, and PINELLAS COUNTY, a political subdivision of the State of Florida, party of the second part,

WITNESSETH, that the said part of the first part, for and in consideration of the sum of One Dollar and other good and valuable \ in hand paid by the said party of the second part, considerations to the receipt whereof is hereby acknowledged, do hereby grant and release unto the said party/of the second part, a perpetual drainage easement over and across the following described property:

> The West 15 feet of the North 2 of Farm 30, PINELLAS FARMS, in the Northeast 1/4 of Section 17, Township 30 South, Range 16 East, according plat thereof, Plat Book 7. pages 4 and 5, Records of Hillsborough County, Florida, of which Pinellas County was formerly a part.

> > STATE-DI DOCUMENTARY -OF COMPTROLLER ≈ 0 0. 3 0

IN WITNESS WHEREOF, the said part of the first part ha hand and seal the day and year first above written. unto set

Signed, sealed and delivered in the presence of:

DOCUMENTARY SUR TAX FLORIDA ≘00.55 AUG 20'68 P.B.

STATE OF Florida COUNTY OF Pinellas

I HEREBY CERTIFY that on this day personally appeared before me, an officer duly authorized to administer oaths and take acknowledgements,

Peter Dalenta, a single Man to me well known and known to me to be the person described in and who executed the foregoing instrument and acknowledged before me that acknowledged before me that

executed the same freely and voluntarily for the purposes therein expressed.

WITNESS my hand and official seal this 2^{nd} , A.D. 1968.

day of

Notary Public

My Commission Expires:
NOTAFY TIGLIC STATE of FLORIDA at LARGE

MY COMMISSION EXPIRES OCT. 5, 1968

Prepared by: Paul Bumiller. 315 Haven Street

Clearwater, Florida 30114

SIDEWALK EASEMENT

O.R. 3546 PAGE 41

141/ THIS INDENTURE, made this

day of

, A.D. 197/.

BETWEEN

A.M. WHITE (unmarried)

, part of the and State of of the County of first part, and PINELLAS COUNTY, a political subdivision of the State of Florida, party of the second part,

of the first part, for and in WITNESSETH, that the said party consideration of the sum of One Dollar and Other Good and Valuable considerations to her in hand paid by the said party of the second part, the receipt-whereof is hereby acknowledged, does hereby grant and release unto the said party of the second part, a perpetual sidewalk easement over and across the following described property, lying in the County of Pinellas, State of Florida, to wit:

A portion of Farm 62 of Pinellas Farms Subdivision in Section 17, Township 30 South, Range 16 East, as recorded in Plat Book 7, pages 4 and 5, Public Records of Pinellas County of which Hillsborough County was formerly a part.

From the Northeast corner of the SE4 of the SW4 of the SE4 of said Section 17, run West 33 feet to the West right of way line of 60th Street and the P.O.B., from the P.O.B. run South along the West right of way line of 60th Street (said right of way being 66 ft.), to the South line of said Section 17; thence run West along section line 7 ft.; AMERICAE NEW AND AND XX EXEXES thence in a northerly direction to point of beginning

Prepared by: Paul Bumiller 315 Haven Street Clearwater, Florida 33516

of the first part ha IN WITNESS WHEREOF, the said part and seal the day and year first above written. hand hereunto set

Signed, sealed and delivered

STATE --

10 14 AM

Florida STATE OF Pinellas COUNTY OF

I HEREBY CERTIFY that on this day personally appeared before me, an officer duly authorized to administer oaths and take acknowledgements,

0

A. M. White described in and who to me well known and known to me to be the person acknowledged before me that executed the foregoing instrument and executed the same freely and voluntarily for the purposes therein

expressed. WITNESS my hand and official seal this, 140

, A.D. 1971 ·

My Commission Expires:

Notary Public, State of Florida at Large My Commission Expires Nov. 13, 1974 Bonded By American Fire & Cesualty Co.

DOCUMENTARY SAT STUE FLORIDA MAY21'71

81001373

DRATHAGE EASEHERT

O.R. 5131 PAGE 225

THIS INDENTURE, made this 24 day of August A.D. 19 80 SPAHN HOHES, INC. BETHEEN of the County of Pinellas State of Florida , part y of the first part, and PIRELLAS COURTY, a political subdivision of the State of Florida, party of the second part, 15 15357697 70 0001. WITRESSETH, that the said party of the first part, for add in .40 DS consideration of the sum of One Dollar and other good and valuable considera-40 CA tions to it in hand paid by the said party of the second part, the receipt whereof is hereby acknowledged, does hereby grant and release unto the said party of the second part, a perpetual drainage easement over, under and across the following described property; lying in the County of Pinellas, State of Florida, to wit: That part of vacated right of way described as the west 23 feet of the St of Farm 30, Pinellas Farms, Section 17, Township 30 South, Range 16 East, LESS the south 15 feet, as recorded in Plat Book 7, pages 4 and 5, public records of Hillsborough County, Florida, of which Pinellas County was formerly a part. For the construction and maintenance of drainage facilities. 01 Cash II €12 No fences to be erected within the easement. 41 DS _______ 43 Int manufactures IN HITNESS WHEREOF, the party of the first part has caused these presents to be duly executed in its name by its President, and its corporate seal to be hereto affixed, attested by its the date first above written. Signed, sealed and delivered in the presence of: RECORDED PINELLAS CO. FLORIDA (Corporate Seal) Kartun J. De Wakes CLERK CIRCUIT COURT STATE OF COUNTY OF PINOLIAS Before me, the undersigned authority, this day personally appeared Fdwal G Spake, and Thelma Spake to me well known and known to me to be the individuals described in and who executed the foregoing . President and instrument as Secretary, respectively. of the Corporation named in the foregoing instrument, and they severally acknowledged to and before me that They executed said instrument on behalf of and in the name of said corporation as such officers, that the seal affixed to said instrument is the corporate seal of said corporation and that it was affixed thereto by due and regular corporate authority, that they are duly authorized by said corporation to execute said instrument and that said instru- ΩC ment is the free act and deed of said corporation. IN WITHESS WE Seal this 25th III WITNESS WHEREOF I have hereunto set my hand and affixed my official

Prepared by: Paul Bumiller 215 Hexam Stocet Clearwaters Parities Could

Hy Commission Expires

MAY 10, 1984

(Notarial Seal)

Charles and the Control of the Contr

0

day of Octoben

100 1AR). 1980.

Notary Public in and for the

County and State aforesaid.

2 88058519 DRAINAGE AND UTILITY EASEMENT

OR6700P60278

60.23

Total

41 DS

43 Int 4F Fee

SS4.3 THIS INDENTURE made this 1174 day of MARCH ATD- 1988, BETWEEN DON J. AULETTA AND GARY K. PORTER of the County of Pinellas and State of Florida, parties of the first part, and PINELLAS COUNTY, a political subdivision of the State of Plorida, attention of Engineering Department, Right of Way Division, with offices at 315 Court Street, Clearwater, Florida 34616, party of the second part,

WITNESSETH, that the said parties of the first part, for and in consideration of the sum of One Dollar and other good and valuable considerations to these in hand paid by the said party of the second part, the receipt whereof is hereby acknowledged, do hereby grant and release unto the said party of the second part, a perpetual drainage and utility easement over and across the following described property, together with reasonable access thereto for necessary construction or maintenance, lying in the County of Pinellas, State of Florida, to wit:

Prepried by: Peb Fre! 315 Court Street Clearwater, FL 33578

Lands described in "Legal Description" attached hereto and by this reference made a part hereof.

IN WITNESS WHEREOF, the said parties of the first part have hereunto set their and seal the day and year first above written.

Signed, sealed and delivered in the presence of:

Radu. & Duthished

Porter

15 15968463 40 41

TOTAL

15/1038 0.55 0.55 CASH

Witness (Signatures of two witnesses required by Florida Law)

STATE OF

COUNTY OF

I HEREBY CERTIFY that on this day personally appeared before me, an officer duly authorized to administer oaths and take acknowledgements, Don J. Auletta and Gary K. Porter

to me well known and known to me to be persons described in and they executed the foregoing instrument and they acknowledged before me that they executed the same freely and voluntarily for the purposes therein expressed.

WITNESS my hand and official seal this /// day A.D. 1985.

My Commission Expires:

NOTARY PUBLIC, STATE OF FLORIDA. MY COMMISSION EVERNES: SEPT. 15, 1991.





OR6700PG0279

Doc. No.0059S

Grantor: Don J. Auletta

Purpose: Drainage & Utilities Easement

Description

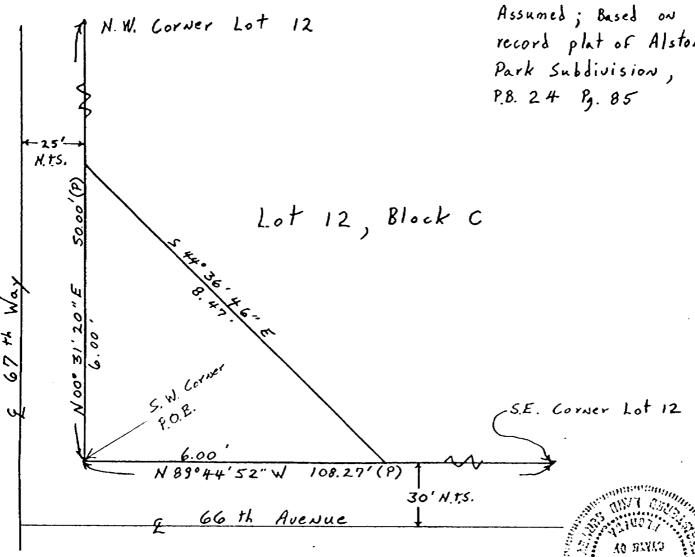
A portion of Lot 12, Block C, Alston Park, according to the plat thereof, as recorded in Plat Book 24, Page 85, public records of Pinellas County, Florida being described as follows:

Beginning at the Southwest corner of said Lot 12, run NOO*31'20"E, along the West line, a distance of 6.00 feet; thence S44*36'46"E, a distance of 8.47 feet to an intersection with the South line of said Lot 12; thence N89*44'52"W, along said South line, a distance of 6.00 feet to the POINT OF BEGINNING. a distance

Containing: 18 sq.ft. M.O.L.

Scale 1" = 2'

Bosis of Bearings: Assumed; Based on record plat of Alston Park Subdivision,



THE ABOVE SKETCH AND LAND DESCRIPTION WENES SKETCH NOT A SURVEY ERVISION AND THE THUE AND SERVICE REQUEST NUMBER: of my knowledge And belief. March 1, 1988 ENGINEERING DEPARTMENT CALCULATED BY: PROFESSIONAL LAND SURVEYOR & 3714 L. J.L. L.J.L. STATE OF FLORIDA PINELLAS COUNTY ENGINEERING DEPARTMENT LAND SURVEY DIVISION 315 COURT STREET CLEARWATER, FLORIDA 33516 CHECKED BY APPROVED BY $C\sim$

EXHIBIT "A"

SHEET / OF /

Cash II Chg ***40** Rec ← 12 Sur 43 Int age

PINELLAS NO. FLORIDA a II Julendone CLERK CIRCUIT COURT

77068186

0.8.4542 PAGE 532

10 28 AM '77 DRAINAGE EASEMENT May 3

THIS INDENTURE, made this

March 30th day of

, A.D. $19^{1/}$,

δi

M).

S

0

BETWEEN GIHLS PROPERTIES, INC. 14 |4||!935 72 000|. 03MA77 40 4.00

of the County of Pinellas and State of Florida , party 42 of the .55 ST first part, and PINELLAS COUNTY, a political subdivision of the State 89 EA Florida, party of the second part,

WITNESSETH, that the said party of the first part, for and in consideration of the sum of One Dollar and other good and valuable considerations to hold in hand paid by the said party of the second part, the receipt whereof is hereby acknowledged, do hereby grant and release unto the said party of the second part, a perpetual drainage easement over and across the following described property; lying in the County of Pinellas, State of Florida, to wit:

Across the South 20 ft. of the West 1/2 of Farm 50 along with a drainage easement across the West 15 ft. of Farm 50, lying South of the right-of-way of CROSS BAYOU CANAL, Section 18, Township 30 South, Range 16 East, PINELLAS FARMS, as recorded in Plat Book H-7, Pages 4 and 5 of the Public Records of Pinellas County, FL.

DOCUMENTARY E FLORIDA

IN WITNESS WHEREOF, the party of the first part has caused these presents to be duly executed in its name by its HENRY 13/ANJON President, and its corporate seal to be hereto affixed, attested by its METAC-BLANJON Secretary, the date first above written.

Signed, Sealed and delivered in the presence of:

GIHLS PROPERTIES, INC.

President Its ATTEST Mela C

Its

Secretary

 $\approx 0.0.30$

(Corporate Seal) SM STATE OF FLORIDA COUNTY OF PINELLAS

STATE OF DOCUMENTARY DEPT. OF REVENUE CO P.D. = MAY-3'77

Before me, the undersigned authority, this day personally META C. BLANTON HENRY H. BLANTON appeared to me well known and known to me to be the

individuals described in and who executed the foregoing instrument President and respectively, of the Corporation named in the foregoing instrument, and they severally acknowledged to and before me that they executed said instrument on behalf of and in the name of said corporation as such officers, that the seal affixed to said instrument is the corporate seal of said corporation and that it was affixed thereto by due and regular corporate authority; that they are duly authorized by said corporation to execute said instrument and that said instrument is the free act and deed of said corporation.

IN WITNESS WHEREOF I have hereunto set my hand and affixed my official seal this _____ day of ____ March APRIL , A.D. 1977 .

My Commission Expires:

11/15/78

Silver Siagrames

Notary Public in and for the County and State aforesaid.

(Notarial Seal)

RETURN *

DRAINAGE EASEMENT

C. L. 5547 PAGE 1334

		THIS INDENTURE	. made this	11thday of	JULY	A.D. 1983,	
	OCT !!			HOMES DEVELO		MOLTA	
	BETWI					first part, and	
	of t	ne county of r	1:+:1 ::	bdivision of	the State of	Florida, party of	
	PINE the	second part,				13 10007270	70 1. 22N083
	and seco and ease the	valuable consi and part, the r release unto t ement over, und County of Pine	he sum of our derations to eceipt where the said part ler and acros	it in hand per of is hereby a y of the secon s the following of Florida, to	aid by the sa acknowledged, nd part, a po ng described o-wit:	for and in AR and other goods of the aid party of the does hereby grant erpetual drainage property lying in	9.45 CASH
	41 DS4	126, SEC Plat Boo Pinellar follows 7 and 8 11, 12, 6.0 fee	COND ADDITION ob 3, Pages 8 s County, Flo the West 3 together wi 13, 14, 15 t of Lots 4 t of Lots 5	ortion of lot TO PINELLAS and 9, Public rida, more paid the East 3 and 16, togeth and 13, togeth and 12, togeth corded in 0.	c Records of articularly days 1, 2, 3, 4 as feet of Loner with the ner with the	escribed as , 5, 6, ots 9, 10, South North vacated	CLERK CHOUNT COURT NOV 22 4 15 PH 183
	£	Page_	, of /B	locks 125 and	togother W	aforementioned ith the West	
	RETURN.	77 feet	of the East	230 feet of	, Page	ly vacated 71st Public	
١	S, 1	Documentary Ta				The few	
-	PREPARED BY:(RETURN-I ASSOCIATES, INC. FL 33733	Karleeg A DC W	Intang bie Pideltas Deput	Tax Pd. County y Clerk	/ Fla. En	Devel gineer's Regn. No. urveyor's Regn. No.	
-	TRUMENT DEUEL & 10116 x 10116 rsburg,	IN WITNESS be duly execute affixed, atte	WHEREOF, the ted in its no sted by its	party of the ame by its Pro Secretary the	first part it esident, and date first	nrveyor's Regn. No. nas caused these pr its corporate seal above written. OMES DEVEKOPMENT CO	to
and the San	SED SED SE	igned, sealed a	nd delivered of:		WADSWORTH H	OMES DEVELOPMENT CO	REPORATION
Charles And Associations	E.S. 3.	Daniel J.	Borden	uf		May (18)	
	Jorgan William	Corporate		-	Attest Tts	Secretary	
	225	TATE OF FLORID OUNTY OF PINEL	A				
		Refore me, WADSW known to me to instrument as the foregoing they executed as such office of said Corpor authority, that instrument and	the undersion on the condition of the indiversident and instrument, a said instrument, that the they are duthat said in that said in	iduals descrifuals descrifuals descrifued they sever nt on behalf seal afficult that as afficult at the was afficult at the construment is the seal afficult as a a a a a a a a a a a a a a a a a a	bed in and wespectively, ally acknowl of and in the to said instituted by said corther free act	of the Corporation edged to and before a name of said Corporation to executa and deed of said corporation to execut and deed of said c	regoing n named in e me that poration orate Seal corporate e said orporation.
	S	seal this <u>litt</u>	h day of	have hereunto JULY	set my hand , A.D. 1983	and affixed my off 3.	10101
	y	My Comission Programme Programme Internation	Seal)	HOLD FOR:	Count	y Public in and for y and State afores	the aid
			58 i	CIAL ACCOU	/KT ~		

١

I#: 2007389137 BK: 16082 PG: 2262, 12/12/2007 at 09:30 AM, RECORDING 8 BURKE, CLERK OF COURT PINELLAS COUNTY, FL BY DEPUTY CLERK: CLKDM03

ATTACHMENT "C-12"

RESOLUTION NO. 07-179

RESOLUTION VACATING A PORTION OF 71ST AVENUE NORTH PUBLIC RIGHT-OF-WAY, RESERVING A DRAINAGE AND UTILITY EASEMENT, IN THE PINELLAS PARK 2ND ADDITION SUBDIVISION PLAT, AS RECORDED IN PLAT BOOK 3, PAGE 8, OF THE PUBLIC RECORDS OF PINELLAS COUNTY, FLORIDA

WHEREAS, John B. Grant, Patricia A. Grant, James Albright, and Deborah Edwards Albright, formerly known as Deborah Edwards, petitioned this Board of County Commissioners to vacate the following described property:

Lands described in legal description attached hereto and by this reference made a part hereof; and

WHEREAS, the Petitioners hold the underlying fee ownership of the portion of the plat they are seeking to have vacated, and the vacation of such portion of the plat will not affect the ownership or right of convenient access of persons owning other parts of the subdivision; and

WHEREAS, the Petitioners have shown that the requested vacation will not cause injury to surrounding property owners and is not needed for any public purpose; and

WHEREAS, other County departments have determined they have no need for the property; and

ATTACHMENT "C-12"

WHEREAS, the Petitioners are initiating a vacation which will return one-half of the vacated right-of-way to each of the adjacent property owners; and WHEREAS, the Publisher's Affidavit, showing compliance with the notice requirements of Chapter 336.10 of the Florida Statutes, has been received by the Board of County Commissioners.

NOW, THEREFORE, BE IT RESOLVED by the Board of County Commissioners of Pinellas County, Florida, in regular session duly assembled on this 20th day of November, 20 07, that the above described property and plat be, and the same are hereby vacated, reserving a drainage and utility easement, insofar as this Board of County Commissioners has the authority to do so.

BE IT FURTHER RESOLVED that this resolution, the proof of publication of the notice of public hearing, and the proof of publication of the notice of adoption hereof, be recorded in the deed records of Pinellas County, Florida.

Commissioner	Latvala		foregoing	resolution
and moved its adoption,	which was seco	nded by Commissioner	Welch	
and upon roll call, the v				

AYES: Duncan, Stewart, Harris, Seel, Latvala, Morroni and Welch.

NAYS: None.

ABSENT AND NOT VOTING: None.

H:\Documents\Real Estate Division\VACATIOn\PETITIONS-PENDING\File#1272 71st Ave North\Board package\Resolution\doc

ATTACHMENT "C-12"

APPROVED AS TO FORM FIXE OF COUNTY ATTORNEY

Attorney

ALINE SOLE AS VO I, KENNETH P. BURKE, Clerk of the Circuit Court and Clerk Ex-Officio, Board of County Commissioners, do hereby certify that the above and foregoing is a true and correct copy of the original as it appears in the official files of the Board of County Commissioners of Pinellas County, Florida, Witness my hand and seal of said County FL this day of A.D. 20 CENNETH P. BURKE, Clark of the Circuit Court Ex-Officio Clerk of the Board of County Commissioners, Pinellas County, Florida.

PINELLAS ĆOÚNTY PUBLIC WORKS DIVISION OF SURVEY AND MAPPING 22211 U.S. HIGHWAY 19 N. BLDG. 16 CLEARWATER, FLORIDA 33765-2347 PHONE: (727) 464-8904 FAX: (727) 464-8906



Section 30, Township 30 South, Range 16 East

Description

That portion of 71st Avenue North, also known as 11th Avenue per Pinellas Park 2nd Addition subdivision as recorded in Plat Book 3, Page 8, public records of Pinellas County, Florida, bounded on the north by the South line of Lot 9, Block 116, bounded on the south by the North line of Lot 16, Block 115, bounded on the east by the northerly extension of the East line of Lot 16, Block 115, bounded on the West by the northerly extension of the West line of Lot 16, Block 115, Pinellas Park 2nd Addition subdivision, as recorded in Plat Book 3, Page 8, lying in Section 30, Township 30 South, Range 16 East, Pinellas County, Florida.

Containing: 11,100 square feet more or less.

Certification

The above land description was prepared under my supervision and is true and correct to the best of my

knowledge and belief.

Laurence (Larry J. Leonard, P.L.S.

Professional Land Surveyor No. 4848

SFN 501 - Parcel Number 1272

SEAL

Date

ATTACHMENT "C-12"



www.pinellas-news.com

TEL (727) 894-2411

FAX (727) 894-2522

Influidation de la PINELLAS CO BOARÓ RÉCORDS

Attn: MS LINDA REED

315 COURT STREET 5TH FL CLEARWATER, FL 33756-5165

STATE OF FLORIDA COUNTY OF PINELLAS

Before the undersigned authority personally appeared, Jolanta McGraw, who on oath says that she is the Legal Account Executive of the Pinellas News a weekly newspaper published in St. Petersburg located within Pinellas County, Florida: that the attached copy of advertisement PUBLIC HEARING NOTICE in the matter of IN RE: PETITION OF JOHN B. AND PATRICIA A. GRANT AND DEBORAH EDWARDS ALBRIGHT TO VACATE, was published in the said newspaper in the issues of NOVEMBER 2, 2007.

Affiant further says that the said Pinellas News is an ewspaper published at St. Petersburg, in said Pinellas County, Florida, and that the said newspaper heretofore has been continuously published in said Pinellas County, each week and has been entered as a periodical mail matter at the post office in St. Petersburg in said Pinellas County, for a period of one year preceding the first publication of the attached copy of advertisement; and affiant further says that she has neither paid nor promised any person, firm or corporation any discount, rebate, commission or refund for the purpose of securing this advertisement for publication in said newspaper.

The foregoing instrument was acknowledged before me by Jolanta McGraw, personally known to me this **2ND** Day of **NOVEMBER**, **2007**, AD.

Notary Public

ROBER

MY COI

EXP

800-3-NOTARY FL Not

ROBERT MCLEAN POTTER MY COMMISSION #DD 449849 EXPIRES: JULY 12, 2009 FL Notary Discount Assoc, Co. NO.: **110207** ACCT: **15004**

Subject: PUBLIC HEARING ON NOVEMBER 20,

2007

NOTICE OF PUBLIC HEARING

Notice is hereby given that on the 20th day of November, 2007, beginning at 6:30 P.M., a public hearing will be held by the Board of County Commissioners in the County Commission Assembly Room, Fifth Floor, Pinellas County Courthouse, 315 Court Street, Clearwater, Florida to consider the petition of John B. and Patricia A. Grant and James and Deborah Edwards Albright to vacate the following:

A portion of 71st Avenue North Public Right-of-Way, as recorded in Plat Book 3, Page 8 of the Public Records of Pinellas County, Florida, and reserving a drainage and utility easement.

The Resolution can be reviewed at Pinellas County Board Records, 5th Floor, 315 Count Street, Clearwater, Florida 33756, (727) 464-3464.

Persons are advised that, if they decide to appeal any decision made at this meeting/hearing, they will need to ensure that a verbatim record of the proceedings is made, which record includes the testimony and evidence upon which the appeal is to be based.

IF YOU ARE A PERSON WITH A DISABILITY WHO NEEDS ANY ACCOMMODATION IN ORDER TO PARTICIPATE IN THIS PROCEEDING, YOU ARE ENTITLED, AT NO COST. TO YOU, TO THE PROVISION OF CERTAIN ASSISTANCE. WITHIN TWO (2) WORKING DAYS OF YOUR RECEIPT OF THIS NOTICE, PLEASE CONTACT THE OFFICE OF HUMAN RIGHTS, 400 SOUTH FORT HARRISON AVENUE, SUITE 500, CLEARWATER, FLORIDA 33756, (727) 464-4062 (VITDD).

KEN BURKE, CLERK TO THE BOARD OF COUNTY COMMISSIONERS'

By: Cynthia N. Haumann, Deputy Clark
15004 NOV. 2, 2007

110207

533 4th Street North • Saint Petersburg, FL 33701-2301 P.O. Box 1507 • Saint Petersburg, FL 33731-1507



ATTACHMENT "C-12"



TEL (727) 894-2411

FAX (727) 894-2522

talladlahaldidalladdarilfilladdardlddadd

PINELLAS CO BOARD RECORDS

Attn: MS LINDA REED 315 COURT STREET 5TH FL CLEARWATER, FL·33756-5165

STATE OF FLORIDA COUNTY OF PINELLAS

Before the undersigned authority personally appeared, Jolanta McGraw, who on oath says that she is the Legal Account Executive of the Pinellas News a weekly newspaper published in St. Petersburg located within Pinellas County, Florida: that the attached copy of advertisement PUBLIC NOTICE in the matter of IN RE: PETITION OF JOHN B. GRANT, ET AL, was published in the said newspaper in the issues of **DECEMBER 7, 2007.**

Affiant further says that the said Pinellas News is a newspaper published at St. Petersburg, in said Pinellas County, Florida, and that the said newspaper heretofore has been continuously published in said Pinellas County, each week and has been entered as a periodical mail matter at the post office in St. Petersburg in said Pinellas County, for a period of one year preceding the first publication of the attached copy of advertisement; and affiant further says that she has neither paid nor promised any person, firm or corporation any discount, rebate, commission or refund for the purpose of securing this advertisement for publication in said newspaper.

The foregoing instrument was acknowledged before me by Jolanta McGraw, personally known to me this 7TH Day of DECEMBER, 2007, AD.

Notary Public

ROBERT MCLEAN POTTER MY COMMISSION # DD4499 EXPIRES: July 12, 2009 NOTARY FL Notary Disco

NO.: 120715 ACCT: 15004

Subject: PETITION OF JOHN B. GRANT, ET AL

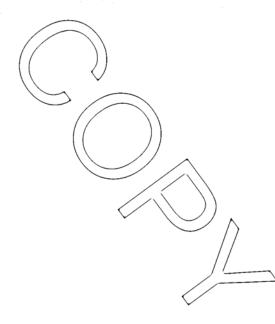
PUBLIC NOTICE


You will please take notice that the Board of County Commissioners of Pinellas County at its regular meeting of November 20, 2007 in the County Commission Assembly Room, Pinellas County Courthouse, Clearwater, Florida, adopted a reso-·lution vacating the following legally described property as petitioned by John B. Grant, Patricia A. Grant, James Albright and Deborah Edwards Albright.

A portion of 71st Avenue North Public Right-of-Way, Reserving a drainage and utility easement, in the Pinellas Park 2nd Addition Subdivision Plat, as recorded in Plat Book 3, Page 8, of the public records of Pinellas County,

> KEN BURKE, CLERK TO THE BOARD OF COUNTY COMMISSIONERS By: Cynthia N. Haumann, Deputy Clerk DEC. 7, 2007

120715





RECEIVED BOARD OF

2007 DEC 11 AM 9: 30

BOARD OF COUNTY COMMISSIONERS PINELLAS COUNTY FLORIDA

UTILITY EASEMENT 81137644

O.R. 5239 PAGE 1849

THIS INDENTURE, made this 27th day of February _, A.D. 1981 .

BETWEEN

A & M SUPPLY, INC.

of the County of Pinellas and State of Florida , part y of the first part, and PINELLAS COUNTY, a political subdivision of the State of Florida, party of the second part,

WITNESSETH, that the said party of the first part, for and in consideration of the sum of One Dollar and other good and valuable considerations to it in hand paid by the said party of the second part, the receipt whereof is hereby acknowledged, do hereby grant and release unto the said party of the second part, a perpetual Utility easement over and across the following described property; lying in the County of Pinellas, State of Florida, to wit:

Of Cash 21 Chg

That 15 foot vacated right of way lying west of Farm 30, Pinellas Farms as recorded in Plat Book 7, pages 4 and 5 of the public records of Hillsborough County, Florida of which Pinellas County was formerly a part, which lies south of the ACL Railroad in Section 19, Township 30 South, Range 16 East.

CIF 2 O

15 15404375 71 (11. 27AG81 41 .45 DS .45 CA

IN WITNESS WHEREOF, the party of the first part has caused these presents to be duly executed in its name by its _______President, and its corporate seal to be hereto Secretary, the date first above written. affixed, attested by its

Signed, Sealed and delivered in the presence of:

٠٠٠

CLERX CIRCUIT COURT

Secretary

(Corporate Seal)

Aug 27 11 54 AM '81

STATE OF Florida COUNTY OF Pinellas

Before me, the undersigned authority, this day personally appeared Philip H. Eaton, Jr. and Gary T. Session to me well known and known to me to be the individuals described in and who executed the foregoing instrument President and Secretary, respectively, of the Corporation named in the foregoing instrument, and they severally acknowledged to and before me that they executed said instrument on behalf of and in the name of said corporation as such officers that the seal affixed to said instrument is the corporate seal of said corporation and it was affixed thereto by due and regular corporate authority; that they are duly authorized by said corporation to execute said instrument and that said instrument is the free act and deed of said corporation.

IN WITHESS WHEREOF I have hereunto set my hand and affixed my official seal this 27th day of February , A.D. 1981.

> Notary Public in and for the County and State aforesaid.

My Commission Expires:

Prepared by: Paul Bumiller

HOLD FOR: Clearwater First Fig. PINELLAS COUNTY RAY SPECIAL ACCOUNT -



known and known to me to be the person described in and executed the foregoing instrument and he acknowledged before me that he executed the same freely and voluntarily for the purposes therein expressed.

WITNESS my hand and official seal this March, A.D. 1987.

My Commission Expires:

editar restle state of florida EC1000 1927 (1834) 183, 199.

rulle 1) Khangi Notary Public

HOLD FOR: PINELLAS COUNTY R/W SPECIAL ACCOUNT -

O.R. 3342 PAGE 128

ATTACHMENT "C-15"

PINELLAS CO. FLORIDA
HAROLD MULLEHDORE. CLERK

Jun 12 3 39 PM '70

DRAINAGE AND UTILITY EASEMENT

THIS INDENTURE, made this / day of June,
A.D. 1970, BETWEEN UNITED TOOL SUPPLY CO., INC., ABA INDUSTRIES,
INC., JEG CORPORATION and MODERN TOOL & DIE COMPANY, of the
County of Pinellas and State of Florida, parties of the first
part, and PINELLAS COUNTY, a political subdivision of the State
of Florida, party of the second part,

WITNESSETH, that the said parties of the first part, for and in consideration of the sum of One Dollar and other good and valuable considerations to them in hand paid by the said party of the second part, the receipt whereof is hereby acknowledged, do hereby grant and release unto the said party of the second part, a perpetual drainage and utility easement over and across the following described property lying in the County of Pinellas, State of Florida, to wit:

The West 15 feet of the SW 1/4 of the SW 1/4 of the SE 1/4 of Section 16, Township 30 South, Range 15 East, and the East 15 feet of the SE 1/4 of the SE 1/4 of the SE 1/4 of the SE 1/4 of Section 16, Township 30 South, Range 16 East.

For construction, operation and maintenance of public utilities and necessary drainage facilities.

IN WITNESS WHEREOF, the parties of the first part have caused these presents to be duly executed in the name of each corporation by its respective President, and its corporate seal to be hereto affixed, the date first above written.

APPROVED AS

Prepared by: Paul Bumiller

315 Haven Street Clearwater, Florida 33516 (SEAL)

Proper

O.R. 3342 PAGE 129

STATE	OF	FLORIDA)	SS.
COLIMITY	േ	PINETIA	3	20.

I HEREBY CERTIFY that on this day personally appeared before me, an officer duly authorized to administer oaths and take acknowledgments, PETER J. BLANCO, President of UNITED TOOL SUPPLY CO., INC., a Florida corporation, to me well known and known to me to be the person described in and who executed the foregoing instrument as such officer and acknowledged before me that he executed the same freely and voluntarily on behalf of said corporation for the purposes therien expressed.

WITNESS my hand and official seal this / day of JUNE , 1970.

Notary Public

My Commission Expires:

HOTAKY PUBLIC, STATE OF FLORIDA AT LARGE MY COMMISSION FXPIRES MAR. 22, 1972 BONDED THROUGH FRED W. DIESTELHORS

STATE OF FLORIDA) ss.

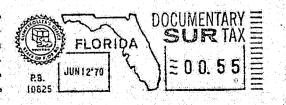
I HEREBY CERTIFY that on this day personally appeared before me, an officer duly authorized to administer oaths; and take acknowledgments, ALAN K. ANDERSON, President of ABA INDUSTRIES, INC., a corporation, to me well known and known to me to be the person described in and who executed the foregoing instrument as such officer and acknowledged before me that he executed the same freely and voluntarily as the act and deed of said corporation.


of $J \nu N \epsilon$ MITNESS my hand and official seal this $J^{s\tau}$ day of $J \nu N \epsilon$, 1970.

Puchard St. For

My Commission Expires:

NOTARY PUBLIC, STATE OF FLORIDA AT LARGE MY COMMISSION FXPIRES MAR. 22, 1972 BONDED THROUGH FRED W. DIESTELHORD





ATTACHMENT "C-15"

O.R. 3342 PAGE 130

STATE OF FLORIDA) COUNTY OF PINELLAS) ss.
I HEREBY CERTIFY that on this day personally appeared before me, an officer duly authorized to administer oaths and take acknowledgments,
of June , 1970. WITNESS my hand and official seal this 2nd. day Of June , 1970.
My Commission Expires: Aug. 24, 1970
STATE OF FLORIDA) COUNTY OF PINELLAS)
I HEREBY CERTIFY that on this day personally appeared before me, an officer duly authorized to administer oaths and take acknowledgments,
WITNESS my hand and official seal this 2nd. day of June , 1970.
<u> Alma M. Easterla</u>
My Commission Expires: August 24, 1970

Q1 Corb 11 Cha 43 Int c ...

O.R. 5133 PAGE 511

Tot 404 25

81004229

DRAINAGE EASEMENT

day of

Galy A.D. 1980.

BETWEEN

JAMES T. PAUL

of the County of Pinellas and State of Florida , party part, and PINELLAS COUNTY, a political subdivision of the State of Florida, party of the second part,

WITNESSETH, that the said part y of the first part, for and in consideration of the sum of One Dollar and other good and valuable considerations to him in hand paid by the said party of the second part, the receipt whereof is hereby acknowledged, does hereby grant and release unto the said party of the second part, a perpetual drainage easement over, under and across the following described property, lying in the County of Pinellas, State of Florida, to wit:

> Lands described in Schedules A and B attached hereto and by this reference made a part hereof.

14 14354267 72 0001. 187V81 .40 DS .40 CA

L.S.

RECORDED ELAS CO FLORIDA J. De Beater

Jan 12 .1. 04 PH '81

IN WITNESS WHEREOF, the said part y of the first part has hereunto his hand and seal the day and year first above written.

SIGNED, SEALED AND DELIVERED IN THE PRESENCE OF:

James T. Paul

Signature of two witnesses required by Florida Law

STATE OF FLORIDA COUNTY OF PINECLAS

I HEREBY CERTIFY that on this day personally appeared before me, an officer duly authorized to administer oaths and take acknowledgments,

James T. Paul

to me well known and known to me to be the person—described in and who executed the foregoing instrument and acknowledged before me that executed the same freely and voluntarily for the purposes therein expressed.

WITNESS my hand and official seal the 10

A. D. 19<u>80</u>.

My Commission Expires;

Ç



110th Avenue - U.S. 19 to 49th Street 52nd Street - U.S. 19 to 110th Avenue Parcel No. 801.1

Grantor: James T. Paul

O.R. 5 1 3 3 PAGE 512

Legal Description

A tract of land, being a portion of the North ½ of Farm 37, Pinellas Farms Subdivision, in the SW4 of Section 16, Township 30 South, Range 16 East, according to plat thereof, as recorded in Plat Book 7, pages 4 and 5, public records of Hillsborough County, Florida, of which Pinellas County was formerly a part, being described as follows:

Commencing at the center of said Section 16, run S 89°49'42" W, along the East/West centerline of said Section 16, 40.00 ft.; thence S 00°16'57" W, along a line 40.00 ft. West of and parallel with the North/South centerline of said Section 16, 55.00 ft. to a point on the westerly right of way line of 52nd Street North for a Point of Beginning; thence continue S 00°16'57" W along said Westerly right of way line of 52nd Street North, the same being a line 40.00 ft. West of and parallel with the North/South centerline of said Section 16, 14.09 ft.; thence N 44°56'41" W, 40.97 ft. to the South right of way line of 110th Avenue North; thence N 89°49'42" E along said South right of way line, the same being 40 ft. south of and parallel with the East/West centerline of said Section 16, a distance of 14.09 ft.; thence S 44°56'41" E, 21.13 ft. to the Point of Beginning.

As Perpetual Drainage Easement

Containing: 311 sq. ft., M.O.L. 0.007 acres, M.O.L.



June 25, 1980



110th Avenue - U.S. 19 to 49th Street 52nd Street - U.S. 19 to 110th Avenue Parcel No. 801.2 Grantor: James T. Paul

O.R. 5133 PAGE 513

Legal Description

A parcel of land, being a portion of the North & of Farm 36, Pinellas Farms Subdivision, in the SE% of Section 16, Township 30 South, Range 16 East, Pinellas County, Florida, according to plat thereof, as recorded in Plat Book 7, pages 4 and 5 of the public records of Hillsborough County, Florida, of which Pinellas County was formerly a part, being described as follows:

Commencing at the center of said Section 16, run N 89°49'42" E, along the East/West centerline of section, 40,00 ft.; thence S 00°16'57" W, 55.00 ft. to a point on the East right of way line of 52nd Street North, as described in O.R. 4851, page 707, public records of Pinellas County, Florida, for a Point of Beginning; thence N 45°03'19" E, 21.30 ft. to the south right of way line of 110th Avenue No. as described in aforesaid instrument; thence N 89°49'42" E, along the south right of way line of said 110th Avenue North, 14.20 ft.; thence S 45°03'19" W, 41.46 ft. to the East right of way line of said 52nd Street North; thence N 00°16'57" E along said East right of way line, 14.20 ft. to the Point of Beginning.

As Perpetual Drainage Easement

Containing: 314 sq. ft., M.O.L.



June 25, 1980

89218465 DRAINAGE EASEMENT

THIS INDENTURE made this 29 7 day of August,
A.D. 1989, BETWEEN VERNON R. HASTINGS, 5925 110th Kvenue North, Pinellas Park, Florida of the County of Pinellas and State of Florida , party of the first part, and PINELLAS COUNTY, a political subdivision of the State of Florida, ATTN: Engineering - Right of Way Division, with offices located at 315 Court Street, Clearwater, Florida 34616, party of the second part,

WITNESSETH, that the said party of the first part, for and in consideration of the sum of One Dollar and other good and valuable considerations to these in hand paid by the said party of the second part, the receipt whereof is hereby acknowledged, do hereby grant and release unto the said party of the second part, a perpetual drainage easement over and across the following/described property, together with reasonable access thereto for necessary construction or maintenance, lying in the County of Pinellas, State of Florida, to wit:

> Lands described in legal description attached hereto and by this reference made a part hereof.

L.S.

Prepared by: Bcb Powell

IN WITNESS WHEREOF, the said parties of the first part have hereunto 315 Court Street Clearwater, FL 3158t their hands and seals the day and year first above written.

> Signed, sealed and delivered in the presence of:

Witness

Vernon R. Hastings

Witness

Witness MIF

(Signatures of two witnesses: required by Florida Law) REV

STATE OF Flanida COUNTY OF 4/1/e//as

TOTAL

Documentary Tax Pd. \$ _ Intenpials Tax Pd. , Clerk, Binelias County

I HEREBY CERTIFY that on this day personally appeared before me, an officer duly authorized to administer oaths and take acknowledgements, Vernon R. Hastings

to me well known and known to me to be person described/in and he executed the foregoing instrument and he acknowledged before me that he executed the same freely and voluntarily for the purposes therein expressed.

WITNESS my hand and official seal this 🔏

A.D. 1987.

My Commission Expires: Notary Public State of Florida My Commission Expires Aug. 4, 1990 Bouded they lies fi's a harresce ber.

07-01-89 12:30:27 27011944 GEK

01 DOC STAMPS

Ź \$D.55

TOTAL:

\$0.55 **10.** 55

CASH AMT. TEMDERED: CHARSE:

\$0.00

GJG/



ATTACHMENT "C-17"



"Serving You Every Day"

SECTION 17, TOWNSHIP 30 SOUTH, RANGE 16 EAST

Parcel No.//: 801.1

Grantor(s) : Vernon R. Hastings

Project :/110th Ave. N.: 58th St. N. to 60th St. N.

Doc 00885/Pg/12 SFN 296

Description

The Bast 10 ft. of the North 10 ft. of the South 20 ft. of th East 115 ft. of the South 1/2 of the South 3/5ths of Farm 31, Pinellas Farms Subdivision, as recorded in Plat Book 7, Pages 4 and 5, Public Records of Hillsborough County, Florida, of which Pinellas County was formerly a part, in Section 17, Township 30 South, Range 16 East, the same being that portion of Farm 31 lying within 35 ft. of the South line of Southeast Quarter (SE1/4) of the Northeast Quarter (NE 1/4) of said Section 17, and being a portion of the Grantor's tract, as recorded in O.R. 5783, Page 535, Public Records, Pinellas County, Florida.

Containing: 100 square feet M.O.L.

Subject to Easements and Restrictions of Record.

K G

PINELLAS COUNTY ENGINEERING DEPARTMENT LAND SURVEY DIVISION

665 U.S. HIGHWAY 19 CLEARWATER, FLORIDA 34625

ACCURACY CONTROL OF THE CONTROL OF T

THE ABOVE LAND DESCRIPTION WAS FREPARED UNDER MY SUFERVISION AND IS THUE AND CORRECT TO THE FIST OF MY INCVERGE AND FELIEF.

CHARLES N. GIBSON, JR., LAND SURVEYOR CERTIFICATE NUMBER: 4238 STATE OF FLORIDA.

PICAL COUNTY ENGINEERING DEPARTMENT, LAND SURVEY DIVISION

DATE

8-15-8

1238

SEAL



75091561

U. R. 4310 PAGE 634

EASEMENT

THIS INDENTURE, made and entered into this $27^{\pm b}$ day of November, 1974, between THE SCHOOL BOARD OF PINELLAS COUNTY, FLORIDA, hereinafter called the Grantor, and PINELLAS COUNTY, a political subdivision of the State of Florida, its successors and assigns, hereinafter called the Grantee,

WITNESSETH:

That for and in consideration of the sum of ONE DOLLAR (\$1.00) and other good and valuable consideration, the Grantor does hereby grant, bargain, sell and convey unto the Grantee, its successors and assigns, an easement for public rightof-way purposes the following described property, to wit:

> The southerly 50' (Measured from section line) of Lots 11, 12 and 13, PINELLAS GROVES, together with the easterly 50' (measured from the quarter section line) of Lots 15 and the north 1/2 of Lot 14; all in the SW 1/4 of Section 8, Township 30S, Range 16E, as recorded in Plat Book 1, Page 55, Public Records of Pinellas County, Florida

The northerly 50' (Measured from the section line) of Lots 4 and 5, PINELLAS GROVES, in the NW 1/4 of Section 17, Township 30S, Range 16E, as recorded in Plat Book 1, Page 55,

Less any existing rights-of-way and subject to any existing easements.

Public Records of Pinellas County, Florida.

TO HAVE AND TO HOLD the same in perpetuity together with all necessary rights and privileges incidental to the use and enjoyment of such easement and the installation, maintenance and protection of installations made thereon.

It is understood that the easement is given upon the express condition that it may be used by the Grantee for the purposes expressed herein, however, the Grantee or its successors shall be responsible to maintain the easement free of interference with the contiguous property of the Grantor and does hereby agree to repair or replace any grass, shrubbery, fence, ground or other structure which is damaged or removed by the Grantee. The Grantor retains the right of ingress and egress over the granted premises.

IN WITNESS WHEREOF, the Grantor has hereunto set their hands and seals the day and year first hereinabove setforth.

THE SCHOOL BOARD OF PINELLAS COUNTY, FLORIDA

Ex-officio Secretary

Signed, sealed and delivered

in the presence of:

SS

STATE OF FLORIDA

COUNTY OF PINELLAS

I HEREBY CERTIFY that on this day, before me, an officer duly authorized in the State aforesaid and in the County aforesaid to take acknowledgments, personally appeared REV. ARTHUR L. ALBERS and GUS SAKKIS, Chairman and Ex-officio Secretary, respectively, for THE SCHOOL BOARD OF PINELLAS COUNTY, FLORIDA, to me known to be the persons described in and who executed the foregoing Easement and severally acknowledged before me that they executed the same as their free act and deed for a the uses and purposes therein stated.

WITNESS my hand and official seal in the County and State last aforesaid this 27^{+1} day of November, A. D. 1974.

My Commission Expires:

NOTARY PUBLIC STATE OF FLORIDA AT LARGE MY COMMISSION EXPIRES AUG. 11, 1977 BONDED THRU GENERAL INSURANCE UNDERWRITERS

RETURN TO: PINELLAS COUNTY R/W SP_CIAL ACCOUNT -

day of Oct THIS INDENTURE, made this

, A.D. 1984.

BETWEEN AUBREY D. CLAY AND ALICE E. CLAY, HIS WIFE

O. R. 5853 PAGE 667

14 14442429 72

of the County of Pinellas and State of Florida , parties of the first part, and PINELLAS COUNTY, a political subdivision of the State of Florida, party of the second part,

WITNESSETH, that the said part of the first part, for and in consideration of the sum of One Dollar and Other Good and Valuable considerations to in hand paid by the said party of the second part, the receipt whereof is hereby acknowledged, do and release unto the said party of the second part, a perpetual sidewalk easement over and across the following described property, lying in the County of Pinellas, State of Florida, to wit:

> Lands described in "Legal Description" attached hereto and by this reference made a part hereof.

1. 930084 9.45 TOTAL 9.45 CASH Documentary Tax Ed. 5..... 145..... \$..... twangable Tax Pd. Karleen F. De Plater, Clerk Pinellas County By M. L. Jurice Wolouty Clerk

IN WITNESS WHEREOF, the said part (ES of the first part have hereunto set Thick hand and seal the day and year first above written.

Signed, sealed and delivered in the presence of:

L.S.

L.S.

STATE OF FLORIDA COUNTY OF PINELLAS

I HEREBY CERTIFY that on this day personally appeared before me, an officer duly authorized to administer oaths and take acknowledgements,

to me well known and known to me to be the persons described in and who executed the foregoing instrument and did acknowledged before me that They executed the same freely and voluntarily for the purposes therein expressed.

WITNESS my hand and official seal this 3Rd day of Oct , A.D. 1984.

My Commission Expires:

Jec 3 1984

HOLD FOR: PINELLAS COUNTY R/W SPECIAL ACCOUNT -

SECTION 17, TOWNSHIP 30 SOUTH, RANGE 16 EAST **ATTACHMENT "19"** 0. 2. 5853 PAGE 668 N.W. COR OF N.W.14 SEC 17-30-16 589°55 00 E NORTH LINE OF N.W. 1/4 50.001 118TH AVENUE N. LET UNE 589°55'00"E P.O.B PARCEL #800.15 RIW LINE PER O.R. 4392 PG. 745 いってている .563°29'08'W N00°04'47'W 10 LOT' 6 ころの REST O P.B. I PG. 55 50 PERPETUAL SIDEWALKIRASEMENT - PARCEL No. 800.1 PURPOSE: PROJECT: 118TH AVENUE N. - GUTH STREET N. TO GRAD STREET N. THE ABOVE SKETCH AND LAND DESCRIPTION WERE SKETCH NOT A SURVEY SERVICE REQUEST HUMBER | DATE PREPARED UNDER MY SUPERVISION AND ARE TRUE AND 9/25/84 MARLLAS COUNTY ENGINEERING DEPARTMENT CLEANING TOWNS CALCULATED BY DRAWN BY! . K.P.H. PROFESSIONAL LAND SURVEYOR'S 39728 STATE OF FLORIDA REF PINELLAS COUNTY ENGINEERING DEPARTMENT LAND SURVEY DIVISION 315 COURT STREET CLEARWATER, FLORIDA 33516 CHECKED BY APPROVED BY K.P.M.

SHEET 1 OF 2

A PORTION OF OF POOR QUAL-LLEGIBLE.

RSI

THIS DOCUMENT O THIS DOCUMENT I ITY AND MAY BE

SECTION 17, TOWNSHIP 30 SOUTH, RANGE 16 EAST



ATTACHMENT "19"

0.1.5853 PAGE 669

Parcel No.: 800.1

Grantor(s): Aubrey D. Clay and

Alice E. Clay, his wife

Project: 118th Ave. N.- 66th St. to

62nd. St. N.

Description

A triangular parcel, being a portion of Lot 6, Pinellas Groves Subdivision, as recorded in Plat Book 1, Page 55, Public Records of Pinellas County, Florida, in the N.W.1/4 of Section 17, Township 30 South, Range 16 East, Pinellas County, being more particularly described as follows:

Commencing at the N.W. Corner of said N.W.1/4; thence S89°55'00"E, along the North line of said N.W.1/4, for a distance of 50.00 ft., to a point of intersection with the Northerly prolongation of the Easterly R/W line of State Road 693 (66th St. N.); thence S00°04'47"E, along said prolongation, for a distance of 40.00 ft., to a point of intersection with the Southerly R/W line of 118th Avenue N. and the Point of Beginning; thence S89°55'00"E, along said Southerly R/W line, for a distance of 10.00 ft.; thence S63°29'08"W, for a distance of 11.17 ft., to a point of intersection with the aforesaid Easterly R/W line of State Road 693; thence N00°04'47"W, along said Easterly R/W line, for a distance of 5.00 ft. to the Point of Beginning.

Containing: 25.01 sq. ft.

Purpose : Perpetual Sidewalk Easement.

Subject to easements and restrictions of record.

Basis of Bearings:

Bearings shown are on an assumed meridian based on the North line of the N.W.1/4 of Section 17, Township 30 South, Range 16 East, Pinellas County, Florida, being S89°55'00"E.

ATTACHMENT "C-20"

PINELLAS COUNTY FLA. OFF.REC.BK 8232

Sala ald

AN TO THE THUM SAL

Pinettas County - Public Right of Way Division 140 Court Street

PERPETUAL EASEMENT

		<i>a</i> /
THIS INDENTURE made this	34 day of	Алогият .
A.D. 1993 , BETWEEN	W	

of the SCHOOL BOARD OF PINELLAS COUNTY of the State of Florida, party of the first part, The Board of County Commissioners of Pinellas, Florida, party of the second part.

WITNESSETH, that the said party of the first part, for and in consideration of the covenants contained herein and other good and valuable consideration, receipt of which is hereby acknowledged, does hereby grant and release unto the said party of the second part, a perpetual easement for public right of way over and across the following described property, lying in the County of Pinellas, State of Florida, to wit:

Land described in legal description attached hereto and by this reference made a part hereof. Also referred to as an additional 167.96 square feet of Right of Way for 118th Avenue North.

The conveyance and grant of this easement is contingent upon the party of the second part ensuring that the improvements be completed within two (2) years of acceptance of this easement by the Pinellas County. In the event said improvements are not complete within the above stated time, the said easement shall be voided and revert to party of the first part.

Restoration of the subject easement area, at grantee's cost to as good or better condition as exists immediately prior to construction, including sodding all areas disturbed.

IN WITNESS WHEREOF, the said party of the first part has hereunto set his hand and seal the day and year first above written.

d a	்,் Signed, sealed and delive	ered	SCHOOL BOARD OF PIN	ELLAS ,
	// In the presence of:		COUNTY:	00
	phile & M	onlyoney	Lee	K Deyamin
	Witness.	-	Chairman	
	Print Name: Shirley	o. Montgomany	Print Name:	10 100 04 04 07 47
			301 Faulth St./St	
11 RECOR	DING			Mitnes lleg
REC N	Witness		Ex-Officio Secretary	And had had had had had had had had had ha
1R219	20 Print Name:	Interior Since	Print Name:	
S	301 Fourth St. SW, Largo	. FL / / 💥	/	
<u> </u>				CABH ANT. TENDERED:
/C	(Signatures of two witnes	sses &		\$ \tag{\frac{1}{2}} \frac
ERT	required by Florida Law)		Approved as to form:	
		Sees F. De Blaker,	MILESPY	- On
EES	STATE OF FLORIDA	θ <u>εί</u> / κ΄ /	230000	emp
TF	COUNTY OF PINELLAS	700	Office of School Board A	ttorney
.V		Farisen V	Print Name:	
		3 0°	301 Fourth St. SW, Largo	, FL.
TAL 1	The foregoing instrument	was acknowledged	before me this	

19th day of February by Grue Janlor, who is/are

personally known to me or who has produced Florida Driver's License as identification and who did (did not) take an oatii.

NOTARY SEAL

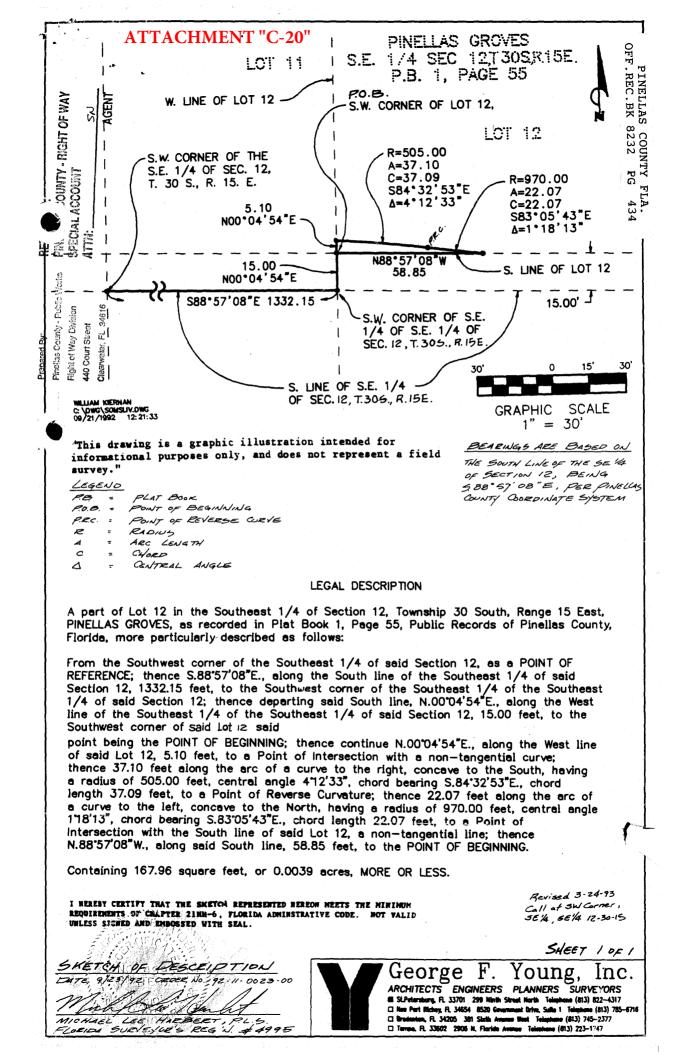
Print Name: Shirley Montromery COMMISSION NUMBER: CC028574

My Commission Expires: Notary Public State of Florida My Commission Expires Aug. 20, 1994

Bonded Thru Troy Fain . Insurance Inc.

//agr/118thave.eas

KARLEEN F. DEBLAKER, CLERK RECORD VERIFIED BY: (A)



(3)	CORDING
REC	
DS	
INT	to the transmission of the
MTF _	00-381908 DEC-15-2000 5:02pm
P/C	PINELLAS CO BK 11158 PG 1715
REV _	i 18 Ann a am agida man iang mana lami andi ian
MOTAL	DE PERPETUAL DRAIN

CARL KRUSE

PROJECT: 118th Avenue (Walsingham Road From Railroad Tracks East to Belcher Road)

P.I.D. Number: 921763 Parcel Number 'G023R1

PERPETUAL DRAINAGE EASEMENT

THIS INDENTURE, made this Halay of _______, A.D. 2000, BETWEEN ALLEN F. GATES, AS TRUSTEE OF THE ALLEN F. GATES TRUST, DATED AS OF OCTOBER 22, 1982 AND GRETCHEN H. GATES, TRUSTEE OF THE GRETCHEN H. GATES TRUST DATED OCTOBER 22, 1982, party of the first part, and PINELLAS COUNTY, a political subdivision of the State of Florida, ATTN: Engineering - Right of Way Division, with offices located at 440 Court Street, Clearwater, Florida 33756, party of the second part,

WITNESSETH, that the said party of the first part, for and in consideration of the sum of One Dollar and other good and valuable considerations to him in hand paid by the said party of the second part, the receipt whereof is hereby acknowledged, does hereby grant and release unto the said party of the second part, a perpetual drainage easement over and across the following described property, together with reasonable access thereto for necessary construction or maintenance, lying in the County of Pinellas, State of Florida, to wit:

Lands described in legal description attached hereto and by this reference made a part hereof.

Parcel Number G023R1

Parcel Number	G023R1
IN WITNESS WHEREOF, we have s	igned this easement on this 71th day of
Print Name: CARL KRUSZ Print Name: Evelyn Tabuchuc.	allen F. Sates, as Trustee Allen F. Gates, as trustee of the allen F. Gates trust, dated as of october 22, 1982
Print Name: Freign Tabuc buc (\$ignatures of two witnesses required by Florida La	GRETCHEN H. GATES, TRUSTEE OF THE GRETCHEN H. GATES TRUST DATED OCTOBER 22, 1982

PINELLAS COUNTY FLA. OFF.REC.BK 11158 PG 1716

PROJECT: 118th Avenue (Walsingham Road From Railroad Tracks East to Belcher Road) P.I.D. Number: 921763 Parcel Number G023R1

PERPETUAL DRAINAGE EASEMENT

PAGE TWO

STATE OF FLORIDA COUNTY OF PINELLAS

The foregoing instrument was acknowledged before me this Zaday of Jaday, 2000 by ALLEN F. GATES, AS TRUSTEE OF THE ALLEN F. GATES TRUST, DATED AS OF OCTOBER 22, 1982 AND GRETCHEN H. GATES, TRUSTEE OF THE GRETCHEN H. GATES TRUST DATED OCTOBER 22, 1982 who are personally known to me or who have produced a Florida Driver's License as identification and who did (did not) take an oath.

CHERYL L. HOLLENBECK

Commission # 1189189

Notary Public - California

San Diego County

My Commission # 1789189

NOTARY

Print Name Chery | L Hollenbeck

COMMISSION NUMBER: 1189189



PINELLAS COUNTY PUBLIC WORKS LAND SURVEY DIVISION 22211 U.S. HIGHWAY 19 N. CLEARWATER, FLORIDA 33765-2347

PINELLAS COUNTY FLA. OFF.REC.BK 11158 PG 1717

s) 13, TOWNSHIP 30 SOUTH, RANGE 15 EAST

Additions or deletions by other than the Professional Land Surveyor in responsible charge is prohibited. Land Description is invalid without signature and/or embossed seal of the Professional Land Surveyor



DESCRIPTION

A portion of Lot 1, PINELLAS GROVES Subdivision, as recorded in Plat Book 1, Page 55, public records of Pinellas County, Florida, the same being a portion of the grantar's tract, as recorded in O.R. 9217, Pages 302—303, public records of Pinellas County, Florida, in the Northwest 1/4 of Section 13, Township 30 South, Range 15 East, Pinellas County, being described as follows:

Commencing at the Northwest corner of said Section 13, run S 89'04'07"E along the North line of the Northwest 1/4 of Section 13, for a distance of 2727.38 feet to the North 1/4 corner of Section 13; thence S 00'33'47"W along the North—South centerline of Section 13, for a distance of 93.17 feet; thence N 89'09'52"W, for a distance of 15.00 feet to the Northeast corner of the grantor's tract, the same being the South right—of—way of 118th Avenue North, the West right—of—way of County Road 34, and the East line of aforesaid Lot 1 and the POINT OF BEGINNING; thence continue S 00'33'47"W along the West right—of—way line of County Road 34 and the East line of the grantor's tract and Lot 1, for a distance of 140.72 feet; thence S 69'11'16"W, for a distance of 171.82 feet; thence N 00'33'47"E along a line being 160.00 feet west of and parallel with aforesaid East line of the grantor's tract, for a distance of 204.11 feet to a point on aforesaid South right—of—way of 118th Avenue North and the North line of the grantor's tract; thence S 89'09'52"E along said South right—of—way and said North line of the grantor's tract, for a distance of 160.00 feet to the POINT OF BEGINNING.

Parcel G023R1 Containing: 27,586 square feet or 0.633 acres more or less.

Basis of Bearings: Bearings indicated are on an assumed meridian based on the North line of the Northwest 1/4 of Section 13, Township 30 South, Range 15 East, Pinellas County, Florida, being S 89'04'07"E.

	W 1/4 SEC 12 \ \ 2727.38	S 89'04'07"E	N 1/4 COR SEC 13-30-15
OR 9958/187-195 OR 9956/198-199	OR 9217/302-303		
COMMENCEMENT 15+00	118TH AVENUE N 60' R/W		EX R/W 20+00 60' R, 10206/128
SEC 13-30-15	EX R/w	POINT OF BEGINNING	N 89'09'52'W
	OR 9217/302-303		\$ 00.0000/348-353
	PINELLAS GROVES ————————————————————————————————————	1694	PINELLAS Subdiv
SKETCHNOT A SURVEY			6
			S J S J S J S J S J S J S J S J S J S J
H H	GO23RI	56911167W 171.82	S TOO STATE OF THE
SCALE			
0 100 200			5 N. G/
SS The above Sketch and/or Land	Description was prepared under my su wiedge and belief.	pervision and is true and	y de la santia de
CHECKED BY: CNG By: Pinellos County Pu		100	
S.F.N.: CHARLES N. GIBSON, STATE OF FLORIDA.	JR., LAND SURVEYOR CERTIFICATE NU	Y .	SEAL

EXHIBIT

SHEET 1 OF 1

Parcel No.: G023R1

N RECEIVENCE
DS
INT
FEES
MTF
P/C
REV
TOTAL (C)

00-381909 DEC-15-2000 5:02PM PINELLAS CO BK 11158 PG 1718

PROJECT: 118th Avenue (Walsingham Road From Railroad Tracks East to Belcher Road)

P.I.D. Number: 921763 Parcel Number G025

PERPETUAL DRAINAGE EASEMENT

THIS INDENTURE, made this That of July, A.D. 2000, BETWEEN ALLEN F. GATES, AS TRUSTEE UNDER AN UNRECORDED LAND TRUST DATED AS OF MARCH 8, 1996, party of the first part, and PINELLAS COUNTY, a political subdivision of the State of Florida, ATTN: Engineering - Right of Way Division, with offices located at 440 Court Street, Clearwater, Florida 33756, party of the second part,

WITNESSETH, that the said party of the first part, for and in consideration of the sum of One Dollar and other good and valuable considerations to him in hand paid by the said party of the second part, the receipt whereof is hereby acknowledged, does hereby grant and release unto the said party of the second part, a perpetual drainage easement over and across the following described property, together with reasonable access thereto for necessary construction or maintenance, lying in the County of Pinellas, State of Florida, to wit:

Lands described in legal description attached hereto and by this reference made a part hereof.

Parcel Number, G025

Parcet Num	.bei G025
IN WITNESS WHEREOF, we have 1,2,000.	signed this easement on this 7th day of
WITNESS (Sign below):	aller F. Lates, as Trustee
Print Name: (ALL KRUSZ	ALLEN F. GATES, AS TRUSTEE UNDER AN UNRECORDED LAND TRUST DATED AS OF MARCH 8, 1996
Print Name: Evelun Tabuchuc	
(Signatures of two witnesses required by Florida	Law)
STATE OF FLORIDA	
COUNTY OF PINELLAS	
The foregoing instrument was acknowledged before m	ne this Zaday of Tuly, 2000 by ALLEN

F. GATES, AS TRUSTEE UNDER AN UNRECORDED LAND TRUST DATED AS OF MARCH 8, 1996, who is personally known to me or who have produced a Florida Driver's License as

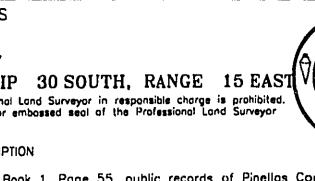
NOTARY SEAL

My Commission Cheryl L. HOLLENBECK
F:\USERS\\Wpdocz\\ Son Diego County
My Comm. Expires Jul 5, 2002

identification and who did (did not) take an oath.

NOTARY
Print Name: Chery L Hollenbeck
COMMISSION NUMBER: 1189189

ates/Drainage Easement G025.doc



PINELLAS COUNTY PUBLIC WORKS LAND SURVEY DIVISION 22211 U.S. HIGHWAY 19 N. CLEARWATER, FLORIDA 33765-2347

, TOWNSHIP 30 SOUTH, RANGE 15 EAST ECTION(S) 13

Additions or deletions by other than the Professional Land Surveyor in responsible charge is prohibited. Land Description is invalid without signature and/or embossed seal of the Professional Land Surveyor

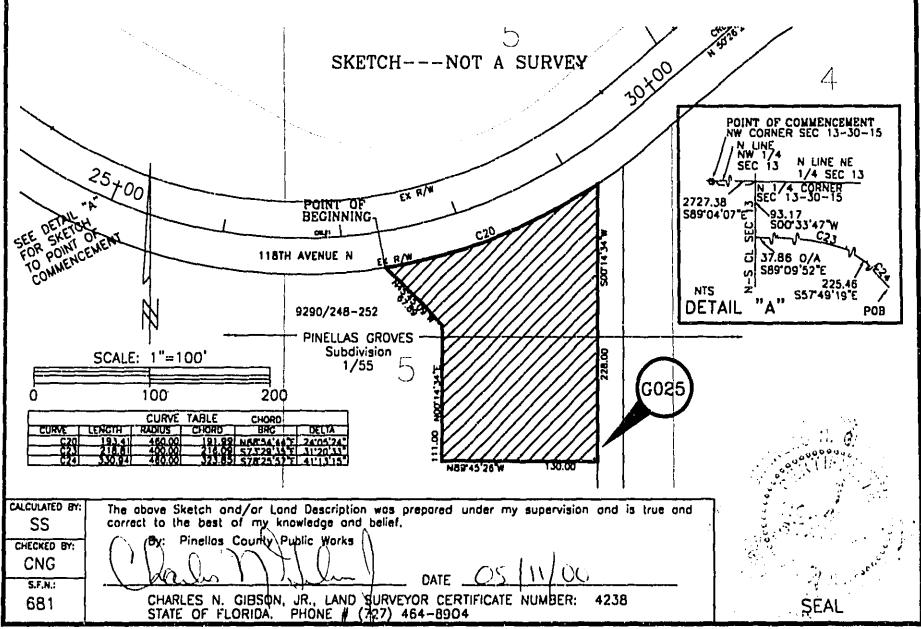
DESCRIPTION

A portion Lot 5, PINELLAS GROVES Subdivision, as recorded in Plat Book 1, Page 55, public records of Pinellas County, Florida, the same being a portion of the grantor's tract, as recorded in O.R. 9290, Pages 248-252, public records of Pinellas County, Florido, in the Northeast 1/4 of Section 13, Township 30 South, Range 15 East, Pinellas County, being described as follows:

Commencing at the Northwest corner of said Section 13, run S 89'04'07"E along the North line of the Northwest 1/4 of Section 13, for a distance of 2727.38 feet to the North 1/4 corner of Section 13; thence S 00°33'47"W along the North-South centerline of said Section 13, for a distance of 93.17 feet; thence S 89'09'52"E along said Southerly right-of-way of 118th Avenue North, for a distance of 37.86 feet to a Point of Curvature; thence continuing along said Southerly right—of-way 218.81 feet along the arc of a curve concave to the southwest, having a radius of 400.00 feet, through a central angle of 31°20'33", a chard bearing S 73'29'35"E, 216.09 feet, to a Point of Tangency; thence continue along said Southerly right-of-way, S 57'49'19"E 225.46 feet to a Point of Curvature; thence continue along said Southerly right-of-way, 330.94 feet along the arc of a curve concave to the north, having a radius of 460,00 feet, through a central angle of 41°13'15", a chord bearing S 78'25'57"E, 323.85 feet, to the POINT OF BEGINNING; thence continue along said Southerly right-of-way and along the arc of the same curve concave to the northwest 193.41 feet, having a radius of 460.00 feet, through a central angle of 24"05"24", a chord bearing N 68"54"44"E, 191.99 feet, to a Point of Non-langency; thence S 00"14"34"W, for a distance of 228.00 feet, thence N 89'45'26"W, for a distance of 130.00 feet, thence N 00'14'34"E, for a distance of 111.00 feet; thence N 45'45'09"W, for a distance of 67.89 feet to the POINT OF BEGINNING.

Parcel G025 Containing: 26,658 square feet or 0.612 acres more or less.

Basis of Bearings: Bearings indicated are on an assumed meridian based on the North line of the Northwest 1/4 of Section 13, Township 30 South, Range 15 East, Pinellas County, Florida, being S 89°04'07"E.



EXHIBIT

SHEET 1 OF 1

Parcel No.: G025

REC **98** 11158 F

00-381910 DEC-15-2000 5:02pm PINELLAS CO BK 11158 PG 1720

PROJECT: 118th Avenue (Walsingham Road From Railroad Tracks East to Belcher Road) P.I.D. Number: 921763 Parcel Numbers: GO18R1, GO19 and GO21

PERPETUAL DRAINAGE EASEMENT

RETURN TO: RIGHT OF WAY ADMINISTRATION NORTH

THIS INDENTURE, made this that day of July ,A.D. 2000, BETWEEN ALLEN F. GATES, AS TRUSTEE OF THE ALLEN F. GATES TRUST, DATED AS OF OCTOBER 22, 1982, party of the first part, and PINELLAS COUNTY, a political subdivision of the State of Florida, ATTN: Engineering - Right of Way Division, with offices located at 440 Court Street, Clearwater, Florida 33756, party of the second part,

WITNESSETH, that the said party of the first part, for and in consideration of the sum of One Dollar and other good and valuable considerations to him in hand paid by the said party of the second part, the receipt whereof is hereby acknowledged, does hereby grant and release unto the said party of the second part, a perpetual drainage easement over and across the following described property, together with

E CIA	reasonable access thereto for necessary construction of	r maintenance, lying in the County of Pinellas, State					
	of Florida, to wit:						
	Lands described in legal descr	Lands described in legal description attached hereto					
	and by this reference ma	de a part hereof.					
	Parcel Numbers: GO18	R1, GO19 and GO21					
	N WITNESS WHEREOF, we have signed t	his easement on this 7th day of July,					
	2000.						
	WITNESS (Sign below):	all I M T - +					
	Car	allen F. Sates Trustee					
	Print Name: CARL KRUSE	ALLEN F. GATES, TRUSTEE OF THE ALLEN					
	her more	F. GATES TRUST, DATED OCTOBER 22, 1982					
	Print Name: Evelyn Tabuchuc						
	(Signatures of two witnesses required by Florida Law	/)					
	STATE OF FLORIDA						
	COUNTY OF PINELLAS The foregoing instrument was acknowledged before n	11th 2000 had a see					
	F. GATES, TRUSTEE OF THE ALLEN F. GATES TR	•					
	known to me or who has produced a Florida Driver's	License as identification and who did (did not) take					
	an oath.	11. 189/11.1.61					
	CHERYL L. HO!LENBECK	Whereff & Hounteek					
	NOTARY Commission # 1189189	NOTARY O					
	Notary Public - California & San Diego County	Print Name: Chery 1 L Hollenbeck					
	My Commission Comm. Expires Jul 5, 2002	COMMISSION NUMBER: 1189189					
(4)	FAUSERS/Wpdocs/ENGINEER/PIDS/921763/ROW/Allen F, Gates/Dra	tinage Easement 8018R.doc					
REC A							
DS							
INT _	N. Community						
FEES	The second						
MITE	The state of the s						
P/C	The Contract of the Contract o						





PINELLAS COUNTY PUBLIC WORKS LAND SURVEY DIVISION 22211 U.S. HIGHWAY 19 N. CLEARWATER, FLORIDA 33765-2347

ECTION(S) 12 & 13, TOWNSHIP 30 SOUTH, RANGE 15 EAST

Additions or deletions by other than the Professional Land Surveyor in responsible charge is prohibited. Land Description is invalid without signature and/or embossed seal of the Professional Land Surveyor



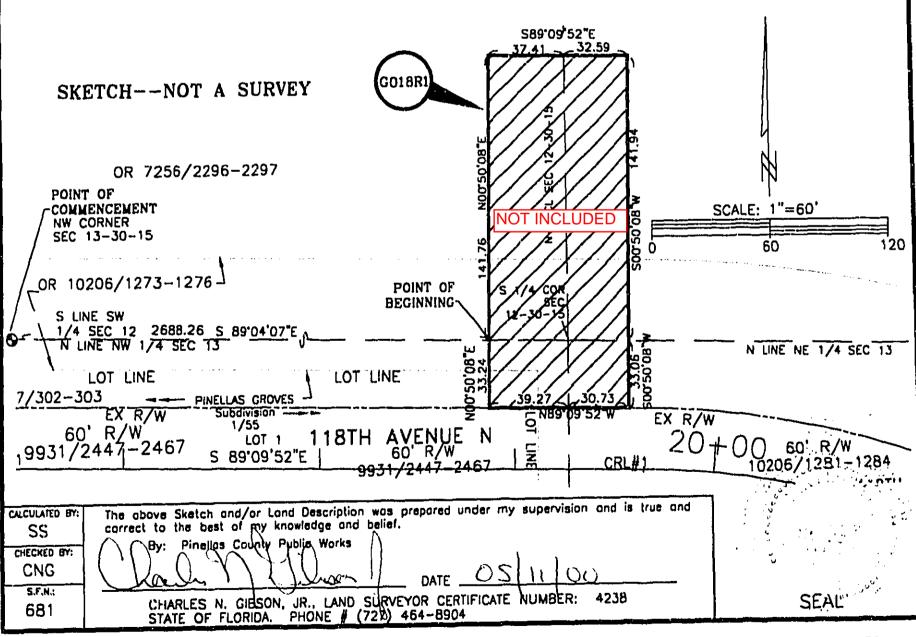
DESCRIPTION

A partian of the grantor's tract, as recorded in O.R. 7256, Pages 2296-2297 and O.R. 10206, Pages 1273-1276, public records of Pinellos County, Florido, in the Southwest 1/4 of Section 12, Township 30 South, Range 15 East and in the Northwest 1/4 of Section 13, Township 30 South, Range 15 East, and also a portion of the grantor's tract, being a part of Lots 1 and 2, PINELLAS GROVES Subdivision, as recorded in Plat Book 1, Page 55, public records of Pinellas County, Florida, in the Northwest 1/4 of Section 13, Township 30 South, Ronge 15 East, said part of Lots 1 and 2 recorded in O.R. 9217, Pages 302-303, public records of Pinellos County, Florido, being described as follows:

Commencing at the Northwest corner of said Section 13, run S 89'04'07"E along the North line of the Northwest 1/4 of said Section 13, for a distance of 2688.26 feet to the POINT OF BEGINNING; thence N 00°50'08"E, for a distance of 141.76 feet: thence S 89'09'52"E, for a distance NOT INCLUDED eet; thence S 00'50'08"W, for a distance of 141.94 feet to point on the North line of the Northeast 1/4 of said Section 13; thence continue S 00'50'08'W, for a distance of 33.06 feet to the South line of the grantor's tract, the same being the North right-of-way of 118th Avenue North; thence N 89'09'52'W along said North right-of-way, for a distance of 30.73 feet to a point on the North-South centerline of Section 13; thence continue along said North right-of-way N 89'09'52"W, for a distance of 39.27 feet; thence N 00'50'08"E, for a distance of 33.24 feet to the POINT OF BEGINNING.

Parcel G018R1 Containing: 12,250 square feet or 0.281 acres more or less.

Basis of Bearings: Bearings indicated are on an assumed meridian based on the North line of the Northwest 1/4 of Section 13, Township 30 South, Range 15 East, Pinellas County, Florida, being S 89'04'07"E.



EXHIBIT

SHEET 1 OF 1

Parcel No.: G018R1



AND DESCRIPTION OF THE PARTY OF

PINELLAS COUNTY PUBLIC WORKS LAND SURVEY DIVISION 22211 U.S. HIGHWAY 19 N. CLEARWATER, FLORIDA 33765-2347

SECTION(S) 12 & 13, TOWNSHIP 30 SOUTH, RANGE 15 EAST

Additions or deletions by other than the Professional Land Surveyor in responsible charge is prohibited. Land Description is invalid without signature and/or embassed seal of the Professional Land Surveyor



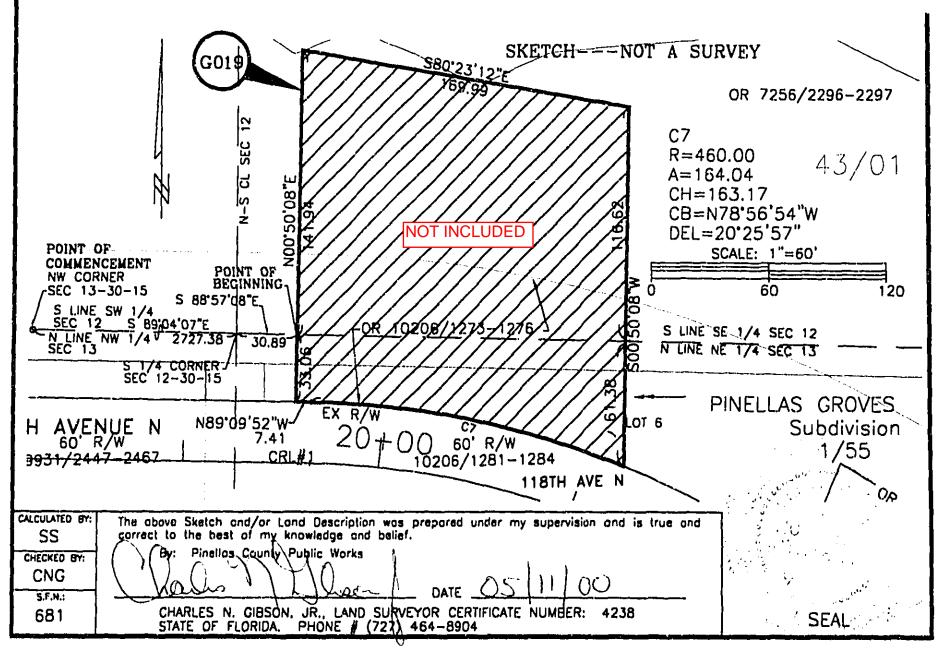
DESCRIPTION

A portion of the grantor's tract, as recorded in O.R. 7256, Pages 2296—2297 and O.R. 10206, Pages 1273—1276, public records of Pinellas County, Florida, in the Southeast 1/4 of Section 12, Township 30 South, Range 15 East and in the Northeast 1/4 of Section 13, Township 30 South, Range 15 East, Pinellas County, and also a partion of the grantor's tract, being a part of Lot 6, PINELLAS GROVES Subdivision, as recorded in Plat Book 1, Page 55, public records of Pinellas County, Florida, said portion of Lot 6 recorded in O.R. 10206, Pages 1273—1276, public records of Pinellas County, Florida, in the Northeast 1/4 of Section 13, Township 30 South, Range 15 East, Pinellas County, being described as follows:

Commencing at the Northwest corner of said Section 13, run S 89'04'07"E along the North line of the Northwest 1/4 of Section 13, for a distance of 2727.38 feet to the North 1/4 corner of Section 13; thence S 88'57'08"E along the North line of aforesaid Northeast 1/4 of Section 13, for a distance of 30.89 feet to the POINT OF BEGINNING; thence N 00'50'08"E, for a distance of 141.94 feet: thence S 80'23' NOT INCLUDED of 169.99 feet; thence S 00'50'08" W, for a distance of 61.38 feet to a Point on Curve, a radial to said point being N 21'16'05"E, the same being the Southerly line of the grantor's tract and the Northerly right-of-way of 118th Avenue North; thence along said Northerly right-of-way, 164.04 feet along the arc of a curve, concave to the south, having a radius of 460.00 feet, through a central angle of 20'25'57", a chord bearing N 78'56'54"W, 163.17 feet, to a Point of Tangency; thence continue along said Northerly right-of-way N 89'09'52"W, for a distance of 7.41 feet; thence N 00'50'08"E, for a distance of 33.06 feet to the POINT OF BEGINNING.

Parcel G019 Containing: 28,750 square feet or 0.660 acres more or less.

Basis of Bearings: Bearings indicated are on an assumed meridian based on the North line of the Northwest 1/4 of Section 13, Township 30 South, Range 15 East, Pinellas County, Florida, being S 89°04°07″E.



EXHIBIT

Parcel No.: G019

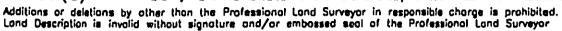
SHEET 1 OF 1

OFF REC. BK 11158 PG 1722



PINELLAS COUNTY PUBLIC WORKS LAND SURVEY DIVISION 22211 U.S. HIGHWAY 19 N. CLEARWATER, FLORIDA 33765-2347

SECTION(S) 13 , TOWNSHIP 30 SOUTH, RANGE 15 EAST





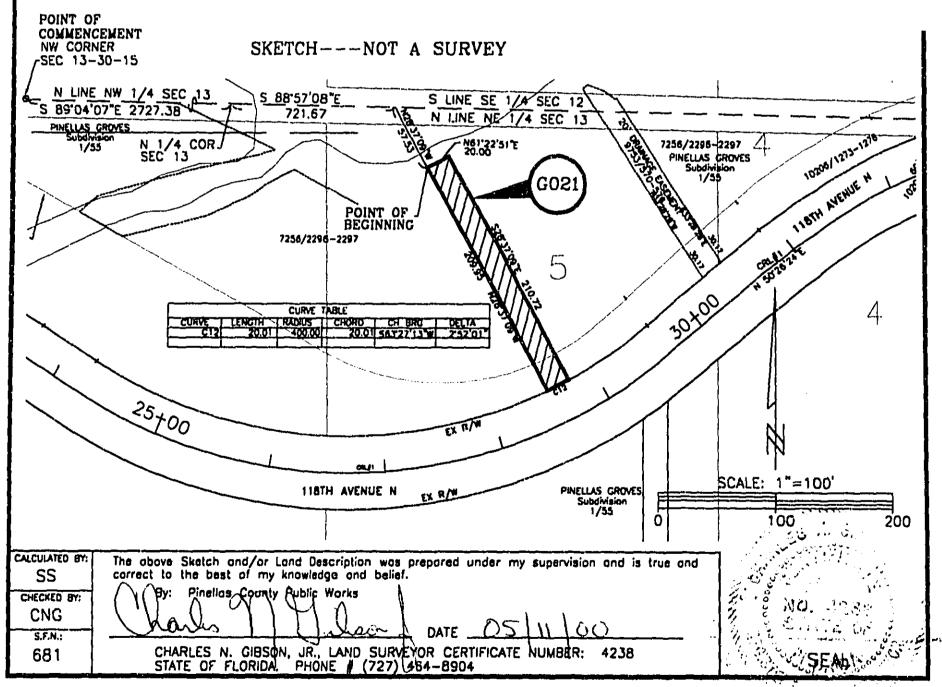
DESCRIPTION

A portion of the grantor's tract, as recorded in O.R. 7256, Pages 2296—2297 and O.R. 10206, Pages 1273—1276, also being a portion of Lot 5 PINELLAS GROVES Subdivision, as recorded in Plat Book 1, Page 55, public records of Pinellas County, Florida, in the Northeast 1/4 of Section 13, Township 30 South, Range 15 East, Pinellas County, being described as follows:

Commencing at the Northwest corner of said Section 13, run S 89'04'07"E along the North line of said Northwest 1/4 of Section 13, for a distance of 2727.38 feet to the North 1/4 corner of Section 13; thence S 88'57'08"E along the North line of aforesaid Northeast 1/4 of Section 13, for a distance of 721.67 feet; thence S 28'37'09"E, for a distance of 57.53 feet to the POINT OF BEGINNING; thence N 61'22'51"E, for a distance of 20.00 feet; thence S 28'37'09"E, for a distance of 210.72 feet to the Northerly right—of—way of 118th Avenue North, the same being the Southerly boundary of the grantor's tract, the same being a Point on Curve, a radial to said point being S 27'58'47"E; thence along said Northerly right—of—way 20.01 feet along the arc of a curve concave to the northwest, having a radius of 400.00 feet, through a central angle of 02'52'01", a chord bearing S 63'27'13"W, 20.01 feet; thence N 28'37'09"W, for a distance of 209.95 feet to the POINT OF BEGINNING.

Parcel G021 Containing: 4,209 square feet or 0.097 acres more or less.

Basis of Bearings: Bearings indicated are on an assumed meridian based on the North line of the Northwest 1/4 of Section 13, Township 30 South, Range 15 East, Pinellas County, Florida, being S 89°04°07″E.



EXHIBIT

SHEET 1 OF 1

Parcel No.: C021

I#: 2017153604 BK: 19632 PG: 823, 05/17/2017 at 08:53 AM, RECORDING 8 KEN BURKE, CLERK OF COURT AND COMPTROLLER PINELLAS COUNTY, FL BY DEPUTY CLERK:

CLKDM04

ATTACHMENT "C-24"

RESOLUTION NO.	17-27

A PORTION OF 34TH STREET NORTH RIGHT-OF-WAY LYING WITHIN THE WEST 25.00 FEET OF THE EAST 50.00 FEET OF THE NORTHEAST ¼ OF SECTION 34, TOWNSHIP 30 SOUTH, RANGE 16 EAST,

PINELLAS COUNTY, FLORIDA,
PROVIDING FOR AN EFFECTIVE DATE.

WHEREAS, Alice and Donald Morris of A.D. Morris Properties, Inc., (the Petitioners) have petitioned this Board of County Commissioners to vacate the following described property:

Lands described in the legal description attached hereto as Exhibit "A" and by this reference made a part hereof; and

WHEREAS, the Petitioners have shown that the vacation of the property described in Exhibit "A", will not affect the ownership or right of access of surrounding property owners, and

WHEREAS, the Petitioners affidavit has been received by the Board of County Commissioners; and

WHEREAS, Pinellas County desires to retain a drainage and utility easement over the vacated area of 34th Street;

NOW THEREFORE, BE IT RESOLVED by the Board of County Commissioners of Pinellas County, Florida that the above described property is hereby vacated, insofar as this Board of County Commissioners has the authority to do so, pursuant to §336.09, Florida Statutes, subject to Pinellas County's retention of a drainage and utility easement over the vacated area of 34th Street;

ATTACHMENT "C-24"

NOW BE IT FURTHER RESOLVED that this Board of County Commissioners shall adopt this resolution with authorization for the Clerk to record in the Public Records of Pinellas County, Florida.

EFFECTIVE DATE: This Resolution shall become effective upon adoption as provided by law.

In a regular mee	eting duly assemb	led on the $_$	9th	day of _	May		,	2017,
Commissioner _	Morroni	offered	the	foregoing	Resolution	and	mov	ed its
adoption, which	was seconded by	Commissio	ner _	Welch	, and ı	ıpon r	oll c	all the
vote was:								

AYES: Long, Welch, Eggers, Gerard, Justice, Morroni, and Seel.

NAYS: None.

Absent and not voting: None.

APPROVED AS TO FORM

Office of the County Attorney

EXHIBIT "A"

COUNTY ROAD 265 (34TH STREET NORTH) VACATION

DESCRIPTION (Per this Surveyor)

A portion of the 100.00 fact wide public road as declared in Board of County Commissioners Book 23, Page 253 lying in the Northeast 1/4 of Section 34, Township 30 South, Range 16 East, Pinellas County, Florida, being further described as follows:

Commence at the Northeast corner of the Northeast 1/4 of aforementioned Section 34, thence South 00°02′46″ East, a distance of 224.19 feet along the East line of said Section 34; thence North 89°54′44″ West, a distance of 25.00 feet along the North line and the Easterly extension of the lands described in Official Records Book 7910, Page 374, Public Records of Pinellas County, Florida, to the a point on the West line of the lands described in Dsed Book 1183, Page 257, Public Records of Pinellas County, Florida and the POINT OF BEGINNING; thence South 00°02′46″ East, a distance of 180.83 feet along said West line, to a point being on the South line and the Easterly extension of the lands described in Official Records Book 7910, Page 374, Public Records of Pinellas County, Florida; thence North 89°57′39″ West, a distance of 25.00 feet along said South line to the West right of way line of County Road 265, (34th Street North), as described in Proof of Posting, 34th Street North Extension, County Road 265, filed April 9, 1949; thence North 00°02′46″ West, a distance of 180.85 feet along said West right of way line to the North line of the lands described in Official Records Book 7910, Page 374, Public Records of Pinellas County, Florida; thence South 89°54′44″ East, a distance of 25.00 feet along said North line to the POINT OF BEGINNING.

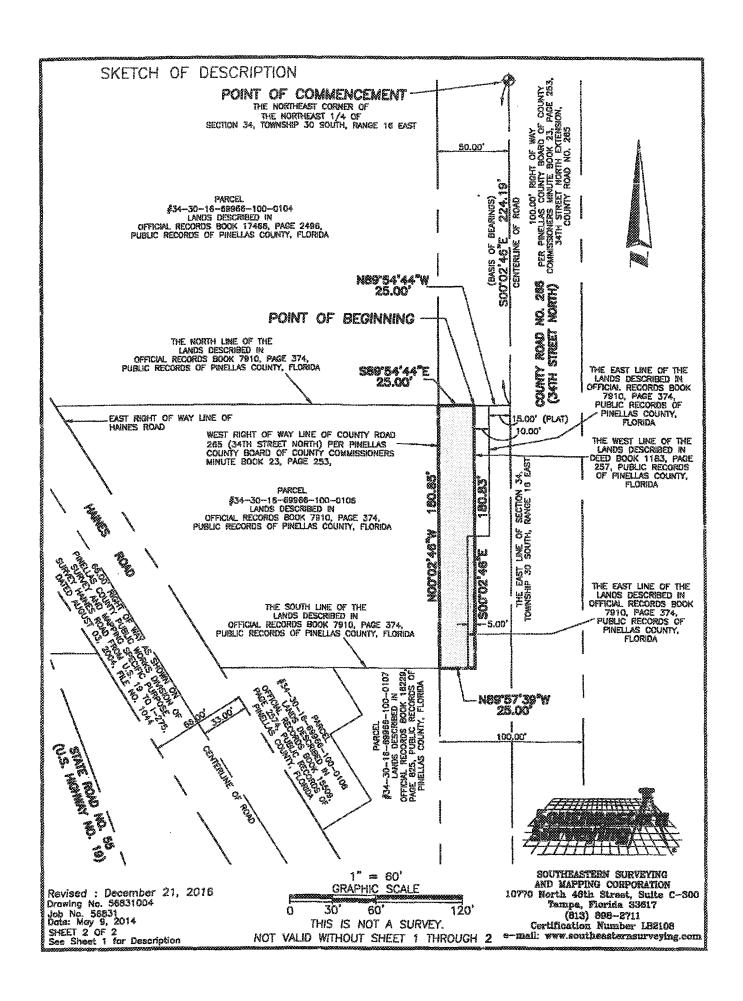
Containing 4,521 square feet or 0.10 acres, more or less.

Reviewed by:CH	57
1-19.	- 17
SENE SOL	ISIT.

SURVEYOR'S REPORT:

- Bearings shown hereon are based on the East line of Section 34, Township 30 South, Range 16 East. Pinellas Caunty, Florida, being South 00'02'46" East assumed
- I hereby certify that the "Sketch of Description" of the above described property is true and correct to the best of my knowledge and belief as recently drawn under my direction and that it meets the Standards of Practice for Land Surveying Chapter 5J-17 requirements.

Description	Date: May 9, 2014 GMK	Certification Number LB2108 \$6831004
FOR	Job Number: Scale: 56831 1" = 60'	
Ms. Alice Morris	Chapter 5J-17, Florida Administrative Code requires that a legal description drawing bear the notation that THIS IS NOT A SURVEY. REVISED: 10/11/16	SOUTHWASTERN SUBJECTING SUBJECTION SUBJECTIO
REVISED : 01/11/17 DH REVISED : 12/21/16	SHEET 1 OF 2 SEE SHEET 2 FOR SKETCH	CHARLES ARNEYT Famber 8804
		The Control of the Co

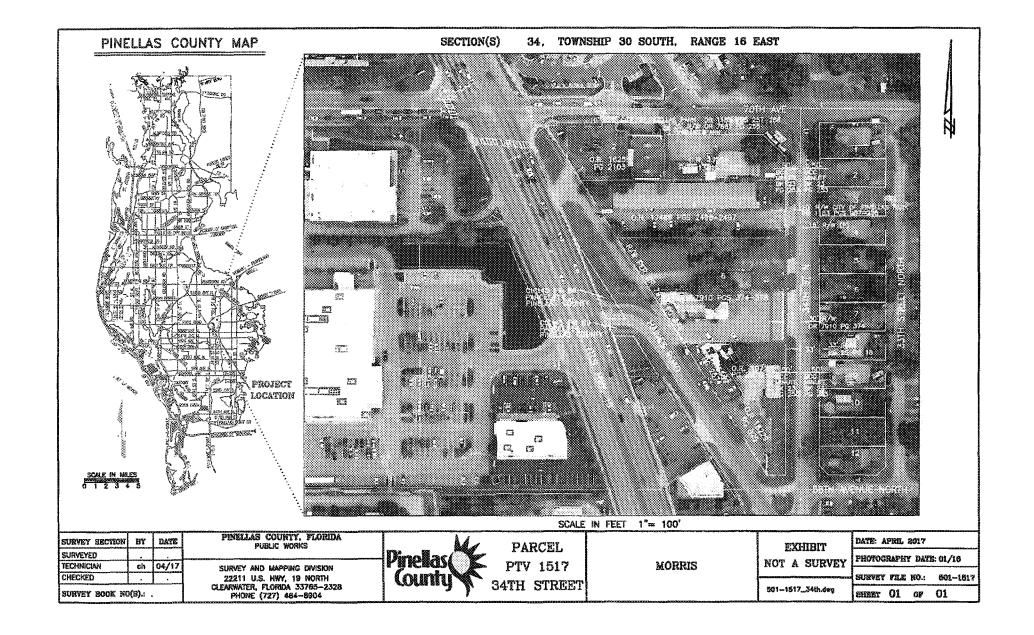


COUNTY

Έ

OFF.

REC.



Serial Number 17-02777N



Published Weekly

Clearwater, Pinellas County, Florida

COUNTY OF PINELLAS

S.S.

STATE OF FLORIDA

Before the undersigned authority personally appeared Kelly Martin who on oath says that he/she is Publisher's Representative of the Business Observer a weekly newspaper published at Clearwater, Pinellas County, Florida; that the attached copy of advertisement,

being a Notice of Public Hearing

in the matter of Public Hearing on May 23, 2017 at 6:00 pm

in the Court, was published in said newspaper in the

issues of 5/5/2017

Affiant further says that the said Business Observer is a newspaper published at Clearwater, Pinellas County, Florida, and that said newspaper has heretofore been continuously published and has been entered as periodicals matter at the Post Office in Clearwater in said Pinellas County, Florida, for a period of one year next preceding the first publication of the attached copy of advertisement; and affiant further says that he/she has neither paid nor promised any person, firm or corporation any discount, rebate, commission or refund for the purpose of securing this advertisement for publication in said newspaper.

*This Notice was placed on the newspaper's website and floridapublicnotices.com on the same day the notice appeared in the newspaper.

v Martin

2017 HAY -5 PH 12: 57

NOTICE OF PUBLIC HEARING

Notice is hereby given that on May 23, 2017, beginning at 6:00 P.M., a public hearing will be held by the Board of County Commissioners in the County Commission Assembly Room, Fifth Floor, Pinellas County Courthouse, 315 Court Street, Clearwater, Florida, 33756, to consider the petition of Eastern Shores Holding LLC, to vacate, abandon and/or close the following:

That portion of the 10 foot platted alley bounded on the South by the North line of Lots 14-16 and bounded on the North by the South line of Lot 17, Plat of Riverside Farms, Plat Book 3, Page 16, lying in Section 2, Township 27, Range 15, Pinellas County, Florida.

Persons are advised that, if they decide to appeal any decision made at this meeting/ hearing, they will need to ensure that a verbatim record of the proceedings is made, which record includes the testimony and evidence upon which the appeal is to be

IF YOU ARE A PERSON WITH A DISABILITY WHO NEEDS ANY ACCOMMODATION IN ORDER TO PARTICIPATE IN THIS PROCEEDING. YOU ARE ENTITLED, AT NO COST TO YOU, TO THE PROVISION OF CERTAIN ASSISTANCE. WITHIN TWO (2) WORKING DAYS OF YOUR RECEIPT OF THIS NOTICE, PLEASE CONTACT THE OFFICE OF HUMAN RIGHTS, 400 SOUTH FORT HARRISON AVENUE, SUITE 500, CLEARWATER, FLORIDA 33756, (727) 464-4880 (VOICE), (727) 464-4062 (TDD).

> KEN BURKE, CLERK TO THE BOARD OF COUNTY COMMISSIONERS By: Norman D. Loy, Deputy Clerk

May 5, 2017

17-0277N

Sworn to and subscribed before me this

5th day of May, 2017 A.D.

by Kelly Martin who is personally known to

Notary Public, State of Florida (SEA

> Anna Bishop COMMISSION #FF910787

EXPIRES: August 18, 2019 www.AaronNotary.com Serial Number 17-02920N



Published Weekly Clearwater, Pinellas County, Florida

2017 MAY 12 PH 12: 07

COUNTY OF PINELLAS

S.S.

STATE OF FLORIDA

Before the undersigned authority personally appeared <u>Kelly Martin</u> who on oath says that he/she is Publisher's Representative of the Business Observer a weekly newspaper published at Clearwater, Pinellas County, Florida; that the attached copy of advertisement,

being a Public Notice

in the matter of Resolution Vacating Portion of 34th Street North

in the Court, was published in said newspaper in the

issues of 5/12/2017

Affiant further says that the said Business Observer is a newspaper published at Clearwater, Pinellas County, Florida, and that said newspaper has heretofore been continuously published and has been entered as periodicals matter at the Post Office in Clearwater in said Pinellas County, Florida, for a period of one year next preceding the first publication of the attached copy of advertisement; and affiant further says that he/she has neither paid nor promised any person, firm or corporation any discount, rebate, commission or refund for the purpose of securing this advertisement for publication in said newspaper.

*This Notice was placed on the newspaper's website and floridapublicnotices.com on the same day the notice appeared in the newspaper.

PUBLIC NOTICE

You will please take notice that the Pinellas County Board of County Commissioners at its regular meeting of May 9, 2017, in the County Commission Assembly Room, Pinellas County Courthouse, Clearwater, Florida, adopted a resolution vacating the following legally described property as petitioned by Alice and Donald Morris of A.D. Morris Properties Inc.

Resolution vacating a portion of 34th Street North Right-of-Way lying within the West 25.00 feet of the East 50.00 feet of the Northeast 1/4 of Section 34, Township 30 South, Range 1¢ East, Pinellas County, Florida, and providing for an effective date.

KEN BURKE, CLERK TO THE BOARD OF COUNTY COMMISSIONERS By: Norman D. Loy, Deputy Clerk

May 12, 2017

17-02920N

Sworn to and subscribed before me this

12th day of May, 2017 A.D.

by Kelly Martin who is personally known to me

Notary Public, State of Prorida

elly Martin

Anna Bishop COMMISSION #FF910787 EXPIRES: August 18, 2019

WWW.AARONNOTARY.COM

PINELLAS COUNTY FL OFF. REC. BK 19632 830 PG

ATTACHMENT "C-24"

I, KENNETH P. BURKE, Clerk of the Circuit Court and Clerk Ex-Officio, Board of County Commissioners, do hereby certify that the above and foregoing is a true and correct copy of the original as it appears in the official files of the Board of County Commissioners of Pinellas County, Florida, Witness my hand on seal of said County Ft. this day of KENNETH P. BUKE, Clerk of the Circuit Court Ex-Officio Clerk of the Board of County Commissioners, Pinellas County, Florida.

COUNTY

.85 CA

4

DI NI

PivellAS COUNTY A/W

wolander Than OLERK CIRCUIT COLFT

78204166

O.R. 4792 PAGE 264

DEC 21 12 36 PM : 78

DRAINAGE EASEMENT

21st day of December THIS INDENTURE, made this

BETWEEN RICHARD E, FEDASH ≥

of the County of Pinellas and State of Florida , part ies of the first part, and PINELLAS COUNTY, a political subdivision of the State of Florida, party of the second part,

WITNESSETH, that the said part ies of the first part, for and in consideration of the sum of One Dollar and other good and valuable considerations to them in hand paid by the said party of the second part, the receipt whereof is hereby acknowledged, do hereby grant and release unto the said party of the second part, a perpetual drainage easement over, under and across the following described property, lying in the County of Pinellas, State of Florida, to wit:

From the west ½ corner of Section 11, Township 30 South, Range 16,1 East, run N 89°43'32" E, 50 feet; thence run S 00°27'02" E, paraffel to and 50 feet east of the west line of the SW½ of said Section 11, a distance of 298.02 feet; thence run N 89°43'32" E, 2,015.54 feet to the Point of Beginning of the centerline of an 80 foot wide drainage easement; thence run N 00°16'28" W, 1,362 feet, MOL, to a point of intersection with the southwesterly right of way line of S.R. 686 (Roosevelt Boulevard) and the terminus of the 80 foot wide drainage easement centerline. easement centerline.



IN WITNESS WHEREOF, the said parties of the first part ha ve hereunto set their hands and seals the day and year first above written.

SIGNED, SEALED AND DELIVERED IN THE PRESENCE OF:

Signature of two witnesses This Document prepared by required by Florida Law

Paul Bumiller 315 Haven St. Clearwater, Fla. 33516

STATE OF FLORIDA.
COUNTY OF PINELLAS

I HEREBY CERTIFY that on this day personally appeared before me, an officer duly authorized to administer oaths and take acknowledgments,

Richard E. Fedash & Recemany Fedash

to me well known and known to me to be the persons described in and who executed the foregoing instrument and who acknowledged before me that they executed the same freely and voluntarily for the purposes therein expressed.

WITNESS my hand and official seal the

, A. D. 1978.

My Commission Expires:

NOTARY PUBLIC STATE OF FLORIDA AT LARGE - MY COMMISSION EXPIRES JAN 31 1980 BONDED THRU GENERAL INS. UNDERWRITERS, day of

LORION N

79045406 DRATHAGE EASEMENT

0.8.4829 page 1018

į.	THIS INDENTURE, made this 2-1 day of MARCH A.D. 1977,
1	BETHEEN RICHARD FEDASH, whose address is
	8198 - 131st Street North, Seminole, Florida 33552 of the County of Pinellas and State of Florida, party of the first part, and PINELLAS COUNTY, a political subdivision of the State of Florida, party of the second part,
entrollistististististististististististististi	WITNESSETH, that the said party of the first part, for and in consideration of the sum of One Dollar and other good and valuable considerations to in hand paid by the said party of the second part, the receipt whereof is hereby acknowledged, does hereby grant and release unto the said party of the second part, a perpetual drainage easement over, under and across the following described property, lying in the County of Pinellas, State of Florida, to wit:
Whether the state of the control of	A 40 foot wide parcel of land in Section 11, Township 30 South, Range 16 East, lying between vacated Roosevelt Boulevard on the north and an 80 foot wide right of way known as "Haul Road Route" or 125th Avenue North. The westerly boundary line of said 40 foot wide parcel being described as follows:
01 CashQ1 40 Rec <u>%a</u> 41 St <u>, 3</u> 42 Sur <u>, 5</u> 43 Int <u></u>	west line of the SWs of said Section 11, to the intersection of the north line of said 80 foot right of way known as Haul Road Route; thence run N 89°43'32" E, 1,630.12 feet along the said north line for a Point of Beginning, and the southerly terminus of the westerly boundary of the 40 foot wide parcel. From the Point of Beginning run N 00°16'28" W, 1,689.10 feet to an intersection with the former southwesterly boundary of vacated 01d Roosevelt Boulevard, and the northerly terminus of the westerly line of the 40 foot wide parcel.
COUNTY COUNTY S 1 3 0 4 0	STATE OF FLORIDA SURTAX SURTAX SURTAX EVIT REVENUE SURTAX EVIT REVENUE EVIT REVENU
	set his hand and seal the day and year first above written.
	SIGNED SEALED AND DELIVERED IN THE PRESENCE OF: Charles telas: 1.5.
A Has	Richard Fedash L.S.
Prepared by: Raul Bumiller (5 flaws: Kiene waster	Signature of two witnesses required by Florida Law MAR 21 4 29 PM 179
Propared Paul Bun 215 Hawas	STATE OF COUNTY OF
~ ⊢	I HEREBY CERTIFY that on this day personally appeared before me, an officer duly authorized to administer oaths and take acknowledgments, Richard Fedash
~ZZ	to me well known and known to me to be the person—described in and who executed the foregoing instrument and $\hbar c$ —acknowledged before me that $\hbar c$ —executed the same freely and voluntarily for the purposes therein expressed.
HOLD AS CO	Withess my hand and official seal the 21/5t day of Warch , A. D. 1979
PINELL	Hy Commission Expires: Commission Expires: Commission Expires
	MI COM STATE OF TICKEN AT UNITY C. SO THE CONTROL OF T

T

0

79100871

O.R. 4870 PAGE 1936

DRAINAGE EASEMENT

, A.D. 1979.

THIS INDENTURE, made this 30th day of May BETWEEN GATEWAY PROPERTIES, a Florida General Partnership whose address is 3198 Vonn Road, Seminole, Florida 33542

of the County of Pinellas and State of Florida , part y first part, and

PINELLAS COUNTY, a political subdivision of the State of Florida, party of the second part,

WITNESSETH, that the said party of the first part, for and in consideration of the sum of One Dollar and other good and valuable considerations to it in hand paid by the said party of the second part, the receipt whereof is hereby acknowledged, do hereby grant and release unto the said party of the second part, a perpetual drainage easement over and across the following described property, lying in the County of Pinellas, State of Florida, to-wit:

The south 4 feet of the north 382 feet of the east 42 feet of the 01 Cash 11 Char west 1,642 feet of the SW4 of Section 11, Township 30 South, Range 40 Rec 4.00 15 15250799 70 0001. 16 East. 20JN79 41 St 30 (CASA) .30 DS 42 Sur 155 (24) For the construction, operation and maintenance of a drainage 55 ST facility in connection with the construction of 125th Avenue .85 CA PINELLAS CO FLORIDA

CLEAR CREGIT GENER *North. FLORIDA 10 45 AH ? 79 IN WITNESS WHEREOF, the said part y of the first part has herehand and seal the day and year first above written. unto set Signed, sealed and delivered GATEWAY PROPERTIES, a Florida in the presence General Partnership L.S.

I HEREBY CERTIFY that on this day personally appeared before me, an officer duly authorized to administer oaths and take acknowledgements,

Richard Fedash

FLORIDA · PINELLAS S

described in and who to me well known and known to me to be the person executed the foregoing instrument and Who acknowledged before me that executed the same freely and voluntarily for the purposes therein expressed.

WITNESS my hand and official seal this 30th day of Met , A.D. 1979

Notary Fubli

My Commission Expires: MY COMMISSION EXPIRES JAN. 31 1980 RONDED THRU GERZELL HIS, UNDERWRITERS.

HOLD FOR: PINELLAS COUNTY R/W SPECIAL ACCOUNT -

STATE OF

COUNTY OF

11.001 30 5

35 7

O.R. 4708 PAGE 608

*								
	Ü	01	Cas	h)1	C	19)	
	40	Rec	_	7,	6	<u> </u>	. Ch	9.
		St			30) .		0
	42	Sur.	_	٠	ک	5	2.50	
	43	Int	-	2002		Mark and		
		Tot		2Ĺ	8.	5,	ns	
							THIC	TND

78090373

HEGORDED CLERK CHECKIT COURT

DRAINAGE EASEMENT

Jun 12 5 03 PM :78

THIS INDENTURE, made this

day of MAY

A.D. 19*78*,

BETWEEN

DONALD R. LE GAULT & MARIETTE LE GAULT his wife


of the County of BROWARD and State of Florida , parties of the first part, and PINELLAS COUNTY, a political subdivision of the State of Florida, party of the second part,

WITNESSETH, that the said parties of the first part, for and in consideration of the sum of One Dollar and other good and valuable considerations to themin hand paid by the said party of the second part, the receipt whereof is hereby acknowledged, do hereby grant and release unto the said party of the second part, a perpetual drainage easement over, under and across the following described property, lying in the County of Pinellas, State of

Lands Described in Schedule Attached hereto and made a part hereof

> 15 15174284 70 COOL. 12JN78 .30 DS 41 .55 ST .ES CA





IN WITNESS WHEREOF, the said parties of the first part have hereunto their hands and seals the day and year first above written.

SIGNED, SEALED AND DELIVERED

IN THE PRESENCE OF

Signature of two witnesses required by Florida Law

STATE OF FLORIDA

COUNTY OF FINELLAS

I HEREBY CERTIFY that on this day personally appeared before me, an officer duly authorized to administer oaths and take acknowledgments, Donald R. Le Gault & Mariette Le Gault, his wife

to me well known and known to me to be the persons described in and who executed the foregoing instrument and they acknowledged before me that they executed the same freely and voluntarily for the purposes therein expressed.

WITNESS my hand and official seal the....

, A. D. 19*2*8

My Commission Expires;

JULY 31,1981

RETURN TO: PINELLAS COUNTY R/W SPECIAL ACCOUNT -

Paul Bumiller 315 Haven Street Clearwater, Florida 33516

Prepared by:



Legal Description

A perpetual easement reserved for drainage and/or utility purposes together A perpetual easement reserved for drainage and/or utility purposes together with ingress and egress for the construction and maintenance of any facilities thereof, located within Lot 23, Pinellas Farms Subdivision, according to plat thereof, as recorded in Plat Book 7, page 4, of the public records of Hillsborough County, Florida, of which Pinellas County was formerly a part of, in the Northeast ½ of the Southwest ½ of the Northwest ½ of Section 30, Township 30 South, Range 16 East, being more particularly described as follows: as follows:

Commencing at the Northwest corner of said Section 30, run S 89⁰ 19' 33" E along the north line thereof, 1394.87 ft. to the Northeast corner of the Northwest ½ of the Northwest ½ of said Section 30; thence \$ 00° 11' 32" E along the east line thereof, 1345.10 ft. to the Northeast corner of the Southwest ½ of said Northwest ½; thence continue \$ 00° 11' 32" E along the east line thereof, 30.00 ft.; thence N 89° 32' 15" W, 15.00 ft. to a point of intersection with the west right-of-way line of 74th Street No. for a Point of Beginning; thence \$ 00° 11' 32" E along said west right-of-way line, 11.00 ft.; thence N 71° 10' 08" W, 34.90 ft. to a point of intersection with the south right-of-way line of 82nd Avenue No.; thence \$ 89° 32' 15" E along said south right-of-way line, 33.00 ft. to the Point of Beginning.

Containing 181.488 sq. ft. M.O.L.

April 28, 1978

.....

O-

10 0

:

Berimining salambar kabak	inania.					
01 Cash\\ 40 Rec	00 30 55		7911612 DRAINAGE EAS	EMENT	O.R. 4882 PAGE 1	144
13 lit exert	The second State of the second	HIS INDENTURE, made	this <u>3/5/</u>	day of Mag	A.D. 197	9
1189	BETHEEN	JOE K. SILVERNAIL	& WILLIAM A. G	EHRAND	•	
v ,	part, and	ounty of Pinellas I PINELLAS COUNTY, a the second part,	and State or political sub	f Florida , pa division of the	orties of the fire State of Florida,	s t
	them in is hereby	ITNESSETH, that the of the sum of One Do hand paid by the sa acknowledged, do nd part, a perpetual described property to wit:	ilar and other id party of the hereby grant a drainage ease:	good and valuab e second part, t and release unto ment over, under	ole considerations the receipt whereof the said party of the said party of the said across the	sid- to
	wes	south 4 feet of the t 550 feet of the SW East.				
, est se	For fac	the construction, (0)	peration and ma construction o	f 125th Avenue No	orth. 14 14251672 72 0001	
BINETTA	STA DOCUM DEPT.OF STA DOCUM STA DEPT.OF STA STA STA DOCUM STA DOCU	(344)(34))			11 79 pg	.30 DS .55 ST .85 CA
	PINICIAS	FLORIDA FLORID	DOCUMENTARY SURTAX	. //	TO F PUBLIC STATE OF PUBLIC ST	ま () () () () () () () () () () () () ()
	II set thei	N WITNESS WHEREOF, t r hands and seals	he said partie s the day and y	s of the first	part have hereunto	
		SEALED AND DELIVERED RESENCE OF:		11		
ر 	Marjur	+ m Handle	Houk)	Joe K. Sil	Illemor	L.S.
l by: niller Street orida 33571		e of two witnesses by Florida Law		William A.	Gehrand	<u></u>
Frepared by: Faul Bumiller 315 Euven Street Clearwater, Florida 335	STATE OF COUNTY OF					
Sag	officer of	HEREBY CERTIFY that duly authorized to a	dminister oath	s and take ackno	wledgments,	
, K 1 − 1 × 1 × 1 × 1 × 1 × 1 × 1 × 1 × 1 ×	the fore	Joe K. Il known and known t going instrument and ely and voluntarily	o me to be the who acknowle	dged before me t	ibed in and who exe that they…executed	cuted the
:FÉ	H	ITHESS my hand and o	fficial seal t	he3	Squared	
250		May, A.	D. 19 <u>71</u> .	1.	40.16.	
SC	Hy Commi	<i>U</i> ssion Expires:		Florence	Public	
VELLA SPECIA	in and in the second of the se	To the of Talls of Ings The Control Talls of Ings The Control Talls of Ings The Control Talls of Ings			The second	
ion =v)						

79118588 DRAINAGE EASEMENT

THIS INDEHTURE, made this 18 1/1 day of July A.D. 19 79,

O.R. 4884 PAGE 1386

GATEWAY PROPERTIES, a Florida General Partnership whose address is 8198 Vonn Road, Seminole, Florida 33542 unty of Pinellas State of Florida , party of the BETWEEN of the County of Pinellas State of Florida , part y of the first part, and PINELLAS COUNTY, a political subdivision of the State of Florida, party of the second part, with office at 315 Court Street, Clearwater, Florida 33516 WITNESSETH, that the said party of the first part, for and in consideration of the sum of One Dollar and other good and valuable considerations to it in hand paid by the said party of the second part, the receipt whereof is hereby acknowledged, does hereby grant and release under and appears party of the second part, a perpetual drainage easement over, under and across the following described property; lying in the County of Pinellas, State of Florida, to wit: 14 14252290 72 0001. 18JL 79 •30 DS 01 (Cash) 11 Chg .55 ST The south 4 feet of the north 382 feet of the east 421 feet 40 Rec : .85 CA of the west 2063 feet of the SW4 of Section 11, Township 30 41 \$1 -30 South, Range 16 East. 42 Sur .53 For the construction, operation and maintenance of a drainage 43 Int > Tot . 85 facility in connection with the construction of 125th Avenue North.
STATE OF FL.
DOCUMENTARY
DEPT. OF REVENUE OF FLORIDA RY STAMP, TAX DOCUMENTARY = SURIAX FLORIDA က 1.0 CEPT. CF PECTRIS 3011879 . ≣ JUL18'79 \ L) IN WITNESS WHEREOF, the party of the first part has caused these presents to be duly executed in its name by its remains to be herete affixed, attested by its Secretary, the date first above written. A Florida Signed, sealed and delivered in the presence of: General Delitners GATEWAY PROPERTIES General Partne EINTERNA Attest
Hand William
CLERK CIRCUIT GOURT Secretary (Corporate Seal) STATE OF FLORIDIA COUNTY OF PINELLAS Jul 18 12 11 PH '79 Before me, the undersigned authority, this day personally appeared RICHARD FEJIASH to me well known and known to me to be the individuals described in and who executed the foregoing instrument as <u>Teneral Perhar</u> President and who executed the roregoing instrument as <u>Teneral Perhar</u> President and Secretary, respectively of the <u>Corporation</u> named in the foregoing instrument, and they severally acknowledged to and before me that the executed said instrument on behalf of and in the name of said instrument as seen affixed Secretary, respectively to-said instrument is the corporate seal of said-corporation and that it was affixed thereto by due and regular corporate authority, that they are duly authorized by said corporation to execute said instrument and that said instrument is the free act and deed of said corporation for the purpose therein expressed. IN WITNESS WHEREOF I have hereunto set my hand and affixed my official , A.D. 19*79*, day of July seal this My Commission Expires alliminitution, Notary Public in and for the NEDDEU. County and State aforesaid. PIOTARY PUBLIC STATE OF FLORIDA AT LARGE MY COMMISSION EXPIRES JAN . 31 1980 BOTIDED THRU GENERAL INS. UNDERWRITERS.

Ö œ

01 Cash 11 40 Rec 41 St 30 42 Sur	•	DRATHAGE EASEHENT	O.R. 4887 PAGE	267
43 Int	THIS INDENTURE, made t	his 13th day of	JULY A.D. 197	79,
Tet EV	BETWEEN R. P. SCHERER CORPOR Post Office Drawer 1441, St. of the County of Pinellas first part, and PINELLAS CO Florida, party of the secon	Petersburg, Florida 33731 State of Florida UNTY, a political subdivisio	n, whose mailing address	
	consideration of the sum of	by the said party of the so ged, does hereby grant and n perpetual drainage easement	and valuable consider econd part, the recei release unto the said t over, under and acr	ipt 1 1055
	The south 4 feet of the west 2,150 feet of the S 16 East.	north 298 feet of the east 5 N¼ of Section 11, Township 3	018048857Raage0 0001. 41	•30 DS
	Containing 2,030 sq. fee	t, N.O.L.	42	.55 S1 .85 C/
<u>.</u>	For the construction, op facility as part of (the	eration and maintenance of a construction of 125th Avenue	drainage North.	•
- 26 to =	IN WITNESS WHEREOF, the to be duly executed in its recorporate seal to be hereto the date first above written	party of the first part hame by its Vice Praffixed, attested by its As	esident, and its	
	Signed, sealed and delivered in the presence of:	I (R.P. SCHE	RER CORPORATION	
	marian & Smith	By St. A. Y	Union President	
C C	Marlen A. Foerste	Attest	Asst. Secretary	
90.	(Comporate Seal)	JUL 24 12 56 PH '79	<u></u>	•
	COUNTY OF Oakland			
	William A. Kaeper	ned authority, this day per	, and	
Prepared by: Paul Bumiller 115 Haven Street water, Forton 33316	to me to be the individuals instrument as Vice of the Corporation named in acknowledged to and before mand in the name of said corp to said instrument is the coaffixed thereto by due and mauthorized by said corporation ment is the free act and decomposition.	President and Assistant to the foregoing instrument, the that executed said poration as such officers, to provate seal of said corporegular corporate authority, ton to execute said instruments.	Secretary, respect and they severally instrument on behalf that the seal affixed ation and that it wathat they are duly	of l
Prep Paul 15 Ee	IN WITHESS WHEREOF I has seal this 13th	ive hereunto set my hand and day of July		

Marian & Anith Hotary Public in and for the County and State aforesaid.

O, (Notarial Seal)

My Commission Lapine Summ

Notary Public, Ocklord County, Mich.
My Commission Expires on July 22, 1931

HOLD FOR: PINELLAS COUNTY R/W SPECIAL ACCOUNT --

DRAINAGE EASEMENT 79124552

O.R. 4889 PAGE

57

THIS INDENTURE, made this_

16th day of July

A.D. 1979

meg

BETNEEN SPERRY RAND CORPORATION, A Delaware corporation, whose mailing address is, /o Sperry Microwave Division, 13133 - 34th Street North, Clearwater, Florida 33520 of the County of Pinellas State of Florida , party of the first part, and PINELLAS COUNTY, a political subdivision of the State of Florida, with offices at 315 Court Street, Clearwater, Florida 33516 party of the second part.

MITNESSETH, that the said party of the first part, for and in consideration of the sum of One Dollar and other good and valuable considerations to it in hand paid by the said party of the second part, the receipt whereof is hereby acknowledged, does hereby grant and release unto the said party of the second part, a perpetual drainage casement over, under and across the following described property; lying in the County of Pinellas, State of Florida, to wit:

The south 4 feet of the north 298 feet of the east 1580 feet of the west 1630 feet of the SW4 of Section 11, Township 30 South, Range 16 East; being the south 4 feet of a parcel of land in the west one half of said Section 11, conveyed to SPERRY RAND CORPORATION by Clerk's Instrument No. 75154146, dated November 25, 1975, and recorded in 0.R. No. 4352, page 1688, Official Records of Pinellas County, Florida.



IN WITNESS WHEREOF, the party of the first part has caused these presents to be duly executed in its name by its vice President & Treasurer, and its corporate seal to be hereto affixed, attested by its Assistant Secretary, the date first above written.

Signed, sealed and delivered SPERRY RAND CORPORA in the presence of: résident & Treasurer anald Attest PINELLA F JO. F. URIGA ltsassistan@ecretary Almat T Jacobac CLERK GIROUIT SOURT (Corporate Seal) /15)15258646 70 noni. 41 .30 DS STATE COF .55 ST NEW YORK Jul 27 . 1 03 PH 179 COUNTY OF NEW YORK .85 CA

Before me, the undersigned authority, this day personally appeared
R. R. BROWN , and

R. C. ANDERSON to me well known and known to me to be the individuals described in and who executed the foregoing instrument as vice President & Treasurer and Asst. Secretary, respectively, of the Corporation named in the foregoing instrument, and they severally acknowledged to and before me that they executed said instrument on behalf of and in the name of said corporation as such officers, that the seal affixed to said instrument is the corporate seal of said corporation and that it was affixed thereto by due and regular corporate authority, that they are duly authorized by said corporation to execute said instrument and that said instrument is the free act and deed of said corporation.

IN WITNESS WHEREOF I have hereunto set my hand and affixed my official seal this _______, A.D. 1979 .

My Commission Repires

(Notarial Seat)

Rotary Public in and for the County and State aforesaid.

JUNE CORDON, Notary Public State of Now York No. 41 5599267 Qualified in Quiens County Cert. Fred in New York County Cornelision Digities March 30, 1980

Frepared by:
Faul Burniller
#16 Kaven Street
(!innrwater, Florida 33516

HOLD FOR: PINELLAS COUNTY R/W SPECIAL ACCOUNT

O.R. 3810 PAGE 227

DRAINAGE EASEMENT

THIS INDENTURE, made this $12^{\frac{1}{12}}$ day of May

, A.D. 1972,

BETWEEN KIETH D. WHITE and ELEANOR A. WHITE, his wife

of the County of Pinellas and State of Florida , parties of the first part, and PINELLAS COUNTY, a political subdivision of the State of Florida, party of the second part,

WITNESSETH, that the said part ies of the first part, for and in consideration of the sum of One Dollar and other good and valuable considerations to themin hand paid by the said party of the second part, the receipt whereof is hereby acknowledged, do hereby grant and release unto the said party of the second part, a perpetual drainage easement over and across the following described property, lying in the County of Pinellas, State of Florida, to wit:

The West 15 feet of Lot 14, Pinellas Farms Subdivision, in the Northeast quarter (NE%) of Section 17, Township 30 South, Range 16 East, as recorded in Plat Book 7, Pages 4 and 5, Hillsborough County, Florida, of which Pinellas County was formerly a part.

For construction, operation, and maintenance of a drainage facility.

L.S.

L.S.

STATE OF FLORIDA STAMP IA STAM DOCUMENTARY SURTAX FLORIDA JUN 13'72

IN WITNESS WHEREOF, the said parties of the first part have hereunto settheir hand and seal the day and year first above written.

Signed, sealed and delivered

in, the presence of:

PINELLAS CO. FLORIDA

wel Mullendone CLERK CIRCUIT COURT

JUN 13 12 36 PH '72

STATE OF COUNTY OF

I HEREBY CERTIFY that on this day personally appeared before me, an officer duly authorized to administer oaths and take acknowledgements,

KIETH D. WHITE and ELEANOR A. WHITE, his wife to me well known and known to me to be the persons described in and who executed the foregoing instrument and they acknowledged before me that they executed the same freely and voluntarily for the purposes therein expressed.

WITNESS my hand and official seal this \mathbb{A}/\mathcal{A}

, A.D. 1972 .

My Commission Expires:

Notary Public, State of Florida at Large My Commission Expires OCT. 9, 1972

PINELLAS COUNTY R/W

Notary Public

SPECIAL ACCOUNT WILL CALL

INST # 96-236884 AUG 29, 1996 10:05AM

4014

DRAINAGE AND UTILITY EASEMENT

THIS INDENTURE made this 26 day of August ,A.D. 1996 BETWEEN HARDY HUNTLEY and JANET HUNTLEY, 7501 82nd Avenue North, Pinellas Park, of the County of Pinellas and State of Florida, parties of the first part, and PINELLAS COUNTY, a political subdivision of the State of Florida, ATTN: Engineering - Right of Way Division, with offices located at 440 Court Street, Clearwater, Florida 34616, party of the second part,

WITNESSETH, that the said parties of the first part, for and in consideration of the sum of One Dollar and other good and valuable considerations to them in hand paid by the said party of the second part, the receipt whereof is hereby acknowledged, do hereby grant and release unto the said party of the second part, a perpetual drainage and utility easement over and across the following described property, together with reasonable access thereto for necessary construction or maintenance, lying in the County of Pinellas, State of Florida, to wit: Parcel P 001

Lands described in legal description attached hereto and by this reference made a part hereof.

APRT OF LAND EXCHANGE, PROPERTY UNDER THREAT OF CONDEMNATION

Signed, sealed and delivered in the presence of:

My Commission Expires: /12-28-95

IN WITNESS WHEREOF, the said parties of the first part have hereunto set their hand and seal the day and year first above written.

Hunder H. Hundler L.S.
Witness - Print Name: JOHN A. SHICKLICZ HARDY HUNTLEY
(X)auce S. Filliser:
Witness Print Name: BAYLE S Petterson
Sant Harley L.S.
Witness - Print Name: JOHN A - SKICKURZ JANET HUNTLEY
/ Dayle of Titlerson
Witness Print Name: BAYLE S. KETTERSON
(Signatures of two witnesses required by Florida Law)
STATE OF FLORIDA
COUNTY OF PINELLAS
1996 by
The foregoing instrument was acknowledged before me this 26th day of August, 1996 by
HARDY HINTLEY and JANET HUNTLEY, who are personally known to me or who have
produced Florida Driver's License as identification and who did (did not) take an oath.
GAYLE S. PETTERSON MY COMMISSION & CC 412734
NOTARY
NOTARY Bonded Thru Notary Public Underwriters Print Name: GAYLE 5. FETTERSON

COMMISSION NUMBER: CL 412734

DJD/baw pwrwdjdj/96del/41

PINELLAS COUNTY FLA. OFF.REC.BK 9448 PG 120



PINELLAS COUNTY PUBLIC WORKS LAND SURVEY DIVISION 22211 U.S. HIGHWAY 19 N. CLEARWATER, FLORIDA 34625-2347

SECTION(S) 30, TOWNSHIP 30 SOUTH, RANGE 16 EAST

Additions or deletions by other than the Professional Land Surveyor in responsible charge is prohibited. Land Description is invalid without signature and/or embossed seal of the Professional Land Surveyor



The West 30 ft. of the Southeast 1/4 of the Northwest 1/4 of the Northwest 1/4 of Section 30, Township 30 South, Range 16 East, Pinellas County, Florida

AND ALSO

The East 25 ft. of the Southwest 1/4 of the Northwest 1/4 of the Northwest 1/4 of Section 30, Township 30 South, Range 16 East, Pinellas County, Florida.

	•
JULATED BY:	The above Sketch and or Land Description was prepared under my supervision and is true and correct to the best of my knowledge and belief.
CKED BY:	By: Pnellas County Public Works
C.N.	DATE 11/15/95
349	CHARLES R. NORWOOD, LAND SURVEYOR CERTIFICATE NUMBER: 3914 STATE OF FLORIDA. PHONE # (813) 464-8904
-	

STATE OF CORTON STATE

SEAL

XHIBIT

HEET 1 OF 1

Parcel No.: P001

DRAINAGE AND UTILITY EASEMENT

ON.

00

N



Te. 4517 22189

STATE OF FLORIDA
BOARD OF TRUSTEES OF THE INTERNAL IMPROVEMENT TRUST FUND

EASEMENT

No. 25710

THIS INDENTURE, Made and entered into this 6th day of January, A. D. 1977, between BOARD OF TRUSTEES OF THE INTERNAL IMPROVEMENT TRUST FUND of the State of Florida, acting pursuant to its authority set forth in Section 253.03, Florida Statutes, party of the first part, Grantor herein, and PINELLAS COUNTY, a political subdivision of the State of Florida, party of the second part, Grantee herein,

WHEREAS, Grantor is the owner of the hereinafter described premises, constituting property used and possessed by the State of Florida Department of Highway Safety and Motor Vehicles, which agency has agreed to the proposed use of this land under this instrument, and

WHEREAS, Grantee has requested Grantor to grant an easement for road right of way across the following described land in Pinellas County, Florida, to-wit:

All of the East 15 Ft. of the South 639.53 Ft. of Farm D, Block 14, Pinellas Farms as recorded in Plat Book 7, Pages 4 and 5 Hillsborough County of which Pinellas was formerly a part. Also described as the West 15 Ft. of the East 30 Ft. of the South 639.53 Ft. of the Southeast 1/4 of the Southeast 1/4 of the Northeast 1/4 of Section 31, Township 30 South, Range 16 East, Pinellas County, Florida.

And.

All of the South 35 Ft. of Farm D, Block 14, Pinellas Farms as recorded in Plat Book 7, Pages 4 and 5, Hillsborough County of Which Pinellas was formerly a Part. Also described as the North 35 Ft. of the South 50 Ft. of the Southeast 1/4 of the Southwest 1/4 of the Northeast 1/4 of Section 31, Township 30 South, Range 16 East, Pinellas County, Florida.


NOW, THEREFORE, THIS INDENTURE WITNESSETH:

That the Grantor, for and in consideration of the sum of One Dollar (\$1.00) and other good and valuable consideration to it in hand paid by the Grantee, the receipt whereof is hereby

LEGAL DESCRIPTION APPROVED AND AND THIS INSTRUMENT WAS PREPARED BY JAMES T. WILLIAMS ELLIOT BUILDING TALLAHASSEE, FLORIDA 32304

RETURN TO: PINELLAS COUNTY R/W SPECIAL ACCOUNT - THE EASTERLY 15', LESS THE SOUTHERLY 35' THEREOF

PINELLAS DE FIGURA CLERK CIRCUIT COURT



Page 2

T.R. 4517 PAGE 2190

acknowledged, has granted, and by these presents does grant unto the Grantee, an easement for road right of way purposes only across the above described land.

By acceptance of this easement, Grantee hereby covenants and agrees to investigate all claims of every nature at its own expense, and to indemnify, protect, defend, hold and save harmless the Board of Trustees of the Internal Improvement Trust Fund of the State of Florida and the State of Florida from any and all claims, actions, lawsuits and demands of any kind or nature arising out of this agreement.

This easement is effective, subject, however, to the automatic reversion to the Grantor of all lands described herein and the cessation and termination of this easement when, in the opinion of the Grantor, said lands are not utilized for the purposes outlined in this easement; and any costs or expenses arising out of the implementation of this clause shall be borne completely, wholly and entirely by the Grantee.

The recordation of this instrument shall constitute acceptance of the aforementioned conditions preservations, reversions and covenants.

IN TESTIMONY WHEREOF, the Trustees, for and on behalf of the Board of Trustees of the Internal Improvement Trust Fund of the State of Florida have hereunto subscribed their names and have caused the official seal of said Board of Trustees of the Internal Improvement Trust Fund of the State of Florida to be hereunto affixed, in the City of Tallahassee, Florida, on the day and year first above written.

(SEAL)
BOARD OF TRUSTEES
OF THE INTERNAL
IMPROVEMENT TRUST
FUND OF THE STATE
OF FLORIDA

Governor

Allu d.

Attorney General

6 I 2

ATTACHMENT "C-35"

No. 25710

Page 3

TOTR. 4517 PAGE 2191

Comptroller

Sill Sunter

Tresurer

Complissioner of Education

Acute Conner

Conner of Arriculture

As and Constituting the Board of Trustees of the Internal Improvement Trust Fund of the State of Florida

APPROVED:

STATE OF FLORIDA DEPARTMENT OF HIGHWAY SAFETY AND MOTOR VEHICLES

Executive Director

A COS.

6 7 2