KEN BURKE, CLERK OF COURT AND COMPTROLLER PINELLAS COUNTY, FL INST# 2019366454 11/14/2019 09:31 AM OFF REC BK: 20770 PG: 1847-1852 DocType:GOV

| RESOLUTION NO. | 19-89 |
|----------------|-------|
|----------------|-------|

A RESOLUTION OF THE BOARD OF COUNTY COMMISSIONERS OF PINELLAS COUNTY, FLORIDA; VACATING A PORTION OF A 7.5 FOOT SEWER EASEMENT, AS RECORDED IN OFFICIAL RECORDS BOOK 6329, PAGE 1769, AND A PORTION OF A 10 FOOT PLATTED DRAINAGE EASEMENT, LYING IN LOT 5, WINDWARD TRACE SUBDIVISION, PLAT BOOK 135, PAGE 23, LYING IN SECTION 2-28-15, PINELLAS COUNTY, FLORIDA; PROVIDING FOR AN EFFECTIVE DATE.

WHEREAS, Kevin D. Valliere and Suzanne N. Valliere (the Petitioners) have petitioned this Board of County Commissioners to vacate the following described property:

Lands described in the legal description attached hereto as Exhibit "A" and by this reference made a part hereof; and

WHEREAS, the Petitioners have shown that they own the underlying portion of the plat sought to be vacated and that all state and county taxes on said property have been paid; and

WHEREAS, the Petitioners have shown that the vacation of such portions of the plat will not affect the ownership or right of convenient access of persons owning other parts of the subdivision; and

WHEREAS, the Petitioners' affidavit has been received by the Board of County Commissioners.

NOW THEREFORE, BE IT RESOLVED by the Board of County Commissioners of Pinellas County, Florida that the above described property and plat as further referenced in Exhibit "A" be hereby vacated, insofar as this Board of County Commissioners has the authority to do so, pursuant to §177.101, Florida Statutes.

NOW BE IT FURTHER RESOLVED that this Board of County Commissioners shall adopt this Resolution with authorization for the Clerk to record in the Public Records of Pinellas County, Florida.

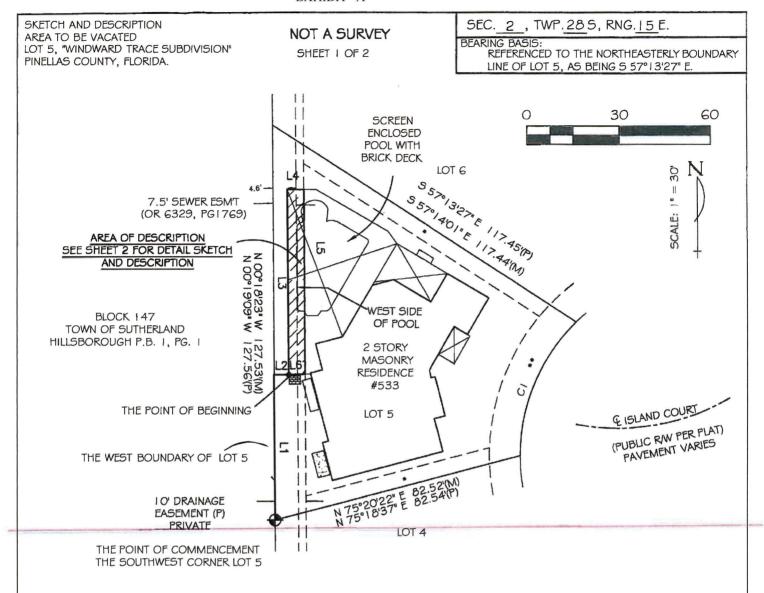
EFFECTIVE DATE: This Resolution shall become effective upon adoption as provided by law.

| In a regular | r meeting duly a | ssembled on the | e <u>12th</u> | _ day of | November | , 2019, |
|-------------------|------------------|-------------------|---------------|-------------|--------------------|-----------|
| Commissioner | Gerard | offered the | foregoin | g Resolutio | n and moved its | adoption, |
| which was seconde | ed by Commissi | oner Lo | ng | _, and upor | n roll call the vo | te was: |
| AYES: Se | el, Gerard, Egge | ers, Justice, Lor | ng, Peters | s, and Welc | h. | |
| | , , , , , | | O, | | | |
| NAYS: No | one. | | | | | |
| Absent and | l not voting: No | ne. | | | | |

APPROVED AS TO FORM

By:


Office of the County Attorney



| MEASURED | | | | | | | | |
|----------|-----------|------------|--------------|---------------|-------------|--|--|--|
| CURVE | RADIUS | ARC LENGTH | CHORD LENGTH | CHORD BEARING | DELTA ANGLE | | | |
| CI | 60.00'(M) | 48.06'(M) | 46.78'(M) | 5 22°56'42" W | 45°53'24" | | | |
| PLAT | | | | | | | | |
| CURVE | RADIUS | ARC LENGTH | CHORD LENGTH | CHORD BEARING | DELTA ANGLE | | | |
| CI | 60.00'(M) | 48.00'(M) | 46.73'(M) | 5 22°55'04" W | 45°50'27" | | | |

LEGEND:

(C)= CALCULATED DATA, (D)= DEED DATA, (M)= MEASURED DATA, (P)= PLAT DATA, &= CENTERLINE, A/C= AIR CONDITIONER, ALUM= ALUMINUM, APU= APPARENT PHYSICAL USE, B/C= BACK OF CURB, C/C= CONCRETE COLUMN, C/S= CONCRETE SLAB, CH= CHORD, CHB= CHORD BEARING, CLF= CHAIN LINK FENCE, CONC= CONCRETE, COV= COVERED, E/P= EDGE OF, PAVEMENT. ESM'T= EASEMENT, F/C= FENCE CORNER, FCM= FOUND CONCRETE MONUMENT, FIP= FOUND IRON PIPE, FIR= FOUND IRON ROD, FNED= FOUND NAIL & DISK, FPP= FOUND PINCHED PIPE, LFE= LOWEST FLOOR ELEVATION, M/F= METAL FENCE, MAS.= MASONRY, OR= DFFICIAL RECORD BOOK, PB= PLAT BOOK, PCP= PERMANENT CONTROL POINT, PRM= PERMANENT REFERENCE MONUMENT, RW= RIGHT OF WAY, R= RADIUS, SIR=SET 1/2" IRON ROD & CAP NO. 4493, SN&D= SET NAIL & DISK, TBM= TEMPORARY BENCHMARK, U/P= UTILITY POLE, W/F= WOOD FENCE, V/F= VINYL FENCE



SKETCH AND DESCRIPTION AREA TO BE VACATED LOT 5, "WINDWARD TRACE SUBDIVISION" PINELLAS COUNTY, FLORIDA.

NOT A SURVEY

SHEET 2 OF 2

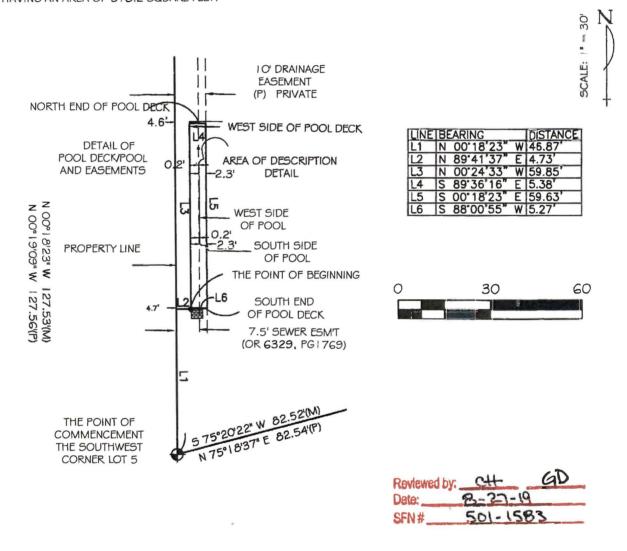
SEC. 2 , TWP. 28 S, RNG. 15 E.

BEARING BASIS

REFERENCED TO THE NORTHEASTERLY BOUNDARY LINE OF LOT 5, AS BEING S 57°13'27" E.

DESCRIPTION:

A PORTION OF LOT 5, "WINDWARD TRACE SUBDIVISION", AS RECORDED IN PLAT BOOK 135, PAGE 23, OF THE PUBLIC RECORDS OF PINELLAS COUNTY, FLORIDA) BEING MORE PARTICULARLY DESCRIBED AS FOLLOWS; COMMENCE AT THE SOUTHWEST CORNER OF LOT 5. THENCE N 00° I 8'23" W ALONG THE WEST BOUNDARY OF LOT 5, A DISTANCE OF 46.87'; THENCE LEAVING THE WEST BOUNDARY N 89°41'37" E A DISTANCE OF 4.73' TO THE POINT OF BEGINNING; THENCE N 00°24'33" W W A DISTANCE OF 59.85'; THENCE S 89°36'16" E A DISTANCE OF 5.38'; THENCE S 00° I 8'23" E A DISTANCE OF 59.63'; THENCE S 88°00'55" W A DISTANCE OF 5.27'; TO THE POINT OF BEGINNING, HAVING AN AREA OF 318.2 SQUARE FEET.



(C)= CALCULATED DATA, (D)= DEED DATA, (M)= MEASURED DATA, (P)= PLAT DATA, €= CENTERLINE, A/C= AIR CONDITIONER, ALUM= ALUMINUM, APU= APPARENT PHYSICAL USE, B/C= BACK OF CURB, C/C= CONCRETE COLUMN, C/S= CONCRETE SLAB, CH= CHORD, CHB= CHORD BEARING, CLF= CHAIN LINK FENCE, CONC= CONCRETE, COV= COVERED, E/P= EDGE OF PAVEMENT, ESMIT= EASEMENT, F/C= FENCE CORNER, FCM= FOUND CONCRETE MONUMENT, FIP= FOUND IRON PIPE, FIR= FOUND IRON ROD. FN#D= FOUND MAIL # DISK, FPP= FOUND PINCHED PIPE, LFE = LOWEST FLOOR ELEVATION, M/F = METAL FENCE, MAS. = MASONRY, OR = OFFICIAL RECORD BOCK, PB = PLAT BOOK, PCP= PERMANENT CONTROL POINT, PRM= PERMANENT REFERENCE MONUMENT, RW= RIGHT, OF WAY, R= RADIUS, SIR=SET 1/2" IRON ROD & CAP No. 4493, SN&D= SET NAIL & DISK, TBM= TEMPORARY BENCHMARK, U/P= UTILITY POLE, W/F= WOOD, FENCE, W/F= VINYL FENCE



Revisions:

JOHN R. BEACH & ASSOCIATES, INC. **SURVEYORS AND MAPPERS** 911 WEST ST. PETERSBURG DRIVE

OLDSMAR, FLORIDA 34677 (813) 854-1276 FAX (813) 855-8370 Drawn By: CWC Checked By: **JRB** Scale.

1"=30

I HEREBY CERTIFY (THAT THIS SURVEY WAS MADE UNDER MY RESPONSIBLE, CHARGE AND MEETS THE APPLICABLE STANDARDS OF FRACTICE FOR SURVEYS AS SET FORTH BY THE FLORIDA BOARD OF LAND SURVEYORS IN CHAPTER 5J-17.051 THROUGH 51-17.053, FLORIDA ADMINISTRATIVE CODE, PURSUANT TO SECTION 472 027 FLORIDA STATE STATUTES.

SHEET 2 OF 2

DATE:

68/22/2010

R. BEACH ... JOHN FLORIDA REG. LAND SURVEYOR No. 2984

DATE

LB#4493

astertois

S:\Mortgage Surveys\36640\36640S&L080519.dwg, 8/22/2019 6:30:43 AM, \\BEACHDRAFTING7\HP \Ll300-400 color M351-M451

Serial Number 19-05984N



Published Weekly Clearwater, Pinellas County, Florida

COUNTY OF PINELLAS

STATE OF FLORIDA

Before the undersigned authority personally appeared Kelly Martin who on oath says that he/she is Publisher's Representative of the Business Observer a weekly newspaper published at Clearwater, Pinellas County, Florida; that the attached copy of advertisement,

being a Notice of Public Hearing

in the matter of Hearing on November 12, 2019; petition of Kevin D Valliere

in the Court, was published in said newspaper in the

issues of 11/1/2019, 11/8/2019

Affiant further says that the said Business Observer is a newspaper published at Clearwater, Pinellas County, Florida, and that said newspaper has heretofore been continuously published and has been entered as periodicals matter at the Post Office in Clearwater in said Pinellas County, Florida, for a period of one year next preceding the first publication of the attached copy of advertisement; and affiant further says that he/she has neither paid nor promised any person, firm or corporation any discount, rebate, commission or refund for the purpose of securing this advertisement for publication in said newspaper.

*This Notice was placed on the newspaper's website and floridapublicnotices.com on the same day the notice appeared in the newspaper.

Kelly Martin

Sworn to and subscribed before me this

8th day of November, 2019 A.D.

by Kelly Mart who is personally known to me.

> Notary Public, State of Florida (SEAL)



NOTICE OF PUBLIC HEARING

Notice is hereby given that on November 12th, 2019, beginning at 9:30 A.M. public hearing will be held by the Board of County Commissioners in the Coun Commission Assembly Room, Fifth Floor, Pinellas County Courthouse, 315 Co Street, Clearwater, Florida, 33756, to consider the petition of Kevin D. Valliere a Suzanne N. Valliere, to vacate, abandon and/or close the following:

A portion of a 7.5-foot Sewer Easement, as recorded in Official Records Book 6329, Page 1769, and a portion of a 10-foot platted Drainage Easement, lying in Lot 5 (533 Island Court), Windward Trace Subdivision, Plat Book 135, Page 23, lying in Section 2, Township 28, Range 15, Pinellas County, Florida.

Persons are advised that, if they decide to appeal any decision made at this meetin hearing, they will need to ensure that a verbatim record of the proceedings is mad which record includes the testimony and evidence upon which the appeal is to i

IF YOU ARE A PERSON WITH A DISABILITY WHO NEEDS AN ACCOMMODATION IN ORDER TO PARTICIPATE IN THIS PROCEEDING YOUR ARE ENTITLED, AT NO COST TO YOU, TO THE PROVISION O CERTAIN ASSISTANCE. WITHIN TWO (2) WORKING DAYS OF YOU RECEIPT OF THIS NOTICE, PLEASE CONTACT THE OFFICE OF HUMAN RIGHTS, 400 SOUTH FORT HARRISON AVENUE, SUITE 500, CLEARWATER FLORIDA 33756, (727) 464-4880 (VOICE), (727) 464-4062 (TDD).

> KEN BURKE, CLERK TO THE BOARD OF COUNTY COMMISSIONERS By: Norman D. Loy, Deputy Clerk

November 1, 8, 2019

19-059841



I, KENNETH P. BURKE, Clerk of the Circuit Court and Clerk Ex-Officio, Board of County Commissioners, do hereby certify that the above and foregoing is a true and correct copy of the original as it appears in the official files of the Board of County Commissioners of Pinellas County, Florida, Winess my hand and saal of said County Fl. this day of A.D. 20 KEMPI'H P. BURKE, Clerk of the Circuit Court Ex-Officio, Clerk of the Board of County Commissioners. Pinellas County, Florida

0