Tampa Bay Times Published Daily

STATE OF FLORIDA **COUNTY OF Pinellas**

Before the unersigned authority personally appeared Deirdre Almeida who on oath says that he/she is Legal Advertising Representative of the Tampa Bay Times a daily newspsper printed in St. Petersburg, in Pinellas County, Florida; that the attached copy of adertisment, being a Legal Notice in the matter RE: Amendments was published in Tampa Bay Times: 11/1/19 in said newspaper in the issues of Tampa Bay Times\Local B\Pinellas

Affiant further says the said Tampa Bay Times is a newspaper published in Pinellas County, Florida and that the said newspaper has heretofore been continuously published in said Pinellas County, Florida each day and has been entered as a second class mail mater at the post office in said Pinellas County, Florida for a period of one year next preceding the first publication of the attached copy of advertisement, and affiant further says that he/she neither paid not promised any person, firm or corporation any discount, rebate, commission or refund for the purpose of securing this advertisement for publication in the said newspaper.

Signature Affiant

Sworn to and subscribed before me this .11/01/2019

Signature of Notary Public

Personally known

or produced identification

Type of identification produced



PROPOSED AMENDMENTS TO THE PINELLAS COUNTY FUT LAND USE MAP, ZONING AT

The Pinellas County Board of County Commissioners proposes to adopt the following Ordinances and Resolutions amending the Pinellas County Future Land Use Map, Zoning Atlas and on the establishment of a Development Master Plan. A public hearing on the Ordinances and Resolutions will be held on **Tuesday, November 12, 2019** at **9:30 a.m.** in the County Commission Assembly Room, Fifth Floor, Pinellas County Courthouse, 315 Court Street, Clearwater, Florida

Interested parties may appear at the hearing and be heard regarding the proposed Ordinances and Resolutions:

PROPOSED ORDINANCES AND RESOLUTIONS AMENDING THE FUTURE LAND USE MAP, ZONING ATLAS, AND THE ESTABLISHMENT OF A DEVELOPMENT MASTER PLAN:

(Q) Z-17-10-19

 $}_{SS}$

A Resolution changing the Zoning classification of approximately 4.02 acres located at the northwest corner of Tampa Road and Riviere Road in Palm Harbor; page 585 of the Zoning Atlas, as being in Section 07, Township 28, Range 16; from R-A, Residential Agriculture & R-R, Rural Residential to LI, Limited Institutional; upon application of Donald E. Hess, Pauline D. Hess, Stephen T. Hess and Michael A. Hess through Atef A. Hanna, Representative.

LU/DMP-18-10-19

LOVIMM*-16-10-19

A Resolution to approve the establishment of a Development Master Plan on an RPD zoned property containing approximately 9.45 acres located at the southwest corner of Belicher Road and Alderman Road in Palm Harbor, Page 72 of the Zoning Atlas, as being in Section 36, Township 27, Range 15; upon application of Rylor Morrison of Florida Inc. through Trent Stevenson and Isabelle Albert, Level Up and Genesis Halff, Representatives,

An Ordinance amending the Future Land Use Map of Pinelias County, Florida by changing the Land Use designation of approximately 9.45 acres located at the southwest corner of Belcher Road and Alderman Road in Palm Harbor located in Section 36, Township 27, Range 15; from Residential Suburban & Transportation/Utility Overlay; and providing an effective date;

(Q) Z/LU-19-10-19
A Resolution changing the Zoning classification of approximately 0.93 acre located at the southwest corner of Afternate U.S. Highway 19 North (Pinellas Avenue) and Wood Dove Avenue in unincorporated Tarpon Springs; page 1 of the Zoning Atlas, as being in Section 01, Township 27, Range 15; from RM, Multiple-Family Residential to C-1, Neighborhood Commercial; upon application of P & P Tampa Property LLC through Housh Ghovaee,

An Ordinance amending the Future Land Use Map of Pinelias County, Florida by changing the Land Use designation of approximately 0.93 acre located at the southwest corner of Alternate U.S. Highway 19 North (Pinellas Avenue) and Wood Dove Avenue in unincorporated Tarpon Springs located in Section 01, Township 27, Range 15; from Residential Low Medium to Commercial General; and providing an effective date.

(Q) Z/LU-21-10-19

(A) 2LU-21-10-19
A Resolution changing the Zoning classification of approximately 4.55 acres located on the south side of Anclote Road, 203 feet southeast of Wacassassa Street in unincorporated Tarpon Springs; page 3 of the Zoning Atlas, as being in Section 02, Township 27, Range 15; from R-E, Residential Estate, R-A, Residential Agriculture & R-4, One, Two & Three Family Residential to CR, Commercial Recreation; upon application of Hickory Point Land LLC through Craig Taraszki, Esquire, Johnson, Pope, Bokor, Ruppel & Burns LLP, Representative,

An Ordinance amending the Future Land Use Map of Pinellas County, Florida by changing the Land Use designation of approximately 4.55 acres located on the south side of Anclote Road, 203 feet southeast of Wacassassa Street in unincorporated Tarpon Springs located in Section 02, Township 27, Range 15; from Portical Company of Portical County of Portical C Residential Low to Commercial Recreation; and providing an effective date.

A Resolution changing the Zoning classification of approximately 0.22 acre located on the west side of Alternate U.S. Highway 19 North, 180 feet north of Crystal Beach Avenue in Crystal Beach (a portion of both parcels 55/27/15/00000/310/0100 and 35/27/15/19872/081/0150); page 70 of the Zoning Atlas, as being in Section 35, Township 27, Range 15; from RM, Multi-Family Residential to C-2, General Commercial & Services; upon application of Alderman Crossings LLC through Gary A. Boucher PE, Ozona Engineering Inc.

An Ordinance amending the Future Land Use Map of Pinellas County, Florida by changing the Land Use designation of approximately 0.22 acre located on the west side of Alternate U.S. Highway 19 North, 180 feet north of Crystal Beach Avenue in Crystal Beach located in Section 35, Township 27, Range 15; from Residential Urban to Commercial General; and providing an effective date.

In review of the Ordinances and Resolutions above, there may be modifications that arise at the public hearing and/or with other responsible parties.

Any written arguments, evidence, explanations, studies, reports, petitions or other documentation that an applicant, proponent or opponent wishes to be provided to the Board of County Commissioners for their consideration in support of, or in opposition to, any of the applications proposed above should be submitted to the attention of the Pinellas County Zoning Manager, 440 Court Street, Fourth Floor, Clearwater, Florida 33756. Materials must be submitted at least one week (7 days) in advance of the advertised hearing. Hard copy written comments must be submitted on 8½ × 11-inch paper.

The proposed Ordinances and Resolutions amending the Future Land Use Map, Zoning Atlas and on the establishment

of a Development Master Plan can be inspected by the public in the Pinellas County Planning Department, Land Use and Zoning Division, located at 440 Court Street, Fourth Floor, Clearwater, Florida 33756, or at the Pinellas County Board Records Department, located at 315 Court Street, Fifth Floor, Clearwater, Florida 33756. You can contact the Pinellas County Zoning Division at (727) 464-5047 or zoning@pinellascounty.org with any questions

Persons are advised that, if they decide to appeal any decision made at this meeting/hearing, they will need a record of the proceedings, and, for such purpose, they may need to ensure that a verbatim record of the proceedings is made, which record includes the testimony and evidence upon which the appeal is to be based.

IF YOU ARE A PERSON WITH A DISABILITY WHO NEEDS ANY ACCOMMODATION IN ORDER TO PARTICIPATE IN THIS PROCEEDING, YOU ARE ENTITLED, AT NO COST TO YOU, TO THE PROVISION OF CERTAIN ASSISTANCE. WITHIN TWO (2) CONTACT THE OFFICE OF HUMAN RIGHTS, 400 SOUTH FORT HARRISON AVENUE, SUITE 500, CLEARWATER, FLORIDA 33756 (727) 464-4880 (VOICE), (727) 464-4062 (TDD).

> KEN BURKE, CLERK TO THE BOARD OF COUNTY COMMISSIONERS By Norman D. Loy, Deputy Clerk



11/01/19

0000030618-01

From: Bachteler, James J

Sent: Friday, November 01, 2019 8:28 AM

To: Bailey, Glenn; Vincent, Renea; Swearengen, Scott M; Swinton, Tammy M; Keen,

Alexandra

Cc: Loy, Norman; Lugo, Jo A; Smitke, Arlene L

Subject: RE: Affidavits of Publication - Notice of Public Hearings - BCC 11-12-19 and LPA

11-14-19 - Proposed Amendments - Pinellas Planning

Attachments: 30797 Amendments.pdf; 30618.pdf

Tracking: Recipient Read

 Bailey, Glenn
 Read: 11/1/2019 8:30 AM

 Vincent, Renea
 Read: 11/1/2019 9:03 AM

 Swearengen, Scott M
 Read: 11/1/2019 8:38 AM

 Swinton, Tammy M

 Keen, Alexandra
 Read: 11/1/2019 8:29 AM

 Loy, Norman
 Read: 11/1/2019 8:41 AM

Lugo, Jo A Smitke, Arlene L

Good Morning, Pinellas County Planning.....

The *Tampa Bay Times* has provided an electronic version (attached PDFs) of the Affidavits of Publication for the Notice of Public Hearing advertisements that appeared in the *Times* this morning, Friday, 1 November 2019, for the Pinellas County Board of County Commissioners (BCC) meeting scheduled for Tuesday, 12 November 2019, and for the Local Planning Agency (LPA) meeting scheduled for Thursday, 14 November 2019.

An original Affidavits will be received by Board Records sometime next week.

Have A Safe and Pleasant Weekend

James Bachteler

Deputy Clerk / Senior Records Specialist

Pinellas County Board Records

A Department of the Finance Division
Office of Ken Burke, Clerk of the Circuit Court and Comptroller
315 Court Street, Fifth Floor, Clearwater, Florida 33756

(727) 464-4749

www.mypinellasclerk.org

Subject:

FW: 11/1 affidavit 30797 & 30618 Amendments

Attachments:

30797 Amendments.pdf; 30618.pdf

From: Deirdre Almeida [mailto:dalmeida@tampabay.com]

Sent: Thursday, October 31, 2019 9:10 AM

To: Bachteler, James J < jbachteler@co.pinellas.fl.us> **Subject:** 11/1 affidavit 30797 & 30618 Amendments

I will be out of the office this Friday. If there any other legal notices to process I would appreciate if you could send them over today.

Affidavit(s) being sent in advance and NOT for legal use until tomorrow.

Thank you,



7300 Winter St., Brooksville, FL 34613

Direct 727-869-6276 Email: dalmeida@tampabay.com

Publishing in:

Citrus, Hernando, Pasco, Pinellas & Hillsborough

0000030618-01

Tampa Bay Times Published Daily

STATE OF FLORIDA COUNTY OF Pinellas

Before the unersigned authority personally appeared Deirdre Almeida who on oath says that he/she is Legal Advertising Representative of the Tampa Bay Times a daily newspsper printed in St. Petersburg, in Pinellas County, Florida; that the attached copy of adertisment, being a Legal Notice in the matter RE: Amendments was published in Tampa Bay Times: 11/1/19 in said newspaper in the issues of Tampa Bay Times\Local B\Pinellas

Affiant further says the said Tampa Bay Times is a newspaper published in Pinellas County, Florida and that the said newspaper has heretofore been continuously published in said Pinellas County, Florida each day and has been entered as a second class mail mater at the post office in said Pinellas County, Florida for a period of one year next preceding the first publication of the attached copy of advertisement, and affiant further says that he/she neither paid not promised any person, firm or corporation any discount, rebate, commission or refund for the purpose of securing this advertisement for publication in the said newspaper.

Signature Affiant

Sworn to and subscribed before me this .11/01/2019

Signature of Notary Public

X Personally known

or produced identification

Type of identification produced



PROPOSED AMENDMENTS TO THE PINELLAS COUNTY FUTURE LAND USE MAP. ZONING AT AND THE ESTABLISHMENT O

The Pineltas County Board of County Commissioners proposes to adopt the following Ordinances and Resolutions amending the Pineltas County Future Land Use Map, Zoning Attas and on the establishment of a Development Master Plan. A public hearing on the Ordinances and Resolutions will be held on Tuesday, November 12, 2019 at 9:30 a.m. in the County Commission Assembly Room, Fifth Floor, Pinellas County Courthouse, 315 Court Street, Clearwater, Florida 33756.

erested parties may appear at the hearing and beheard regarding the proposed Ordinances and Resolutions:

PROPOSED ORDINANCES AND RESOLUTIONS AMENDING THE FUTURE LAND USE MAP, ZONING ATLAS, AND THE ESTABLISHMENT OF A DEVELOPMENT MASTER PLAN:

A Resolution changing the Zoning classification of approximately 4.02 acres located at the northwest corner of Tampa Road and Riviere Road in Palm Harbor, page 585 of the Zoning Atlas, as being in Section 07, Township 28, Range 16; from R-A, Residential Agriculture & R-R, Rural Residential to LI, Limited Institutional; upon application of Donald E. Hess, Pauline D. Hess, Stephen T. Hess and Michael A. Hess through Atel A. Hanna,

LU/DMP-18-10-19
A Resolution to approve the establishment of a Development Master Plan on an RPD zoned property containing approximately 9.45 acres located at the southwest corner of Belicher Road and Alderman Road in Palm Harbor Page 72 of the Zoning Atlas, as being in Section 36, forwiship 27, Range 15; upon application of Taylor Morrison of Florida Inc. through Trent Stevenson and Isabelle Albert, Level Up and Genesis Halff, Representatives,

An Ordinance amending the Future Land Use Map of Pinelias County. Florida by changing the Land Use designation of approximately 9.45 acres located at the southwest corner of Belcher Road and Alderman Road in Palm Harbor located in Section 36, Township 27, Range 15; from Residential Suburban & Transportation/Utility Overlay to Residential Low & Transportation/Utility Overlay; and providing an effective date;

(O) Z/LU-19-10-19 A Resolution chance

(A) 2010-19-10-19

At Resolution changing the Zoning classification of approximately 0.93 acre located at the southwest corner of Atternate U.S. Highway 19 North (Pinellas Avenue) and Wood Dove Avenue in unincorporated Tarpon Springs; page 1 of the Zoning Atlas, as being in Section 01, Township 27, Range 15; from RM, Multiple-Family Residential to C-1, Neighborhood Commercial; upon application of P & P Tampa Property LLC through Housh Ghovaee, Northside Engineering Inc..

and Ordinance amending the Future Land Use Map of Pinellas County, Florida by changing the Land Use designation of approximately 0.93 acre located at the southwest corner of Afternate U.S. Highway 19 North (Pinellas Avenue) and Wood Dove Avenue in unncorporated Tarpon Springs located in Section 01, Township 27, Range 15; from Residential Low Medium to Commercial General; and providing an effective date.

O Z/LU-21-10-19

(c) ZLU-Zt-10-19
A Resolution changing the Zoning classification of approximately 4.55 acres located on the south side of Anclote Road, 203 feet southeast of Wacassassa Street in unincorporated Tarpon Springs; page 3 of the Zoning Atlas, as being in Section 02, Township 27, Range 15, Range 16, Residential Estate, R-A, Residential Agriculture & R-4, One, Two & Three Family Residential to CR, Commercial Recreation; upon application of Hickory Point Land LLC through Craig Taraszki, Esquire, Johnson, Pope, Bokor, Ruppel & Burns LLP, Representative,

An Ordinance amending the Future Land Use Map of Pinelias County, Florida by changing the Land Use designation of approximately 4.55 acres located on the south side of Anclote Road, 203 feet southeast of Watcassassa Street in unincorporated Tarpon Springs located in Section 02, Township 27, Range 15, from Residential Low to Commercial Rocreation; and providing an effective date.

Resolution changing the Zoning classification of approximately 0.22 acre located on the west side of Alternate U.S. Highway 19 North, 180 feet north of Crystal Beach Avenue in Crystal Beach (a portion of both parcels 35/27/15/00000/310/0100 and 35/27/15/19872/081/0150); page 70 of the Zoning Attas, as being in Section 35, Township 27, Range 15; from RM, Multi-Family Residential to C-2. General Commercial & Servicas; upon application of Alderman Crossings LLC through Gary A. Boucher PE, Ozona Engineering Inc., and

and
An Ordinance amending the Future Land Use Map of Pinellas County, Flonda by changing the Land Use
designation of approximately 0.22 acre located on the west side of Alternate U.S. Highway 15 North, 160 feet
north of Crystal Beach Avenue in Crystal Beach located in Section 35, Township 27, Range 15; from Residential
Urban to Commercial General; and providing an effective date.

In review of the Ordinances and Resolutions above, there may be modifications that arise at the public hearing and/or with

Any written arguments, evidence, explanations, studies, reports, petitions or other documentation that an applicant, proponent or opponent wishes to be provided to the Board of County Commissioners for their consideration in support of, or in opposition to, any of the applications proposed above should be submitted to the attention of the Pinellas County Coring Manager, 440 Court Street, Fourth Floor, Clearwater, Florida 33756, Materials must be submitted at least one week (7 days) in advance of the advertised hearing. Hard copy written comments must be submitted on 8½ x 11-inch paper.

The proposed Ordinances and Resolutions amending the Future Land Use Map. Zoning Atlas and on the establishment of a Development Master Plan can be inspected by the public in the Pinetas County Planning Department, Land Use and Zoning Division, located at 440 Court Street, Fourth Floor, Clearwater, Florida 33756, or at the Pinetas County Board Records Department, located at 315 Court Street, Fifth Floor, Clearwater, Florida 33756, You can contact the Pinetas County Zoning Division at (727) 464-5047 or zoning@pineltascounty.org with any questions.

Persons are advised that, if they decide to appeal any decision made at this meeting/hearing, they will need a record of the proceedings, and, for such purpose, they may need to ensure that a verbartim record of the proceedings is made, which tecroil includes the testimony and evidence upon which the appeal is to be based.

IF YOU ARE A PERSON WITH A DISABILITY WHO NEEDS ANY ACCOMMODATION IN ORDER TO PARTICIPATE IN THIS PROCEEDING, YOU ARE ENTITLED, AT NO COST TO YOU, TO THE PROVISION OF CERTIAN ASSISTANCE, WITHIN TWO (2) WORKING DAYS OF YOUR RECEPT OF THIS NOTICE, PLEASE CONTACT THE OFFICE OF HUMAN RIGHTS, 400 SOUTH FOR HARRISON AVENUE, SUITE 500, CLEARWATER, FLORIDA 33756, (727) 464-4880 (YOICE), (727) 464-4062 (TDD).

KEN BURKE, CLERK TO THE BOARD OF COUNTY COMMISSIONE By Norman D. Loy, Deputy Clerk



Subject:

FW: TBT Ad 30618 - BCC 11-12-19 - Notice of Public Hearing - Proposed Amendments - Planning - TBT - 11-01-19

From: Deirdre Almeida [mailto:dalmeida@tampabay.com]

Sent: Wednesday, October 30, 2019 12:04 PM **To:** Bachteler, James J < jbachteler@co.pinellas.fl.us>

Subject: RE: TBT Ad 30618 - BCC 11-12-19 - Notice of Public Hearing - Proposed Amendments - Planning - TBT - 11-01-19

Thank you Jim.

Thank you,



7300 Winter St., Brooksville, FL 34613

Direct 727-869-6276 Email: dalmeida@tampabay.com

Publishing in:

Citrus, Hernando, Pasco, Pinellas & Hillsborough

From: Bachteler, James J < jbachteler@co.pinellas.fl.us>

Sent: Wednesday, October 30, 2019 11:15 AM **To:** Deirdre Almeida dalmeida@tampabay.com

Cc: Bailey, Glenn <gbailey@co.pinellas.fl.us>; Vincent, Renea <<u>rvincent@co.pinellas.fl.us</u>>; Swearengen, Scott M <<u>sswearengen@co.pinellas.fl.us</u>>; Loy, Norman <<u>nloy@co.pinellas.fl.us</u>>; Lugo, Jo A <<u>jlugo@co.pinellas.fl.us</u>>; Smitke, Arlene L <<u>asmitke@co.pinellas.fl.us</u>>; Swinton, Tammy M <<u>tswinton@co.pinellas.fl.us</u>>

Subject: RE: TBT Ad 30618 - BCC 11-12-19 - Notice of Public Hearing - Proposed Amendments - Planning - TBT - 11-01-19

Good Morning, Tampa Bay Times.....

Pinellas County Planning and Pinellas County Board Records have reviewed the Final Proof for Ad 30618 as attached.

There are no further corrections or changes necessary to be made to this advertisement.

This Notice of Public Hearing advertisement is Good to Go for Publication in the <u>Local B</u> <u>section</u> of the Pinellas Edition, (not in the Classifieds), on <u>Friday</u>, 1 <u>November 2019</u>.

Please send the original **Affidavit of Publication** for the advertisement as it appears in the final printed edition of the paper and the advertisement **Invoice** to:

Norman D. Loy, Deputy Clerk
Pinellas County Board Records Department
315 Court Street, Fifth Floor

From:

Bachteler, James J

Sent:

Wednesday, October 30, 2019 11:15 AM

To:

'Deirdre Almeida'

Cc:

Bailey, Glenn; Vincent, Renea; Swearengen, Scott M; Loy, Norman; Lugo, Jo A; Smitke,

Arlene L: Swinton, Tammy M

Subject:

RE: TBT Ad 30618 - BCC 11-12-19 - Notice of Public Hearing - Proposed Amendments -

Planning - TBT - 11-01-19

Attachments:

0000030618-01 (1).pdf

Good Morning, Tampa Bay Times.....

Pinellas County Planning and Pinellas County Board Records have reviewed the Final Proof for Ad 30618 as attached.

There are no further corrections or changes necessary to be made to this advertisement.

This Notice of Public Hearing advertisement is Good to Go for Publication in the Local B section of the Pinellas Edition, (not in the Classifieds), on Friday, 1 November 2019.

Please send the original Affidavit of Publication for the advertisement as it appears in the final printed edition of the paper and the advertisement Invoice to:

Norman D. Loy, Deputy Clerk Pinellas County Board Records Department 315 Court Street, Fifth Floor Clearwater, Florida 33756.

Thank You for Your Assistance in the Processing and Publication of this Advertisement



Deputy Clerk / Senior Records Specialist

Pinellas County Board Records

Office of Ken Burke, Clerk of the Circuit Court and Comptroller 315 Court Street, Fifth Floor, Clearwater, Florida 33756

(727) 464-4749

www.mypinellasclerk.org

Subject: Attachments: FW: Corrections to TBT Proof 30618 - Notice of BCC Public Hearings

0000030618-01 (1).PDF

From: Deirdre Almeida [mailto:dalmeida@tampabay.com]

Sent: Wednesday, October 30, 2019 10:26 AM **To:** Bachteler, James J <jbachteler@co.pinellas.fl.us>

Subject: RE: Corrections to TBT Proof 30618 - Notice of BCC Public Hearings

Jim,

You should have received the corrected proof attached sent at 11:25

I will be out of the office this Friday. If there any other legal notices to process I would appreciate if you could send them over by Thursday.

Thank you,



7300 Winter St., Brooksville, FL 34613

Direct 727-869-6276 Email: dalmeida@tampabay.com

Publishing in:

Citrus, Hernando, Pasco, Pinellas & Hillsborough

From: Bachteler, James J < jbachteler@co.pinellas.fl.us>

Sent: Wednesday, October 30, 2019 10:16 AM **To:** Deirdre Almeida dalmeida@tampabay.com

Subject: FW: Corrections to TBT Proof 30618 - Notice of BCC Public Hearings

Good Morning, Deirdre.....

Is the Corrected Proof available for review.....

Thank You



Deputy Clerk / Senior Records Specialist

Pinellas County Board Records

Office of Ken Burke, Clerk of the Circuit Court and Comptroller 315 Court Street, Fifth Floor, Clearwater, Florida 33756

From: Bachteler, James J

Sent: Tuesday, October 29, 2019 10:25 AM

To: Deirdre Almeida <dalmeida@tampabay.com>

Subject: RE: Corrections to TBT Proof 30618 - Notice of BCC Public Hearings

Good Morning, Deirdre.....

The attached PDF file is submitted for Corrections to Ad Proof 30618.

The correction is indicated as follows:

In the Paragraph beginning with "The proposed Ordinance and Resolutions....." next to the Map:
The word "Ordinance "should be plural – change to "Ordinances "

Once this correction is implemented, please provide a Final Proof for review.

Thank You and Have A Pleasant Afternoon



Deputy Clerk / Senior Records Specialist

Pinellas County Board Records

Office of Ken Burke, Clerk of the Circuit Court and Comptroller 315 Court Street, Fifth Floor, Clearwater, Florida 33756 (727) **464-4749**

www.mypinellasclerk.org

From: Deirdre Almeida [mailto:dalmeida@tampabay.com]

Sent: Thursday, October 24, 2019 4:20 PM

To: Bachteler, James J < <u>jbachteler@co.pinellas.fl.us</u>> **Subject:** Proof 30618 ready for review/approval

Thank you,

PROPOSED AMENDMENTS TO THE PINELLAS COUNTY FUTURE AND USE MAP, ZONING ATLAS,

The Pinellas County Board of County Commissioners proposes to adopt the following Ordinances and Resolutions amending the Pinellas County Future Land Use Map, Zoning Atlas and on the establishment of a Development Master Plan. A public hearing on the Ordinances and Resolutions will be held on **Tuesday, November 12, 2019** at **9:30 a.m.** in the County Commission Assembly Room, Fifth Floor, Pinellas County Courthouse, 315 Court Street, Clearwater, Florida

Interested parties may appear at the hearing and be heard regarding the proposed Ordinances and Resolutions:

PROPOSED ORDINANCES AND RESOLUTIONS AMENDING THE FUTURE LAND USE MAP, ZONING ATLAS, AND THE ESTABLISHMENT OF A DEVELOPMENT MASTER PLAN:

A Resolution changing the Zoning classification of approximately 4.02 acres located at the northwest corner of Tampa Road and Riviere Road in Palm Harbor; page 585 of the Zoning Atlas, as being in Section 07, Township 28, Range 16; from R-A, Residential Agriculture & R-R, Rural Residential to LI, Limited Institutional; upon application of Donald E. Hess, Pauline D. Hess, Stephen T. Hess and Michael A. Hess through Atef A. Hanna,

LU/DMP-18-10-19

A Resolution to approve the establishment of a Development Master Plan on an RPD zoned property containing approximately 9.45 acres located at the southwest corner of Belcher Road and Alderman Road in Palm Harbor; Page 72 of the Zoning Atlas, as being in Section 36, Township 27, Range 15; upon application of Taylor Morrison of Florida Inc. through Trent Stevenson and Isabelle Albert, Level Up and Genesis Halff, Representatives,

An Ordinance amending the Future Land Use Map of Pinellas County, Florida by changing the Land Use designation of approximately 9.45 acres located at the southwest corner of Belcher Road and Alderman Road in Palm Harbor located in Section 36, Township 27, Range 15; from Residential Suburban & Transportation/Utility Overlay to Residential Low & Transportation/Utility Overlay; and providing an effective date;

A Resolution changing the Zoning classification of approximately 0.93 acre located at the southwest corner of Alternate U.S. Highway 19 North (Pinellas Avenue) and Wood Dove Avenue in unincorporated Tarpon Springs; page 1 of the Zoning Atlas, as being in Section 01, Township 27, Range 15; from RM, Multiple-Family Residential to C-1, Neighborhood Commercial; upon application of P & P Tampa Property LLC through Housh Ghovaee, Northside Engineering Inc., and

and An Ordinance amending the Future Land Use Map of Pinellas County, Florida by changing the Land Use designation of approximately 0.93 acre located at the southwest corner of Alternate U.S. Highway 19 North (Pinellas Avenue) and Wood Dove Avenue in unincorporated Tarpon Springs located in Section 01, Township 27, Range 15; from Residential Low Medium to Commercial General; and providing an effective date.

(Q) Z/LU-21-10-19

A Resolution changing the Zoning classification of approximately 4.55 acres located on the south side of Anclote Road, 203 feet southeast of Wacassassa Street in unincorporated Tarpon Springs; page 3 of the Zoning Atlas, as being in Section 02, Township 27, Range 15; from R-E, Residential Estate, R-A, Residential Agriculture & R-4, One, Two & Three Family Residential to CR, Commercial Recreation; upon application of Hickory Point Land LLC through Craig Taraszki, Esquire, Johnson, Pope, Bokor, Ruppel & Burns LLP, Representative,

An Ordinance amending the Future Land Use Map of Pinellas County, Florida by changing the Land Use designation of approximately 4.55 acres located on the south side of Anclote Road, 203 feet southeast of Wacassassa Street in unincorporated Tarpon Springs located in Section 02, Township 27, Range 15; from Residential Low to Commercial Recreation; and providing an effective date.

5. (Q) Z/LU-22-10-19

A Resolution changing the Zoning classification of approximately 0.22 acre located on the west side of Alternate U.S. Highway 19 North, 180 feet north of Crystal Beach Avenue in Crystal Beach (a portion of both parcels 35/27/15/00000/310/0100 and 35/27/15/19872/081/0150); page 70 of the Zoning Atlas, as being in Section 35, Township 27, Range 15; from RM, Multi-Family Residential to C-2, General Commercial & Services; upon application of Alderman Crossings LLC through Gary A. Boucher PE, Ozona Engineering Inc.

An Ordinance amending the Future Land Use Map of Pinellas County, Florida by changing the Land Use designation of approximately 0.22 acre located on the west side of Alternate U.S. Highway 19 North, 180 feet north of Crystal Beach Avenue in Crystal Beach located in Section 35, Township 27, Range 15; from Residential Urban to Commercial General; and providing an effective date.

In review of the Ordinances and Resolutions above, there may be modifications that arise at the public hearing and/or with other responsible parties.

Any written arguments, evidence, explanations, studies, reports, petitions or other documentation that an applicant, proponent or opponent wishes to be provided to the Board of County Commissioners for their consideration in support of, or in opposition to, any of the applications proposed above should be submitted to the attention of the Pinellas County Zoning Manager, 440 Court Street, Fourth Floor, Clearwater, Florida 33756. Materials must be submitted at least one week (7 days) in advance of the advertised hearing. Hard copy written comments must be submitted on 8½ × 11-inch paper.

The proposed Ordinances and Resolutions amending the Future Land Use Map, Zoning Atlas and on the establishment of a Development Master Plan can be inspected by the public in the Pinellas County Planning Department, Land Use and Zoning Division, located at 440 Court Street, Fourth Floor, Clearwater, Florida 33756, or at the Pinellas County Board Records Department, located at 315 Court Street, Fifth Floor, Clearwater,

Florida 33756. You can contact the Pinellas County Zoning Division at (727) 464-5047 or zoning@pinellascounty.org with any questions.

Persons are advised that, if they decide to appeal any decision made at this meeting/hearing, they will need a record of the proceedings, and, for such purpose, they may need to ensure that a verbatim record of the proceedings is made, which record includes the testimony and evidence upon which the appeal is to be based.

IF YOU ARE A PERSON WITH A DISABILITY WHO NEEDS ANY ACCOMMODATION IN ORDER TO PARTICIPATE IN THIS PROCEEDING, YOU ARE ENTITLED, AT NO COST TO YOU, TO THE PROVISION OF CERTAIN ASSISTANCE. WITHIN TWO (2) WORKING DAYS OF YOUR RECEIPT OF THIS NOTICE, PLEASE CONTACT THE OFFICE OF HUMAN RIGHTS, 400 SOUTH FORT HARRISON AVENUE, SUITE 500, CLEARWATER, FLORIDA 33756, (727) 464-4880 (VOICE) (727) 464-4862 (TDD) (727) 464-4880 (VOICE), (727) 464-4062 (TDD)

> KEN BURKE, CLERK TO THE BOARD OF COUNTY COMMISSIONERS By Norman D. Loy, Deputy Clerk



From: Bachteler, James J

Sent: Tuesday, October 29, 2019 10:25 AM

To: Deirdre Almeida

Subject: RE: Corrections to TBT Proof 30618 - Notice of BCC Public Hearings

Attachments: CORRECTIONS to TBT PROOF - Ad 30618 - Notice Public Hearing - BCC 11-12-19 -

Proposed Amendments - Pinellas Planning.pdf

Good Morning, Deirdre.....

The attached PDF file is submitted for **Corrections** to Ad Proof **30618**.

The correction is indicated as follows:

In the Paragraph beginning with "The proposed Ordinance and Resolutions...." next to the Map:
The word "Ordinance "should be plural – change to "Ordinances"

Once this correction is implemented, please provide a Final Proof for review.

Thank You and Have A Pleasant Afternoon



Deputy Clerk / Senior Records Specialist

Pinellas County Board Records

Office of Ken Burke, Clerk of the Circuit Court and Comptroller 315 Court Street, Fifth Floor, Clearwater, Florida 33756 (727) **464-4749**

www.mypinellasclerk.org

From: Deirdre Almeida [mailto:dalmeida@tampabay.com]

Sent: Thursday, October 24, 2019 4:20 PM

To: Bachteler, James J <jbachteler@co.pinellas.fl.us> **Subject:** Proof 30618 ready for review/approval

Thank you,

PROPOSED AMENDMENTS TO THE PINELLAS COUNTY FUTURE LAND USE MAP, ZONING ATLAS, AND THE ESTABLISHMENT OF A DEVELOPMENT MASTER PLAN

The Pinellas County Board of County Commissioners proposes to adopt the following Ordinances and Resolutions amending the Pinellas County Future Land Use Map, Zoning Atlas and on the establishment of a Development Master Plan. A public hearing on the Ordinances and Resolutions will be held on **Tuesday, November 12, 2019** at **9:30 a.m.** in the County Commission Assembly Room, Fifth Floor, Pinellas County Courthouse, 315 Court Street, Clearwater, Florida 33756.

Interested parties may appear at the hearing and be heard regarding the proposed Ordinances and Resolutions:

A. PROPOSED ORDINANCES AND RESOLUTIONS AMENDING THE FUTURE LAND USE MAP, ZONING ATLAS, AND THE ESTABLISHMENT OF A DEVELOPMENT MASTER PLAN:

1. (Q) Z-17-10-19

A Resolution changing the Zoning classification of approximately 4.02 acres located at the northwest corner of Tampa Road and Riviere Road in Palm Harbor; page 585 of the Zoning Atlas, as being in Section 07, Township 28, Range 16; from R-A, Residential Agriculture & R-R, Rural Residential to LI, Limited Institutional; upon application of Donald E. Hess, Pauline D. Hess, Stephen T. Hess and Michael A. Hess through Atef A. Hanna, Representative.

2. LU/DMP-18-10-19

A Resolution to approve the establishment of a Development Master Plan on an RPD zoned property containing approximately 9.45 acres located at the southwest corner of Belcher Road and Alderman Road in Palm Harbor; Page 72 of the Zoning Atlas, as being in Section 36, Township 27, Range 15; upon application of Taylor Morrison of Florida Inc. through Trent Stevenson and Isabelle Albert, Level Up and Genesis Halff, Representatives, and

An Ordinance amending the Future Land Use Map of Pinellas County, Florida by changing the Land Use designation of approximately 9.45 acres located at the southwest corner of Belcher Road and Alderman Road in Palm Harbor located in Section 36, Township 27, Range 15; from Residential Suburban & Transportation/Utility Overlay to Residential Low & Transportation/Utility Overlay; and providing an effective date;

3. (Q) Z/LU-19-10-19

À Resolution changing the Zoning classification of approximately 0.93 acre located at the southwest corner of Alternate U.S. Highway 19 North (Pinellas Avenue) and Wood Dove Avenue in unincorporated Tarpon Springs; page 1 of the Zoning Atlas, as being in Section 01, Township 27, Range 15; from RM, Multiple-Family Residential to C-1, Neighborhood Commercial; upon application of P & P Tampa Property LLC through Housh Ghovaee, Northside Engineering Inc.,

An Ordinance amending the Future Land Use Map of Pinellas County, Florida by changing the Land Use designation of approximately 0.93 acre located at the southwest corner of Alternate U.S. Highway 19 North (Pinellas Avenue) and Wood Dove Avenue in unincorporated Tarpon Springs located in Section 01, Township 27, Range 15; from Residential Low Medium to Commercial General; and providing an effective date.

4. (Q) Z/LU-21-10-19

A Resolution changing the Zoning classification of approximately 4.55 acres located on the south side of Anclote Road, 203 feet southeast of Wacassassa Street in unincorporated Tarpon Springs; page 3 of the Zoning Atlas, as being in Section 02, Township 27, Range 15; from R-E, Residential Estate, R-A, Residential Agriculture & R-4, One, Two & Three Family Residential to CR, Commercial Recreation; upon application of Hickory Point Land LLC through Craig Taraszki, Esquire, Johnson, Pope, Bokor, Ruppel & Burns LLP, Representative,

An Ordinance amending the Future Land Use Map of Pinellas County, Florida by changing the Land Use designation of approximately 4.55 acres located on the south side of Anclote Road, 203 feet southeast of Wacassassa Street in unincorporated Tarpon Springs located in Section 02, Township 27, Range 15; from Residential Low to Commercial Recreation; and providing an effective date.

5. (Q) Z/LU-22-10-19

A Resolution changing the Zoning classification of approximately 0.22 acre located on the west side of Alternate U.S. Highway 19 North, 180 feet north of Crystal Beach Avenue in Crystal Beach (a portion of both parcels 35/27/15/00000/310/0100 and 35/27/15/19872/081/0150); page 70 of the Zoning Atlas, as being in Section 35, Township 27, Range 15; from RM, Multi-Family Residential to C-2, General Commercial & Services; upon application of Alderman Crossings LLC through Gary A. Boucher PE, Ozona Engineering Inc.,

An Ordinance amending the Future Land Use Map of Pinellas County, Florida by changing the Land Use designation of approximately 0.22 acre located on the west side of Alternate U.S. Highway 19 North, 180 feet north of Crystal Beach Avenue in Crystal Beach located in Section 35, Township 27, Range 15; from Residential Urban to Commercial General; and providing an effective date.

In review of the Ordinances and Resolutions above, there may be modifications that arise at the public hearing and/or with other responsible parties.

Any written arguments, evidence, explanations, studies, reports, petitions or other documentation that an applicant, proponent or opponent wishes to be provided to the Board of County Commissioners for their consideration in support of, or in opposition to, any of the applications proposed above should be submitted to the attention of the Pinellas County Zoning Manager, 440 Court Street, Fourth Floor, Clearwater, Florida 33756. Materials must be submitted at least one week (7 days) in advance of the advertised hearing. Hard copy written comments must be submitted on 8½ x 11-inch paper.

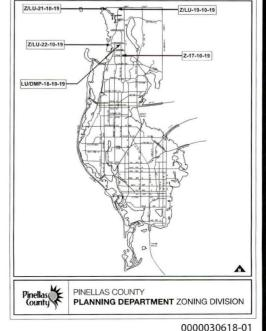
The proposed Ordinance and Resolutions amending the Future Land Use Map, Zoning Atlas and on the establishment of a Development Master Plan can be inspected by the public in the Pinellas County Planning Department, Land Use

and Zoning Division, located at 440 Court Street, Fourth Floor, Clearwater, Florida 33756, or at the Pinellas County Board Records Department, located at 315 Court Street, Fifth Floor, Clearwater, Florida 33756. You can contact the Pinellas County Zoning Division at (727) 464-5047 or zoning@pinellascounty.org with any questions.

Persons are advised that, if they decide to appeal any decision made at this meeting/hearing, they will need a record of the proceedings, and, for such purpose, they may need to ensure that a verbatim record of the proceedings is made, which record includes the testimony and evidence upon which the appeal is to be based.

IF YOU ARE A PERSON WITH A DISABILITY WHO NEEDS ANY ACCOMMODATION IN ORDER TO PARTICIPATE IN THIS PROCEEDING, YOU ARE ENTITLED, AT NO COST TO YOU, TO THE PROVISION OF CERTAIN ASSISTANCE. WITHIN TWO (2) WORKING DAYS OF YOUR RECEIPT OF THIS NOTICE, PLEASE CONTACT THE OFFICE OF HUMAN RIGHTS, 400 SOUTH FORT HARRISON AVENUE, SUITE 500, CLEARWATER, FLORIDA 33756, (727) 464-4880 (VOICE), (727) 464-4062 (TDD).

KEN BURKE, CLERK TO THE BOARD OF COUNTY COMMISSIONERS By Norman D. Loy, Deputy Clerk





From: Bailey, Glenn

Sent: Thursday, October 24, 2019 4:41 PM

To: Bachteler, James J; Vincent, Renea; Swearengen, Scott M

Cc: Swinton, Tammy M

Subject: RE: Advertisement PROOF - TBT AD 30618 - BCC 11-12-19 - Notice of Public Hearing -

Planning & Zoning - Proposed Amendments

Looks good to me.

Glenn Bailey, AICP Pinellas County Planning Department (727) 464-5640 gbailey@pinellascounty.org

All government correspondence is subject to the public records law.

From: Bachteler, James J < jbachteler@co.pinellas.fl.us>

Sent: Thursday, October 24, 2019 4:29 PM

To: Bailey, Glenn <gbailey@co.pinellas.fl.us>; Vincent, Renea <rvincent@co.pinellas.fl.us>; Swearengen, Scott M

<sswearengen@co.pinellas.fl.us>

Cc: Swinton, Tammy M <tswinton@co.pinellas.fl.us>

Subject: RE: Advertisement PROOF - TBT AD 30618 - BCC 11-12-19 - Notice of Public Hearing - Planning & Zoning -

Proposed Amendments

Good Afternoon, Pinellas County Planning.....

The *Tampa Bay Times* has provided the attached **Proof** for the **Notice of Public Hearing** advertisement for the BCC Meeting of **12 November 2019**

related to Proposed Amendments to the Pinellas County Future Land Use Map, Zoning Atlas, and Establishment of a Development Master Plan.

Please <u>carefully review</u> this advertisement Proof and submit any Necessary Corrections or changes to Board Records by Monday morning, 28 October 2019.

If there are further no corrections or changes, please respond with the <u>Approval to Release</u> the ad for publication.

Thank You for your review and input.

James Bachteler

Deputy Clerk / Senior Records Specialist

Pinellas County Board Records

Office of Ken Burke, Clerk of the Circuit Court and Comptroller 315 Court Street, Fifth Floor, Clearwater, Florida 33756

(727) 464-4749

www.mypinellasclerk.org

From: Bachteler, James J

Sent: Thursday, October 24, 2019 4:29 PM

To: Bailey, Glenn; Vincent, Renea; Swearengen, Scott M

Cc: Swinton, Tammy M

Subject: RE: Advertisement PROOF - TBT AD 30618 - BCC 11-12-19 - Notice of Public Hearing -

Planning & Zoning - Proposed Amendments

Attachments: 0000030618-01.pdf

Tracking: Recipient Read

Bailey, Glenn Read: 10/24/2019 4:41 PM

Vincent, Renea

Swearengen, Scott M Read: 10/25/2019 5:26 AM

Swinton, Tammy M

Good Afternoon, Pinellas County Planning.....

The *Tampa Bay Times* has provided the attached **Proof** for the **Notice of Public Hearing** advertisement for the BCC Meeting of **12 November 2019**

related to Proposed Amendments to the Pinellas County Future Land Use Map, Zoning Atlas, and Establishment of a Development Master Plan.

Please <u>carefully review</u> this advertisement Proof and submit any Necessary Corrections or changes to Board Records by Monday morning, 28 October 2019.

If there are further no corrections or changes, please respond with the <u>Approval to Release</u> the ad for publication.

Thank You for your review and input.

James Sachteler

Deputy Clerk / Senior Records Specialist

Pinellas County Board Records

Office of Ken Burke, Clerk of the Circuit Court and Comptroller 315 Court Street, Fifth Floor, Clearwater, Florida 33756

(727) 464-4749

www.mypinellasclerk.org

PROPOSED AMENDMENTS TO THE PINELLAS COUNTY FUTURE AND USE MAP, ZONING ATLAS, AND THE ESTABLISHMENT OF A

The Pinellas County Board of County Commissioners proposes to adopt the following Ordinances and Resolutions amending the Pinellas County Future Land Use Map, Zoning Atlas and on the establishment of a Development Master Plan. A public hearing on the Ordinances and Resolutions will be held on **Tuesday, November 12, 2019** at **9:30 a.m.** in the County Commission Assembly Room, Fifth Floor, Pinellas County Courthouse, 315 Court Street, Clearwater, Florida

Interested parties may appear at the hearing and be heard regarding the proposed Ordinances and Resolutions:

PROPOSED ORDINANCES AND RESOLUTIONS AMENDING THE FUTURE LAND USE MAP, ZONING ATLAS, AND THE ESTABLISHMENT OF A DEVELOPMENT MASTER PLAN:

A Resolution changing the Zoning classification of approximately 4.02 acres located at the northwest corner of Tampa Road and Riviere Road in Palm Harbor; page 585 of the Zoning Atlas, as being in Section 07, Township 28, Range 16; from R-A, Residential Agriculture & R-R, Rural Residential to LI, Limited Institutional; upon application of Donald E. Hess, Pauline D. Hess, Stephen T. Hess and Michael A. Hess through Atef A. Hanna, Representative.

LU/DMP-18-10-19

A Resolution to approve the establishment of a Development Master Plan on an RPD zoned property containing approximately 9.45 acres located at the southwest corner of Belcher Road and Alderman Road in Palm Harbor; Page 72 of the Zoning Atlas, as being in Section 36, Township 27, Range 15; upon application of Taylor Morrison of Florida Inc. through Trent Stevenson and Isabelle Albert, Level Up and Genesis Halff, Representatives,

An Ordinance amending the Future Land Use Map of Pinellas County, Florida by changing the Land Use designation of approximately 9.45 acres located at the southwest corner of Belcher Road and Alderman Road in Palm Harbor located in Section 36, Township 27, Range 15; from Residential Suburban & Transportation/Utility Overlay to Residential Low & Transportation/Utility Overlay; and providing an effective date;

A Resolution changing the Zoning classification of approximately 0.93 acre located at the southwest corner of Alternate U.S. Highway 19 North (Pinellas Avenue) and Wood Dove Avenue in unincorporated Tarpon Springs; page 1 of the Zoning Atlas, as being in Section 01, Township 27, Range 15; from RM, Multiple-Family Residential to C-1, Neighborhood Commercial; upon application of P & P Tampa Property LLC through Housh Ghovaee, Northside Engineering Inc.,

An Ordinance amending the Future Land Use Map of Pinellas County, Florida by changing the Land Use designation of approximately 0.93 acre located at the southwest corner of Alternate U.S. Highway 19 North (Pinellas Avenue) and Wood Dove Avenue in unincorporated Tarpon Springs located in Section 01, Township 27, Range 15; from Residential Low Medium to Commercial General; and providing an effective date.

(Q) Z/LU-21-10-19
A Resolution changing the Zoning classification of approximately 4.55 acres located on the south side of Anclote Road, 203 feet southeast of Wacassassa Street in unincorporated Tarpon Springs; page 3 of the Zoning Atlas, as being in Section 02, Township 27, Range 15; from R-E, Residential Estate, R-A, Residential Agriculture & R-4, One, Two & Three Family Residential to CR, Commercial Recreation; upon application of Hickory Point Land LLC through Craig Taraszki, Esquire, Johnson, Pope, Bokor, Ruppel & Burns LLP, Representative, and

An Ordinance amending the Future Land Use Map of Pinellas County, Florida by changing the Land Use designation of approximately 4.55 acres located on the south side of Anclote Road, 203 feet southeast of Wacassassa Street in unincorporated Tarpon Springs located in Section 02, Township 27, Range 15; from Residential Low to Commercial Recreation; and providing an effective date.

(Q) Z/LU-22-10-19 5.

(a) 2/L0-22-10-19
A Resolution changing the Zoning classification of approximately 0.22 acre located on the west side of Alternate U.S. Highway 19 North, 180 feet north of Crystal Beach Avenue in Crystal Beach (a portion of both parcels 35/27/15/00000/310/0100 and 35/27/15/19872/081/0150); page 70 of the Zoning Atlas, as being in Section 35, Township 27, Range 15; from RM, Multi-Family Residential to C-2, General Commercial & Services; upon application of Alderman Crossings LLC through Gary A. Boucher PE, Ozona Engineering Inc.,

An Ordinance amending the Future Land Use Map of Pinellas County, Florida by changing the Land Use designation of approximately 0.22 acre located on the west side of Alternate U.S. Highway 19 North, 180 feet north of Crystal Beach Avenue in Crystal Beach located in Section 35, Township 27, Range 15; from Residential Urban to Commercial General; and providing an effective date.

In review of the Ordinances and Resolutions above, there may be modifications that arise at the public hearing and/or with other responsible parties.

Any written arguments, evidence, explanations, studies, reports, petitions or other documentation that an applicant, proponent or opponent wishes to be provided to the Board of County Commissioners for their consideration in support of, or in opposition to, any of the applications proposed above should be submitted to the attention of the Pinellas County Zoning Manager, 440 Court Street, Fourth Floor, Clearwater, Florida 33756. Materials must be submitted at least one week (7 days) in advance of the advertised hearing. Hard copy written comments must be submitted on $8\frac{1}{2} \times 11$ -inch paper.

The proposed Ordinance and Resolutions amending the Future Land Use Map, Zoning Atlas and on the establishment of a Development Master Plan can be inspected by the public in the Pinellas County Planning Department, Land Use and Zoning Division, located at 440 Court Street, Fourth Floor, Clearwater, Florida 33756, or at the Pinellas County Board Records Department, located at 315 Court Street, Fifth Floor, Clearwater, Florida 33756. You can contact the Pinellas County Zoning Division at (727) 464-5047 or zoning@pinellascounty.org with any questions.

Persons are advised that, if they decide to appeal any decision made at this meeting/hearing, they will need a record of the proceedings, and, for such purpose, they may need to ensure that a verbatim record of the proceedings is made, which record includes the testing and evidence upon which the appeal is to be based. the testimony and evidence upon which the appeal is to be based.

IF YOU ARE A PERSON WITH A DISABILITY WHO NEEDS ANY ACCOMMODATION IN ORDER TO PARTICIPATE IN THIS PROCEEDING, YOU ARE ENTITLED, AT NO COST TO YOU, TO THE PROVISION OF CERTAIN ASSISTANCE. WITHIN TWO (2) WORKING DAYS OF YOUR RECEIPT OF THIS NOTICE, PLEASE CONTACT THE OFFICE OF HUMAN RIGHTS, 400 SOUTH FORT HARRISON AVENUE, SUITE 500, CLEARWATER, FLORIDA 33756, (727) 464-4880 (VOICE), (727) 464-4062 (TDD).

KEN BURKE, CLERK TO THE BOARD OF COUNTY COMMISSIONERS By Norman D. Loy, Deputy Clerk

COUN Z-17-10-19 ٨ PINELLAS COUNTY
PLANNING DEPARTMENT ZONING DIVISION

T K

Subject: Attachments: FW: Proof 30618 ready for review/approval

0000030618-01.PDF

From: Deirdre Almeida [mailto:dalmeida@tampabay.com]

Sent: Thursday, October 24, 2019 4:20 PM

To: Bachteler, James J <jbachteler@co.pinellas.fl.us> **Subject:** Proof 30618 ready for review/approval

Thank you,



7300 Winter St., Brooksville, FL 34613

Direct 727-869-6276 Email: dalmeida@tampabay.com

Publishing in:

Citrus, Hernando, Pasco, Pinellas & Hillsborough

BOARD OF COUNTY
COMMISSIONERS
PINELLAS COUNTY FLORIDA

119 OCT 24 PM L

PROPOSED AMENDMENTS TO THE PINELLAS COUNTY FUTURE LAND USE MAP. ZONING ATLAS AND THE ESTABLISHMEN DEVELOPMENT MASTER PL

The Pinellas County Board of County Commissioners proposes to adopt the following Ordinances and Resolutions amending the Pinellas County Future Land Use Map, Zoning Atlas and on the establishment of a Development Master Plan. A public hearing on the Ordinances and Resolutions will be held on Tuesday, November 12, 2019 at 9:30 a.m. in the County Commission Assembly Room, Fifth Floor, Pinellas County Courthouse, 315 Court Street, Clearwater, Florida

Interested parties may appear at the hearing and be heard regarding the proposed Ordinances and Resolutions:

PROPOSED ORDINANCES AND RESOLUTIONS AMENDING THE FUTURE LAND USE MAP, ZONING ATLAS, AND THE ESTABLISHMENT OF A DEVELOPMENT MASTER PLAN:

A Resolution changing the Zoning classification of approximately 4.02 acres located at the northwest corner of Tampa Road and Riviere Road in Palm Harbor; page 585 of the Zoning Atlas, as being in Section 07, Township 28, Range 16; from R-A, Residential Agriculture & R-R, Rural Residential to LI, Limited Institutional; upon application of Donald E. Hess, Pauline D. Hess, Stephen T. Hess and Michael A. Hess through Atef A. Hanna, Representative.

2. LU/DMP-18-10-19

LO/DMP-16-10-19

A Resolution to approve the establishment of a Development Master Plan on an RPD zoned property containing approximately 9.45 acres located at the southwest corner of Belcher Road and Alderman Road in Palm Harbor; Page 72 of the Zoning Atlas, as being in Section 36, Township 27, Range 15, upon application of Taylor Morrison of Florida Inc. through Trent Stevenson and Isabelle Albert, Level Up and Genesis Halff, Representatives,

An Ordinance amending the Future Land Use Map of Pinellas County, Florida by changing the Land Use designation of approximately 9.45 acres located at the southwest corner of Belcher Road and Alderman Road in Palm Harbor located in Section 36, Township 27, Range 15; from Residential Suburban & Transportation/Utility Overlay to Residential Low & Transportation/Utility Overlay; and providing an effective date;

(Q) 2LO 19-1019.

A Resolution changing the Zoning classification of approximately 0.93 acre located at the southwest corner of Alternate U.S. Highway 19 North (Pinellas Avenue) and Wood Dove Avenue in unincorporated Tarpon Springs; page 1 of the Zoning Atlas, as being in Section 01, Township 27, Range 15; from RM, Multiple-Family Residential to C-1, Neighborhood Commercial; upon application of P & P Tampa Property LLC through Housh Ghovaee, Northside Engineering Inc.,

An Ordinance amending the Future Land Use Map of Pinellas County, Florida by changing the Land Use designation of approximately 0.93 acre located at the southwest corner of Alternate U.S. Highway 19 North (Pinellas Avenue) and Wood Dove Avenue in unincorporated Tarpon Springs located in Section 01, Township 27, Range 15; from Residential Low Medium to Commercial General; and providing an effective date.

(Q) Z/LU-21-10-19

A Resolution changing the Zoning classification of approximately 4.55 acres located on the south side of Anclote Road, 203 feet southeast of Wacassassa Street in unincorporated Tarpon Springs; page 3 of the Zoning Atlas, as being in Section 02, Township 27, Range 15; from R-E, Residential Estate, R-A, Residential Agriculture & R-4, One, Two & Three Family Residential Agriculture & R-4, One, Two & Three Family Residential to CR, Commercial Recreation; upon application of Hickory Point Land LLC through Craig Taraszki, Esquire, Johnson, Pope, Bokor, Ruppel & Burns LLP, Representative,

An Ordinance amending the Future Land Use Map of Pinellas County, Florida by changing the Land Use designation of approximately 4.55 acres located on the south side of Anclote Road, 203 feet southeast of Wacassassa Street in unincorporated Tarpon Springs located in Section 02, Township 27, Range 15; from Residential Low to Commercial Recreation; and providing an effective date.

(Q) Z/LU-22-10-19

(Q) ZLU-22-10-19

A Resolution changing the Zoning classification of approximately 0.22 acre located on the west side of Alternate U.S. Highway 19 North, 180 feet north of Crystal Beach Avenue in Crystal Beach (a portion of both parcels 35/27/15/09000/31/00100 and 35/27/15/1987/2081/0150); page 70 of the Zoning Atlas, as being in Section 35, Township 27, Range 15; from RM, Multi-Family Residential to C-2, General Commercial & Services; upon application of Alderman Crossings LLC through Gary A. Boucher PE, Ozona Engineering Inc.,

An Ordinance amending the Future Land Use Map of Pinellas County, Florida by changing the Land Use designation of approximately 0.22 acre located on the west side of Alternate U.S. Highway 19 North, 180 feet north of Crystal Beach Avenue in Crystal Beach located in Section 35, Township 27, Range 15; from Residential Urban to Commercial General; and providing an effective date.

In review of the Ordinances and Resolutions above, there may be modifications that arise at the public hearing and/or with other responsible parties.

Any written arguments, evidence, explanations, studies, reports, petitions or other documentation that an applicant, proponent or opponent wishes to be provided to the Board of County Commissioners for their consideration in support of, or in opposition to, any of the applications proposed above should be submitted to the attention of the Pinellas County Zonling Manager, 440 Court Street, Fourth Floor, Clearwater, Florida 33756. Materials must be submitted at least one week (7 days) in advance of the advertised hearing. Hard copy written comments must be submitted on 8½ × 11-inch paper.

The proposed Ordinance and Resolutions amending the Future Land Use Map, Zoning Atlas and on the establishment of a Development Master Plan can be inspected by the public in the Pinellas County Planning Department, Land Use and Zoning Division, located at 440 Court Street, Fourth Floor, Clearwater, Florida 33756, or at the Pinellas County Board Records Department, located at 315 Court Street, Fifth Floor, Clearwater, Iocated at 315 Court Street, Iocated at 315 Court Street, Iocated Action Street, Iocated Act

orida 33756. You can contact the Pinellas County Zoning Division at (727) 464-5047 or zoning@pinellascounty.org with any questions.

Persons are advised that, if they decide to appeal any decision made at this meeting/hearing, they will need a record of the proceedings, and, for such purpose, they may need to ensure that a verbatim record of the proceedings is made, which record includes the testimony and evidence upon which the appeal is to be based.

IF YOU ARE A PERSON WITH A DISABILITY WHO NEEDS ANY ACCOMMODATION IN ORDER TO PARTICIPATE IN THIS PROCEEDING, YOU ARE ENTITLED, AT NO COST TO YOU, TO THE PROVISION OF CERTAIN ASSISTANCE. WITHIN TWO (2) WORKING DAYS OF YOUR RECEIPT OF THIS NOTICE, PLEASE CONTACT THE OFFICE OF HUMAN RIGHTS, 400 SOUTH FORT HARRISON AVENUE, SUITE 500, CLEARWATER, FLORIDA 33756, (727) 464-4880 (VOICE), (727) 464-4062 (TDD).

KEN BURKE, CLERK TO THE BOARD OF COUNTY COMMISSIONERS By Norman D. Loy, Deputy Clerk



Subject:

FW: Notice of Public Hearing - BCC 11-12-19 - Proposed Amendments - Pinellas

Planning - Tampa Bay Times - 11-01-19 legal 30618

Attachments:

30618.pdf

From: Deirdre Almeida [mailto:dalmeida@tampabay.com]

Sent: Thursday, October 24, 2019 9:36 AM

To: Bachteler, James J < jbachteler@co.pinellas.fl.us>

Subject: RE: Notice of Public Hearing - BCC 11-12-19 - Proposed Amendments - Pinellas Planning - Tampa Bay Times - 11-

01-19 legal 30618

Good morning Jim,

I will forward proof as soon as available.

Thank you,



7300 Winter St., Brooksville, FL 34613

Direct 727-869-6276 Email: dalmeida@tampabay.com

Publishing in:

Citrus, Hernando, Pasco, Pinellas & Hillsborough

From: Bachteler, James J < jbachteler@co.pinellas.fl.us>

Sent: Thursday, October 24, 2019 9:16 AM

To: Deirdre Almeida < dalmeida@tampabay.com >

Cc: Bailey, Glenn <gbailey@co.pinellas.fl.us>; Vincent, Renea <<u>rvincent@co.pinellas.fl.us</u>>; Swearengen, Scott M <<u>sswearengen@co.pinellas.fl.us</u>>; Lugo, Jo A <<u>jlugo@co.pinellas.fl.us</u>>; Swinton, Tammy M <tswinton@co.pinellas.fl.us>

Subject: RE: Notice of Public Hearing - BCC 11-12-19 - Proposed Amendments - Pinellas Planning - Tampa Bay Times - 11-01-19

REQUEST FOR ADVERTISING OF NOTICE OF PUBLIC HEARING — Proposed Amendments to Land Use Map & Comprehensive Plan

TO: TAMPA BAY TIMES

ATTENTION: DEIRDRE ALMEIDA

BOARD OF COUNTY
COMMISSIONERS
ONE LAS COUNTY FLOR

2019 OCT 24 AM 10: 0

FROM: PINELLAS COUNTY BOARD RECORDS DEPARTMENT

ACCOUNT: 107095

SUBMITTAL DATE: 24 OCTOBER 2019

PUBLICATION DATE: FRIDAY, 1 NOVEMBER 2019
COUNTY EDITION: PINELLAS – Local/B Section

Good Morning, Tampa Bay Times:

Attached herewith is an *MS WORD* file for a **NOTICE OF PUBLIC HEARING** advertisement to be published in your **Friday**, **1 November 2019** issue.

Also attached is a **PDF** file for a **Map** to be incorporated into the advertisement.

This advertisement is to be published as a **2-column by 10 inch ad with an** <u>18 point header</u> (or quarter page if required for legibility.)

Do not print in the Legal Notices / Classifieds Section.

Please provide a **proof copy** for review when available, but **no later than** MONDAY Afternoon, 28 October 2019.

The proof should be representative of the layout of the ad copy provided, with the Map at the bottom right corner of the ad layout.

The Map is to be as legible as possible within the space allotted and with a <u>SINGLE</u> border. Please make certain that the ARROWS are correctly indicated on the Map.

*** <u>Indentations</u> should appear on the proof layout exactly as shown on the <u>MS WORD Document</u> submitted. ***

<u>Alignment</u> for text paragraphs is to be exactly as shown on the <u>MS WORD</u> Document submitted.

There should be no hyphenated wording.

Please <u>review</u> the proof <u>before</u> sending it to Pinellas County Board Records to ensure that it is <u>correct</u> for these requested parameters.

Please send the original **Affidavit of Publication** of the advertisement as it appears in the **final printed edition** of the paper and the advertisement **Invoice** to:

Norman D. Loy, Deputy Clerk Pinellas County Board Records Department 315 Court Street, Fifth Floor Clearwater, Florida 33756



RECEIVED POARD OF

- Ad Proof -

7019 OCT 24 AM IO: 06

10/24/2019

Order Confirmation

COMMISSIONERS PINELLAS COUNTY FLORIDA

Ad Order Number

Customer

Payor Customer

0000030618

BOARD RECORDS DEPARTMENT

BOARD RECORDS DEPARTMENT

PO Number

Sales Rep.

Customer Account

Payor Account

Ordered By

dalmeida

107095

107095

.Jim

EMail

Customer Address

Payor Address

Customer Fax

dalmeida@tampabay.com

315 COURT ST 5TH FLOOR CLEARWATER FL 33756 USA 315 COURT ST 5TH FLOOR CLEARWATER FL 33756 USA 7274644716 **Customer EMail**

Order Taker dalmeida

Customer Phone

Payor Phone

BoardRecords@co.pinellas.fl.us

Order Source

7274643464

7274643464

Special Pricing

Tear Sheets

Proofs

Affidavits

Blind Box

Promo Type

Materials

Invoice

Invoice Text

Ad Order Notes

Amendments

Net Amount \$1,141.00 **Tax Amount** \$0.00 **Total Amount**

\$1,141.00

Payment Method

Payment Amount

\$0.00

Amount Due \$1,141.00

Ad Number

Ad Type

Production Method

Production Notes

ROP Legal Display 0000030618-01

External In House

External Ad Number

Ad Attributes

Ad Released No

Pick Up

Ad Size

Color

2 X 10.00"

Run Date Product **Placement**

Position

Zone LB-Pinellas

Tampa Bay Times 11/01/2019

Local B

Any Local B

From: Bachteler, James J

Sent: Thursday, October 24, 2019 9:16 AM

To: Deirdre Almeida

Cc: Bailey, Glenn; Vincent, Renea; Swearengen, Scott M; Loy, Norman; Lugo, Jo A; Swinton,

Tammy M

Subject: RE: Notice of Public Hearing - BCC 11-12-19 - Proposed Amendments - Pinellas

Planning - Tampa Bay Times - 11-01-19

Attachments: BCC_111219_NoticePublicHearing_ProposedAmendments_PlanningZoning_TBT_

110....docx; BCC_111219_Planning_Ad_Map.pdf

Tracking: Recipient Read

Deirdre Almeida

Bailey, Glenn Read: 10/24/2019 9:18 AM

Vincent, Renea

 Swearengen, Scott M
 Read: 10/24/2019 9:21 AM

 Loy, Norman
 Read: 10/24/2019 9:20 AM

Lugo, Jo A

Swinton, Tammy M

REQUEST FOR ADVERTISING OF NOTICE OF PUBLIC HEARING – Proposed Amendments to Land Use Map & Comprehensive Plan

TO: TAMPA BAY TIMES

ATTENTION: DEIRDRE ALMEIDA

FROM: PINELLAS COUNTY BOARD RECORDS DEPARTMENT

ACCOUNT: 107095

SUBMITTAL DATE: 24 OCTOBER 2019

PUBLICATION DATE: FRIDAY, 1 NOVEMBER 2019
COUNTY EDITION: PINELLAS – Local/B Section

Good Morning, Tampa Bay Times:

Attached herewith is an **MS WORD** file for a **NOTICE OF PUBLIC HEARING** advertisement to be published in your **Friday**, **1 November 2019** issue.

Also attached is a **PDF** file for a **Map** to be incorporated into the advertisement.

This advertisement is to be published as a 2-column by 10 inch ad with an 18 point header

(or quarter page if required for legibility.)

Do not print in the Legal Notices / Classifieds Section.

Please provide a **proof copy** for review when available, but **no later than MONDAY Afternoon, 28 October 2019**.

The proof should be representative of the layout of the ad copy provided, with the Map at the bottom right corner of the ad layout.

The Map is to be as legible as possible within the space allotted and with a <u>SINGLE</u> border. Please make certain that the ARROWS are correctly indicated on the Map.

*** <u>Indentations</u> should appear on the proof layout exactly as shown on the <u>MS WORD Document</u> submitted. ***

<u>Alignment</u> for text paragraphs is to be exactly as shown on the <u>MS WORD</u> Document submitted.

There should be no hyphenated wording.

Please <u>review</u> the proof <u>before</u> sending it to Pinellas County Board Records to ensure that it is correct for these requested parameters.

Please send the original **Affidavit of Publication** of the advertisement as it appears in the **final printed edition** of the paper and the advertisement **Invoice** to:

Norman D. Loy, Deputy Clerk Pinellas County Board Records Department 315 Court Street, Fifth Floor Clearwater, Florida 33756

Thank You for your assistance in the publication of this advertisement.

James Bachteler

Deputy Clerk / Senior Records Specialist
Pinellas County Board Records
Office of Ken Burke, Clerk of the Circuit Court and Comptroller
315 Court Street, Fifth Floor, Clearwater, Florida 33756
(727) 464-4749
www.mypinellasclerk.org

PROPOSED AMENDMENTS TO THE PINELLAS COUNTY FUTURE LAND USE MAP, ZONING ATLAS, AND THE ESTABLISHMENT OF A DEVELOPMENT MASTER PLAN

The Pinellas County Board of County Commissioners proposes to adopt the following Ordinances and Resolutions amending the Pinellas County Future Land Use Map, Zoning Atlas and on the establishment of a Development Master Plan. A public hearing on the Ordinances and Resolutions will be held on **Tuesday**, **November 12**, **2019** at **9:30 a.m.** in the County Commission Assembly Room, Fifth Floor, Pinellas County Courthouse, 315 Court Street, Clearwater, Florida 33756.

Interested parties may appear at the hearing and be heard regarding the proposed Ordinances and Resolutions:

A. PROPOSED ORDINANCES AND RESOLUTIONS AMENDING THE FUTURE LAND USE MAP, ZONING ATLAS, AND THE ESTABLISHMENT OF A DEVELOPMENT MASTER PLAN:

1. (Q) Z-17-10-19

A Resolution changing the Zoning classification of approximately 4.02 acres located at the northwest corner of Tampa Road and Riviere Road in Palm Harbor; page 585 of the Zoning Atlas, as being in Section 07, Township 28, Range 16; from R-A, Residential Agriculture & R-R, Rural Residential to LI, Limited Institutional; upon application of Donald E. Hess, Pauline D. Hess, Stephen T. Hess and Michael A. Hess through Atef A. Hanna, Representative.

2. LU/DMP-18-10-19

A Resolution to approve the establishment of a Development Master Plan on an RPD zoned property containing approximately 9.45 acres located at the southwest corner of Belcher Road and Alderman Road in Palm Harbor; Page 72 of the Zoning Atlas, as being in Section 36, Township 27, Range 15; upon application of Taylor Morrison of Florida Inc. through Trent Stevenson and Isabelle Albert, Level Up and Genesis Halff, Representatives,

and

An Ordinance amending the Future Land Use Map of Pinellas County, Florida by changing the Land Use designation of approximately 9.45 acres located at the southwest corner of Belcher Road and Alderman Road in Palm Harbor located in Section 36, Township 27, Range 15; from Residential Suburban & Transportation/Utility Overlay to Residential Low & Transportation/Utility Overlay; and providing an effective date;

3. (Q) Z/LU-19-10-19

A Resolution changing the Zoning classification of approximately 0.93 acre located at the southwest corner of Alternate U.S. Highway 19 North (Pinellas Avenue) and Wood Dove Avenue in unincorporated Tarpon Springs; page 1 of the Zoning Atlas, as being in Section 01, Township 27, Range 15; from RM, Multiple-Family Residential to C-1, Neighborhood Commercial; upon application of P & P Tampa Property LLC through Housh Ghovaee, Northside Engineering Inc.,

and

An Ordinance amending the Future Land Use Map of Pinellas County, Florida by changing the Land Use designation of approximately 0.93 acre located at the southwest corner of Alternate U.S. Highway 19 North (Pinellas Avenue) and Wood Dove Avenue in unincorporated Tarpon Springs located in Section 01, Township 27, Range 15; from Residential Low Medium to Commercial General; and providing an effective date.

4. **(Q)** Z/LU-21-10-19

A Resolution changing the Zoning classification of approximately 4.55 acres located on the south side of Anclote Road, 203 feet southeast of Wacassassa Street in unincorporated Tarpon Springs; page 3 of the Zoning Atlas, as being in Section 02, Township 27, Range 15; from R-E, Residential Estate, R-A, Residential Agriculture & R-4, One, Two & Three Family Residential to CR, Commercial Recreation; upon application of Hickory Point Land LLC through Craig Taraszki, Esquire, Johnson, Pope, Bokor, Ruppel & Burns LLP, Representative,

and

An Ordinance amending the Future Land Use Map of Pinellas County, Florida by changing the Land Use designation of approximately 4.55 acres located on the south side of Anclote Road, 203 feet southeast of Wacassassa Street in unincorporated Tarpon Springs located in Section 02, Township 27, Range 15; from Residential Low to Commercial Recreation; and providing an effective date.

5. (Q) Z/LU-22-10-19

A Resolution changing the Zoning classification of approximately 0.22 acre located on the west side of Alternate U.S. Highway 19 North, 180 feet north of Crystal Beach Avenue in Crystal Beach (a portion of both parcels 35/27/15/00000/310/0100 and 35/27/15/19872/081/0150); page 70 of the Zoning Atlas, as being in Section 35, Township 27, Range 15; from RM, Multi-Family Residential to C-2, General Commercial & Services; upon application of Alderman Crossings LLC through Gary A. Boucher PE, Ozona Engineering Inc., and

An Ordinance amending the Future Land Use Map of Pinellas County, Florida by changing the Land Use designation of approximately 0.22 acre located on the west side of Alternate U.S. Highway 19 North, 180 feet north of Crystal Beach Avenue in Crystal Beach located in Section 35, Township 27, Range 15; from Residential Urban to Commercial General; and providing an effective date.

In review of the Ordinances and Resolutions above, there may be modifications that arise at the public hearing and/or with other responsible parties.

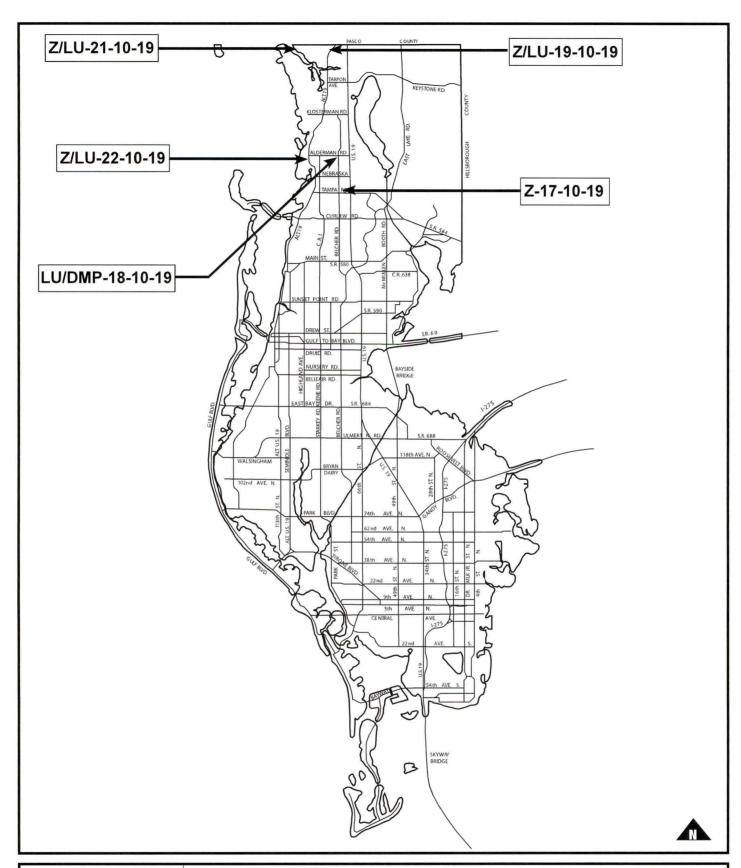
Any written arguments, evidence, explanations, studies, reports, petitions or other documentation that an applicant, proponent or opponent wishes to be provided to the Board of County Commissioners for their consideration in support of, or in opposition to, any of the applications proposed above should be submitted to the attention of the Pinellas County Zoning Manager, 440 Court Street, Fourth Floor, Clearwater, Florida 33756. Materials must be submitted at least one week (7 days) in advance of the advertised hearing. Hard copy written comments must be submitted on $8\frac{1}{2} \times 11$ -inch paper.

The proposed Ordinance and Resolutions amending the Future Land Use Map, Zoning Atlas and on the establishment of a Development Master Plan can be inspected by the public in the Pinellas County Planning Department, Land Use and Zoning Division, located at 440 Court Street, Fourth Floor, Clearwater, Florida 33756, or at the Pinellas County Board Records Department, located at 315 Court Street, Fifth Floor, Clearwater, Florida 33756. You can contact the Pinellas County Zoning Division at (727) 464-5047 or zoning@pinellascounty.org with any questions.

Persons are advised that, if they decide to appeal any decision made at this meeting/hearing, they will need a record of the proceedings, and, for such purpose, they may need to ensure that a verbatim record of the proceedings is made, which record includes the testimony and evidence upon which the appeal is to be based.

IF YOU ARE A PERSON WITH A DISABILITY WHO NEEDS ANY ACCOMMODATION IN ORDER TO PARTICIPATE IN THIS PROCEEDING, YOU ARE ENTITLED, AT NO COST TO YOU, TO THE PROVISION OF CERTAIN ASSISTANCE. WITHIN TWO (2) WORKING DAYS OF YOUR RECEIPT OF THIS NOTICE, PLEASE CONTACT THE OFFICE OF HUMAN RIGHTS, 400 SOUTH FORT HARRISON AVENUE, SUITE 500, CLEARWATER, FLORIDA 33756, (727) 464-4880 (VOICE), (727) 464-4062 (TDD).

KEN BURKE, CLERK TO THE BOARD OF COUNTY COMMISSIONERS By Norman D. Loy, Deputy Clerk





PINELLAS COUNTY

PLANNING DEPARTMENT ZONING DIVISION

From: Swinton, Tammy M

Sent: Tuesday, October 22, 2019 7:58 AM

To: Bachteler, James J; Bailey, Glenn; Deweese, Janice; Johnson, Krista; Loy, Norman; Lyon,

Blake G; Mandilk, Jean M; Schoderbock, Michael; Smitke, Arlene L; Stowers, Jake; Swearengen, Scott M; Vincent, Renea; Young, Bernie C; Whisennant, Denise A

Subject: BCC Ad/Map/In-house agenda - Nov 12th meeting

Attachments: 11-12-19 BCC Ad.docx; BCC Ad Map 2019.pdf; 11-12-19 BCC Agenda (in-house).pdf

Tammy Swinton
Pinellas County Planning Dept
Phone (727) 464-3583
tswinton@pinellascounty.org

(Tell us how we are doing!)
www.pinellascounty.org/surveys/plan

Follow Pinellas County:



All government correspondence is subject to the public records law.

PROPOSED AMENDMENTS TO THE PINELLAS COUNTY FUTURE LAND USE MAP, ZONING ATLAS, AND THE ESTABLISHMENT OF A DEVELOPMENT MASTER PLAN

The Pinellas County Board of County Commissioners proposes to adopt the following Ordinances and Resolutions amending the Pinellas County Future Land Use Map, Zoning Atlas and on the establishment of a Development Master Plan. A public hearing on the Ordinances and Resolutions will be held on Tuesday **November 12, 2019 at 9:30 a.m.** in the County Commission Assembly Room, Fifth Floor, Pinellas County Courthouse, 315 Court Street, Clearwater, Florida 33756.

Interested parties may appear at the hearing and be heard regarding the proposed Ordinances and Resolutions:

A. PROPOSED ORDINANCES AND RESOLUTIONS AMENDING THE FUTURE LAND USE MAP, ZONING ATLAS, AND THE ESTABLISHMENT OF A DEVELOPMENT MASTER PLAN:

1. (Q) Z-17-10-19

A Resolution changing the Zoning classification of approximately 4.02 acres located at the northwest corner of Tampa Road and Riviere Road in Palm Harbor; page 585 of the Zoning Atlas, as being in Section 07, Township 28, Range 16; from R-A, Residential Agriculture & R-R, Rural Residential to LI, Limited Institutional; upon application of Donald E. Hess, Pauline D. Hess, Stephen T. Hess & Michael A. Hess through Atef A. Hanna, Representative.

2. LU/DMP-18-10-19

A Resolution to approve an establishment of a Development Master Plan on an RPD zoned property containing approximately 9.45 acres located at the southwest corner of Belcher Road and Alderman Road in Palm Harbor; Page 72 of the Zoning Atlas, as being in Section 36, Township 27, Range 15; upon application of Taylor Morrison of Florida, Inc. through Trent Stevenson and Isabelle Albert, Level Up and Genesis Halff, Representatives,

and

An Ordinance amending the Future Land Use Map of Pinellas County, Florida by changing the Land Use designation of approximately 9.45 acres located at the southwest corner of Belcher Road and Alderman Road in Palm Harbor located in Section 36, Township 27, Range 15; from Residential Suburban & Transportation/Utility Overlay to Residential Low & Transportation/Utility Overlay; and providing an effective date;

3. (Q) Z/LU-19-10-19

A Resolution changing the Zoning classification of approximately 0.93 acre located at the southwest corner of US Alternate 19 (Pinellas Avenue) and Wood Dove Avenue in unincorporated Tarpon Springs; page 1 of the Zoning Atlas, as being in Section 01, Township 27, Range 15; from RM, Multiple-Family Residential to C-1, Neighborhood Commercial; upon application of P & P Tampa Property, LLC through Housh Ghovaee, Northside Engineering, Inc.,

and

An Ordinance amending the Future Land Use Map of Pinellas County, Florida by changing the Land Use designation of approximately 0.93 acre located at the southwest corner of US Alternate 19 (Pinellas Avenue) and Wood Dove Avenue in unincorporated Tarpon Springs located in Section 01, Township 27, Range 15; from Residential Low Medium to Commercial General; and providing an effective date.

4. (Q) Z/LU-21-10-19

A Resolution changing the Zoning classification of approximately 4.55 acres located on the south side of Anclote Road, 203 feet southeast of Wacassassa Street in unincorporated Tarpon Springs; page 3 of the Zoning Atlas, as being in Section 02, Township 27, Range 15; from R-E, Residential Estate, R-A, Residential Agriculture & R-4, One, Two & Three Family Residential to CR, Commercial Recreation; upon application of Hickory Point Land, LLC through Craig Taraszki, Esquire, Johnson, Pope, Bokor, Ruppel & Burns, LLP, Representative,

and

An Ordinance amending the Future Land Use Map of Pinellas County, Florida by changing the Land Use designation of approximately 4.55 acres located on the south side of Anclote Road, 203 feet southeast of Wacassassa Street in unincorporated Tarpon Springs located in Section 02, Township 27, Range 15; from Residential Low to Commercial Recreation; and providing an effective date.

5. (Q) Z/LU-22-10-19

A Resolution changing the Zoning classification of approximately 0.22 acre located on the west side of Alt 19, 180 ft. north of Crystal Beach Avenue in Crystal Beach (a portion of both parcels 35/27/15/00000/310/0100 & 35/27/15/19872/081/0150); page 70 of the Zoning Atlas, as being in Section 35, Township 27, Range 15; from RM, Multi-Family Residential to C-2, General Commercial & Services; upon application of Alderman Crossings, LLC through Gary A. Boucher, P. E., Ozona Engineering, Inc., and

An Ordinance amending the Future Land Use Map of Pinellas County, Florida by changing the Land Use designation of approximately 0.22 acre located on the west side of Alt 19, 180 ft. north of Crystal Beach Avenue in Crystal Beach located in Section 35, Township 27, Range 15; from Residential Urban to Commercial General; and providing an effective date.

In review of the Ordinances and Resolutions above, there may be modifications that arise at the public hearing and/or with other responsible parties.

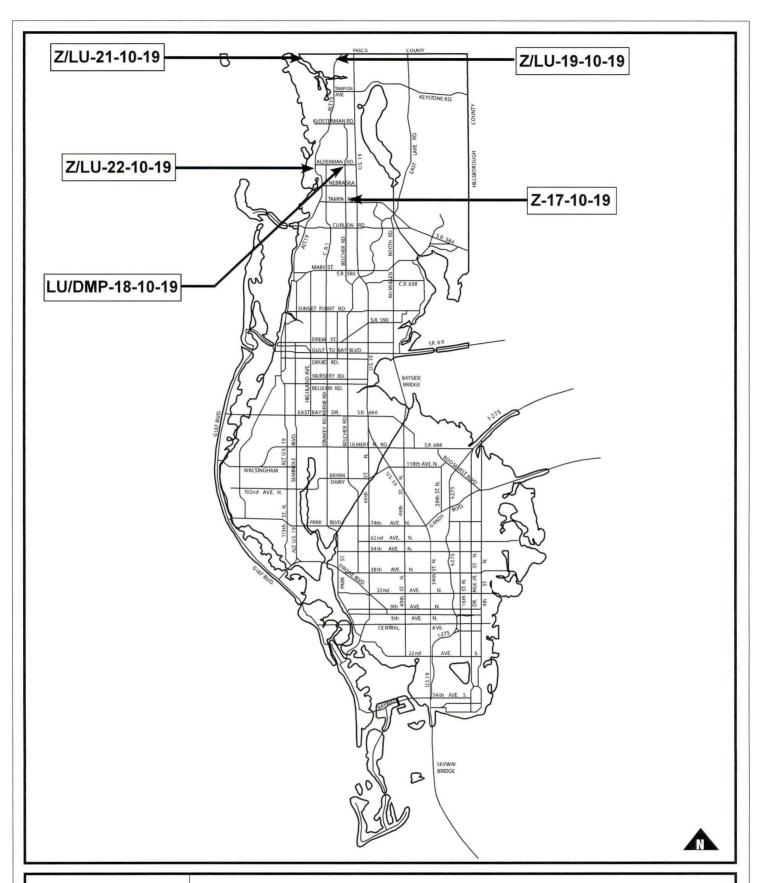
Any written arguments, evidence, explanations, studies, reports, petitions or other documentation that an applicant, proponent or opponent wishes to be provided to the Board of County Commissioners for their consideration in support of, or in opposition to, any of the applications proposed above should be submitted to the attention of the Pinellas County Zoning Manager, 440 Court Street, Fourth Floor, Clearwater, Florida 33756. Materials must be submitted at least one week (7 days) in advance of the advertised hearing. Hard copy written comments must be submitted on $8\frac{1}{2} \times 11$ -inch paper.

The proposed Ordinance and Resolutions amending the Future Land Use Map, Zoning Atlas and on the establishment of a Development Master Plan can be inspected by the public in the Pinellas County Planning Department, Land Use and Zoning Division, located at 440 Court Street, Fourth Floor, Clearwater, Florida 33756, or at the Pinellas County Board Records Department, located at 315 Court Street, Fifth Floor, Clearwater, Florida 33756. You can contact the Pinellas County Zoning Division at (727) 464-5047 or zoning@pinellascounty.org with any questions.

Persons are advised that, if they decide to appeal any decision made at this meeting/hearing, they will need a record of the proceedings, and, for such purpose, they may need to ensure that a verbatim record of the proceedings is made, which record includes the testimony and evidence upon which the appeal is to be based.

IF YOU ARE A PERSON WITH A DISABILITY WHO NEEDS ANY ACCOMMODATION IN ORDER TO PARTICIPATE IN THIS PROCEEDING, YOU ARE ENTITLED, AT NO COST TO YOU, TO THE PROVISION OF CERTAIN ASSISTANCE. WITHIN TWO (2) WORKING DAYS OF YOUR RECEIPT OF THIS NOTICE, PLEASE CONTACT THE OFFICE OF HUMAN RIGHTS, 400 SOUTH FORT HARRISON AVENUE, SUITE 500, CLEARWATER, FLORIDA 33756, (727) 464-4880 (VOICE), (727) 464-4062 (TDD).

KEN BURKE, CLERK TO THE BOARD OF COUNTY COMMISSIONERS By Norman D. Loy, Deputy Clerk





PINELLAS COUNTY

PLANNING DEPARTMENT ZONING DIVISION

REQUEST FOR ADVERTISING FORM

Phone No. 464-8200 Fax No. 464-8201

To: **Board Records** FROM: Tammy Swinton, Planning Department REGARDING: November 12, 2019 BCC Hearing DATE: October 22, 2019 Yes _X_ No ____ AD COPY ATTACHED: WITH MAP Yes ____ No _X__ REQUIRES SPECIAL HANDLING: **NEWSPAPER:** Tampa Bay Times X $DATE(\underline{S})$ TO APPEAR: **November 1, 2019** 2 COLUMN BY 10 INCH AD (or quarter-page ad if SIZE OF AD: necessary for legibility) SIZE OF HEADER: 18 Point Header SIZE OF PRINT: N/A SPECIAL INSTRUCTIONS: Do Not Print in Legal/Classified Section

cc: Glenn Bailey, Planning Department
Renea Vincent, Planning Department
Michael Schoderbock, Planning Department
Tammy Swinton, Planning Department
Denise Whisennant, Planning Department

BCC HEARING NOVEMBER 12, 2019

- A. PROPOSED ORDINANCES AND RESOLUTIONS AMENDING THE FUTURE LAND USE MAP, ZONING ATLAS, AND AN ESTABLISHMENT OF A DEVELOPMENT MASTER PLAN:
- 1. (Q) Z-17-10-19 (Donald E., Pauline D., Stephen T. & Michael A. Hess) (BCC ID #19-1899A)

A request for a zoning change from R-A, Residential Agriculture & R-R, Rural Residential to LI, Limited Institutional on approximately 4.02 acres located at the northwest corner of Tampa Road and Riviere Road in Palm Harbor.

2. LU/DMP-18-10-19 (Taylor Morrison of Florida, Inc.) (BCC ID #19-1900A)

A request for a land use change from Residential Suburban & Transportation/Utility Overlay to Residential Low & Transportation/Utility Overlay and an establishment of a Development Master Plan on an RPD zoned property on approximately 9.45 acres located at the southwest corner of Belcher Road and Alderman Road in Palm Harbor.

- 3. (Q) Z/LU-19-10-19 (P & P Tampa Property, LLC) (BCC ID #19-1901A)
 A request for a zoning change from RM, Multiple-Family Residential to C-1, Neighborhood Commercial and a land use change from Residential Low Medium to Commercial General on approximately 0.93 acre located at the southwest corner of US Alternate 19 (Pinellas Avenue) and Wood Dove Avenue in unincorporated Tarpon Springs (a portion of 01/27/15/29055/000/1080).
- 4. (Q) Z/LU-21-10-19 (Hickory Point Land, LLC) (BCC ID #19-1902A) A request for a zoning change from R-E, Residential Estate, R-A, Residential Agriculture and R-4, One, Two & Three Family Residential to CR, Commercial Recreation and a land use change from Residential Low to Commercial Recreation on approximately 4.55 acres located on the south side of Anclote Road, 203 feet southeast of Wacassassa Street in unincorporated Tarpon Springs.
- 5. (Q) Z/LU-22-10-19 (Alderman Crossings, LLC) (BCC ID #19-1903A)
 A request for a zoning change from RM, Multi-Family Residential to C-2, General Commercial & Services and a land use change from Residential Urban to Commercial General on approximately 0.22 acre located on the west side of Alt 19, 180 ft. north of Crystal Beach Avenue in Crystal Beach (a portion of both parcels 35/27/15/00000/310/0100 & 35/27/15/19872/081/0150).