
# Pinellas/Duke Energy Florida Trail

North Loop Segment Project Update



June 20, 2019
Pinellas County Public Works Transportation





# Pinellas County

# Why Build Trails? Pinellas Trail History

- Abandoned Rail Line
- Utilities Corridor
- Pinellas Trail Loop











#### **Pedestrian Crossings**

- Overpass
- Signalized Intersection
- Rectangular Rapid Flashing Beacon
- Crosswalk







#### At-Grade Signalized Intersections Comparable to Proposed Trail Crossings at SR 580 and Curlew Road

Location	Trail Crossings	Average Daily Traffic	Total Crashes	
Curlew Rd + Alt U.S. 19	2	34,900 (combined)	2	
East Lake Rd + Keystone Rd	2	60,075	0	
Gulf to Bay Blvd + Coachman Rd	1	55,500	0	
Drew St + Coachman Rd	1	32,386	0	
East Lake Rd + Village Center Dr	1	64,000	3	

<sup>\*</sup>There are 17 total at-grade signalized intersections along the trail.

The five listed above represent similar intersections to SR 580.





#### **North Trail Loop**

- Enterprise Road to John Chesnut Senior Park
- Adds 6.8 Miles of New Trail
- Sun Trail Funding \$5.7 Million
- Penny for Pinellas \$3 Million










#### **Trail Alignment Factors**

- Duke Energy Corridor
- Maximize Safety
- Connections to Destinations
- Ease of Constructability
- Cost Effective







#### **Trail Alignments Considered**

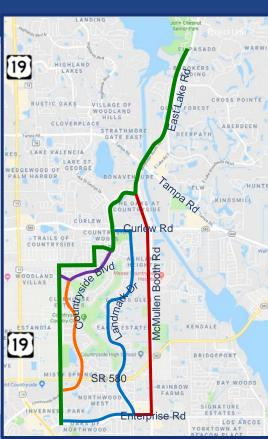
#### EXHIBIT 4-2: ALTERNATIVE EVALUATION MATRIX



	Progress Energy Corridor Northside Meadow Drive Wood		Countryside Blvd		Landmark Dr	
Criteria	Option	Option	West	East	West	East
Type of Facility	Trail	Trail	Sidepath	Sidepath	Sidepath	Sidepath
Major Street Crossing	3	3	3	3	2	5
No. of Cross Streets	25	15	33	26	41	28
No. of Driveways	2	2	2	2	22	8
Length (FT)	23,760	24,820	29,570	29,570	31,150	31,150
Buffer Strip	Very Large	Very Large	Some	Some	Some	Some
				Varies: 8,100		
Traffic Volume	8,100	8,100	- 39,800	- 39,800	- 35,400	- 35,400
Posted Speed	30 MPH	30 MPH	30-45 MPH	30-45 MPH	35-45 MPH	35-45 MPH
			Possibly	Possibly	Possibly	Possibly
Easement Acquisition	Minor	Minor	Minor	Minor	Minor	Minor
Destruction of Valuable Trees	No	No	Yes	Yes	Yes	Yes
Issues with Bank Slope	No	No	Less	Less	More	More
Shade Trees	No	No	Yes	Yes	Yes	Yes
Relocation of Utilities	No	No	Minor	Minor	Minor	Minor
					Heritage	Heritage
					Church	Church
					Forest Run	Forest Run
					Park	Park
Adjacent Special Land Uses			Countryside	Countryside	Davis	Davis
Aujacenii Special Lanu Oses			Mall	Mall	Elementary	Elementary
	Countryside	Countryside	Countryside	Countryside	School	School
	Mall	Mall	Library	Library	Chi Chi	Chi Chi
	Countryside	Countryside	Countryside	Countryside	Rodriguez	Rodriguez
	Rec Center	Rec Center	Country Club	Country Club	Golf Club	Golf Club



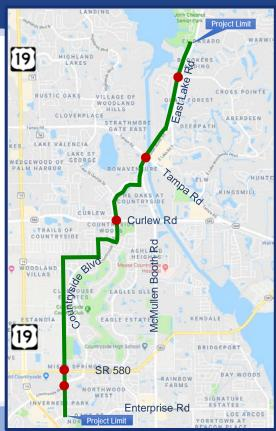
Source: Adopted from a Pinellas County Table dated 3/23/2007.





#### **Larger Trail Crossings at Traffic Signals**

- Countryside Boulevard
- SR 580
- Curlew Road
- Tampa Road
- Boot Ranch Boulevard







#### **Signals Around Mall**

- Proposed Trail
- Proposed Signals
- Proposed RRFB
- Existing Signals







#### **Countryside Boulevard**

- Annual Average Daily Traffic (AADT) 22,500
- New Full Signalized Intersection
- Partner with City of Clearwater
- Turn restrictions with trail crossing activation







#### **SR 580**

- AADT 39,000
- New Full Signalized Intersection
- Partner with FDOT
- Overpass
  - Cost
  - Funding
- Turn restrictions with trail crossing activation



Example: Pinellas Trail at 102nd Ave



#### **Curlew Road**

- AADT 39,500
- Existing Full Signalized Intersection
- Turn restrictions with trail crossing activation







#### **Tampa Road**

- AADT 43,481
- Existing Full Signalized Intersection
- Turn restrictions with trail crossing activation







#### **Boot Ranch Boulevard**

- Existing Full Signalized Intersection
- Turn restrictions with trail crossing activation







Rectangular Rapid Flashing Beacon

**Trail Crossings** 

- Enterprise Road
- Northside Drive
- Meadow Wood Drive
- Countryside Boulevard at Meadow Wood Drive
- Countryside Boulevard at Health Care Center





#### **Distance to Homes**

- Meadow Wood Drive
- Widening toward Roadway
- No Closer to Homes













#### **Distance to Homes**

- Duke Energy Corridor
- Edge of Trail 25 Feet from Property Line








#### Crime

- Related to Surrounding Area than Pinellas Trail
- Crime Rates are Lower on Trails than in Other Places – Industrial Areas, Shopping Centers, Parking Lots
- Patrolled Local Police, Auxiliary Rangers, and Trail Users





#### **Property Values**

 Property Owners and Real Estate Agents Feel that Trails Either Increase or Do Not Affect Home Values

 Desirable by Prospective Home Owners Who are Willing to Pay a Premium for Convenient Access to Healthy, Active Transportation Options


 Trails Near Commercial Areas have Brought Increased Profits





#### **Next Steps**

- Design Alternatives Complete
- 60% Plans Complete
- Guaranteed Maximum Price
- BCC to Approve NTP Spring 2019
- Project Construction to Begin Summer 2019









#### **Project Website**

www.pinellascounty.org/northloop

#### **Thank You**



