

Map 1 - Location

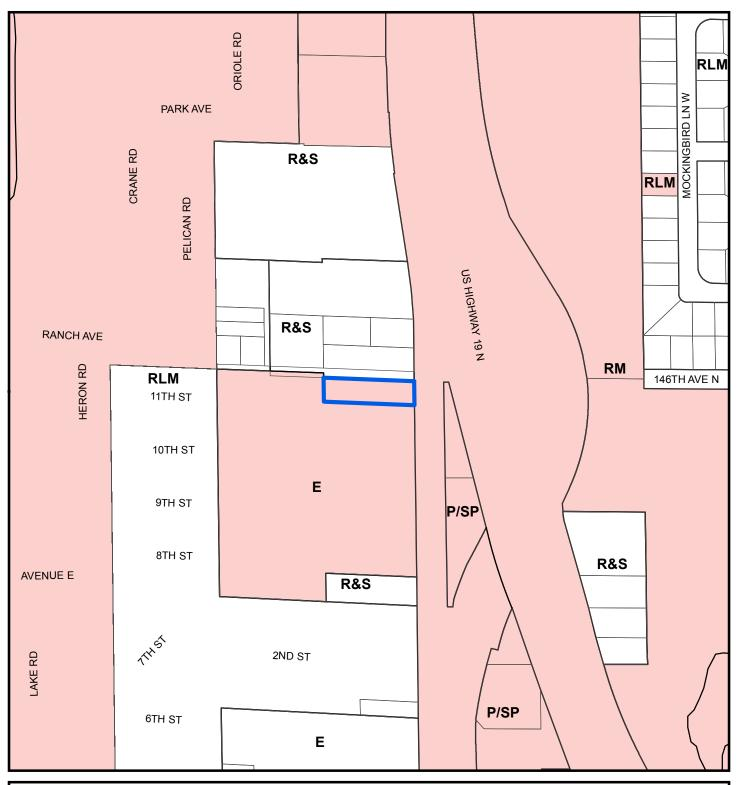
CASE #: CW19-09 FROM: Retail & Services AREA: 0.49 Acres

JURISDICTION: Largo TO: Employment

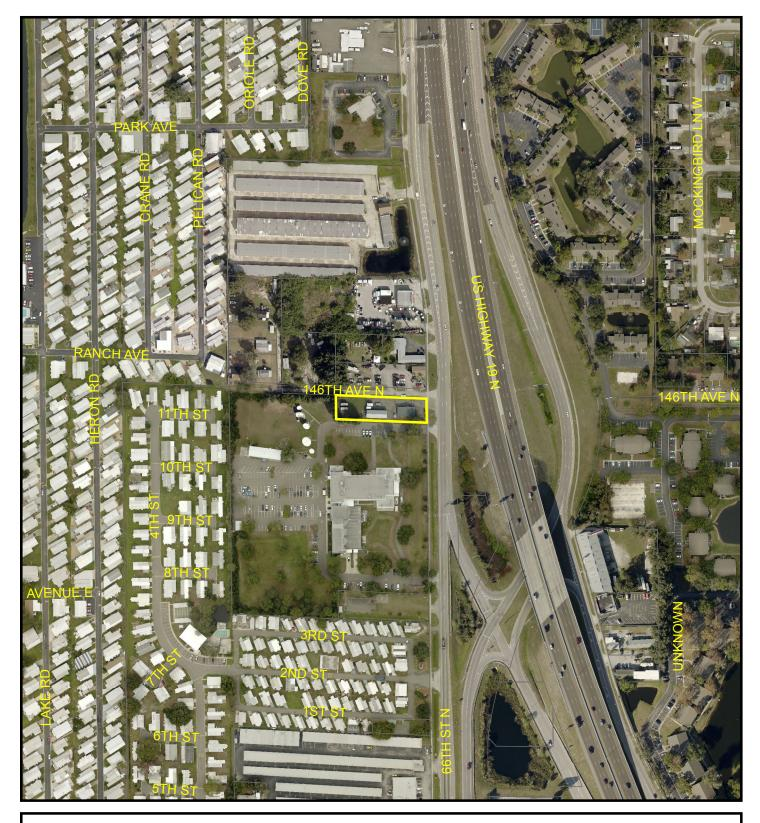












Map 3 - Aerial

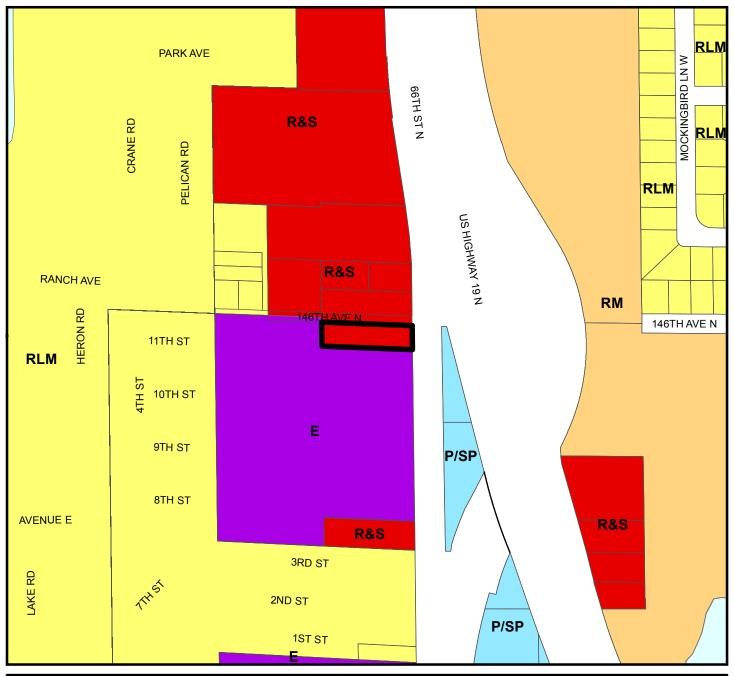
CASE #: CW19-09 FROM: Retail & Services AREA: 0.49 Acres

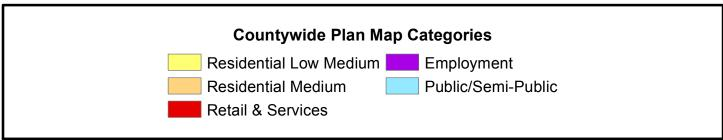
JURISDICTION: Largo TO: Employment





Feet 0 100 200 400






Map 4 - Current Countywide Plan Map

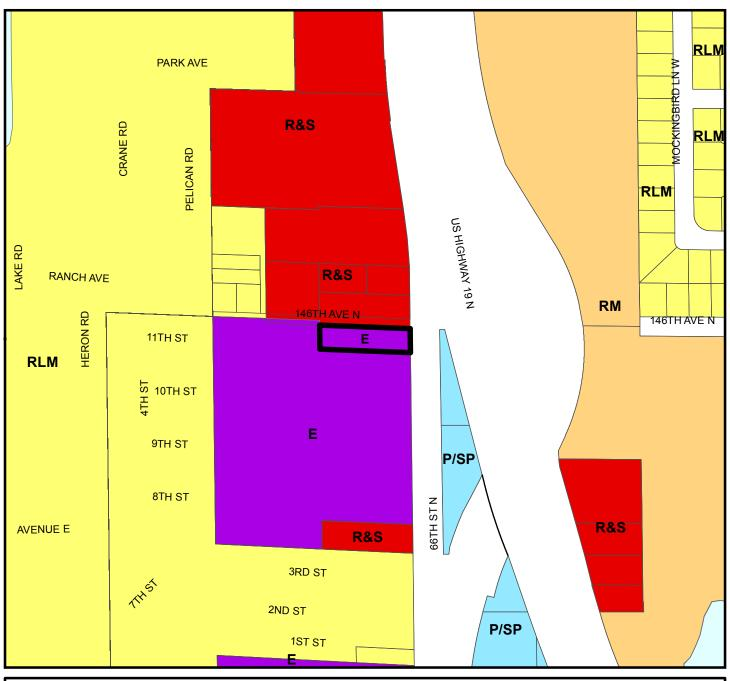
CASE #: CW19-09 FROM: Retail & Services AREA: 0.49 Acres

JURISDICTION: Largo TO: Employment











Map 5 - Proposed Countywide Plan Map

CASE #: CW19-09 FROM: Retail & Services AREA: 0.49 Acres

JURISDICTION: Largo TO: Employment





