

CITY OF CLEARWATER

Official Records & Legislative Services City Hall, 112 South Osceola Avenue, Clearwater, Florida 33756 Telephone (727) 562-4090 Fax (727) 562-4086

April 22, 2019

Mr. Charles Thomas Pinellas County Tax Collector 315 Court Street Clearwater, FL 33756

Dear Mr. Thomas:

Pursuant to Florida Statutes, Section 171.091, we have enclosed for filing a copy of Ordinance No.'s 9237-19, 9240-19 and 9243-19 passed and adopted by the City Council of the City of Clearwater on April 4, 2019, annexing certain properties into the municipal boundaries of the City of Clearwater.

When known, the property address is indicated in the title of the first page of each ordinance. If you have any questions, please call me at (727) 562-4099.

Very truly yours,

Susan Chase

Susan Chase Documents & Records Specialist

Enclosure(s)

Cc: Secretary of State Detzner - (Certified Copies)
State of FL, Exec Office of the Governor - Clyde Diao
State of FL, FL Legislative Office of Economic & Demographic
Research -Pam Schenker
Supervisor of Elections Office - Nicole Foglio
Pinellas County Property Appraiser - Mapping Department
County Administrator - Mark S. Woodard
Pinellas County Planning Dept. - Renea Vincent

ORDINANCE NO. 9237-19

AN ORDINANCE OF THE CITY OF CLEARWATER. FLORIDA. ANNEXING CERTAIN REAL PROPERTY LOCATED ON THE SOUTH SIDE OF JOHNS PARKWAY 400 APPROXIMATELY FEET WEST OF SOUTH BAYSHORE BOULEVARD WHOSE POST OFFICE ADDRESS IS 3143 JOHNS PARKWAY, CLEARWATER, FLORIDA 33759. INTO THE CORPORATE LIMITS OF THE CITY. AND REDEFINING THE BOUNDARY LINES OF THE CITY TO INCLUDE SAID ADDITION; PROVIDING AN EFFECTIVE DATE

WHEREAS, the owner of the real property described herein and depicted on the map attached hereto as Exhibit A have petitioned the City of Clearwater to annex the property into the City pursuant to Section 171.044, Florida Statutes, and the City has complied with all applicable requirements of Florida law in connection with this ordinance; now, therefore,

BE IT ORDAINED BY THE CITY COUNCIL OF THE CITY OF CLEARWATER, FLORIDA:

<u>Section 1</u>. The following-described property is hereby annexed into the City of Clearwater and the boundary lines of the City are redefined accordingly:

Lot 9, Johns Parkway Subdivision, a subdivision according to the plat thereof recorded at Plat Book 29, Page 41, in the Public Records of Pinellas County, Florida.

(ANX2019-01001)

.

The map attached as Exhibit A is hereby incorporated by reference.

Section 2. The provisions of this ordinance are found and determined to be consistent with the City of Clearwater Comprehensive Plan. The City Council hereby accepts the dedication of all easements, parks, rights-of-way and other dedications to the public, which have heretofore been made by plat, deed or user within the annexed property. The City Engineer, the City Clerk and the Planning and Development Director are directed to include and show the property described herein upon the official maps and records of the City.

Section 3. This ordinance shall take effect immediately upon adoption. The City Clerk shall file certified copies of this ordinance, including the map attached hereto, with the Clerk of the Circuit Court and with the County Administrator of Pinellas County, Florida, within 7 days after adoption, and shall file a certified copy with the Florida Department of State within 30 days after adoption.

PASSED ON FIRST READING

MAR 2 1 2019

PASSED ON SECOND AND FINAL READING AND ADOPTED

APR 0 4 2019

- georiencretekos

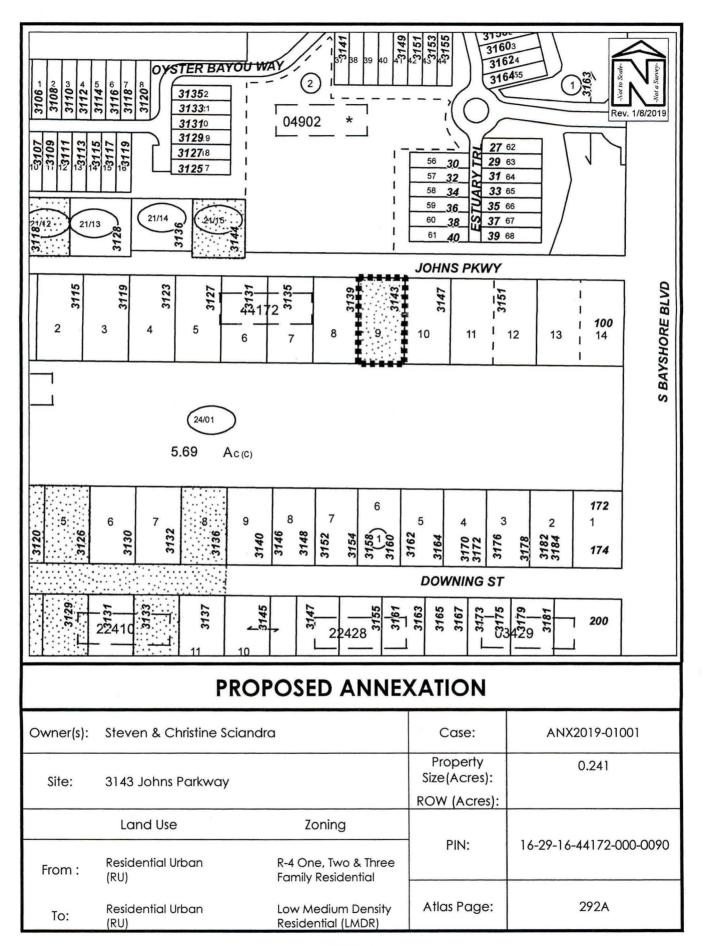
George N. Cretekos Mayor

Approved as to form:

Michael P. Fuino Assistant City Attorney

Attest:

Call PIAIMA)4 Rosemarie Call City Clerk



ORDINANCE NO. 9240-19

AN ORDINANCE OF THE CITY OF CLEARWATER, FLORIDA, ANNEXING CERTAIN UNADDRESSED REAL PROPERTY LOCATED APPROXIMATELY 820 FEET SOUTH OF GULF TO BAY BOULEVARD BETWEEN 2991 GULF TO BAY BOULEVARD AND OLD TAMPA BAY IN CLEARWATER, FLORIDA 33759, INTO THE CORPORATE LIMITS OF THE CITY, AND REDEFINING THE BOUNDARY LINES OF THE CITY TO INCLUDE SAID ADDITION; PROVIDING AN EFFECTIVE DATE.

WHEREAS, the owner of the real property described herein and depicted on the map attached hereto as Exhibit A has petitioned the City of Clearwater to annex the property into the City pursuant to Section 171.044, Florida Statutes, and the City has complied with all applicable requirements of Florida law in connection with this ordinance; now, therefore,

BE IT ORDAINED BY THE CITY COUNCIL OF THE CITY OF CLEARWATER, FLORIDA:

<u>Section 1</u>. The following-described property is hereby annexed into the City of Clearwater and the boundary lines of the City are redefined accordingly:

See attached Exhibit A for legal description.

(ANX2019-01002)

.

The map attached as Exhibit B is hereby incorporated by reference.

Section 2. The provisions of this ordinance are found and determined to be consistent with the City of Clearwater Comprehensive Plan. The City Council hereby accepts the dedication of all easements, parks, rights-of-way and other dedications to the public, which have heretofore been made by plat, deed or user within the annexed property. The City Engineer, the City Clerk and the Planning and Development Director are directed to include and show the property described herein upon the official maps and records of the City.

Section 3. This ordinance shall take effect immediately upon adoption. The City Clerk shall file certified copies of this ordinance, including the map attached hereto, with the Clerk of the Circuit Court and with the County Administrator of Pinellas County, Florida, within 7 days after adoption, and shall file a certified copy with the Florida Department of State within 30 days after adoption.

KEN BURKE, CLERK OF COURT AND COMPTROLLER PINELLAS COUNTY, FL INST# 2019116920 04/16/2019 08:56 AM OFF REC BK: 20500 PG: 1685-1688 DocType:GOV RECORDING: \$35.50

PASSED ON FIRST READING

PASSED ON SECOND AND FINAL READING AND ADOPTED

MAR 2 1 2019

APR 0 4 2019

-georiencie fetos

George N. Cretekos Mayor

Approved as to form:

Attest:

Murt

Michael P. Fuino Assistant City Attorney

Jessemari Call

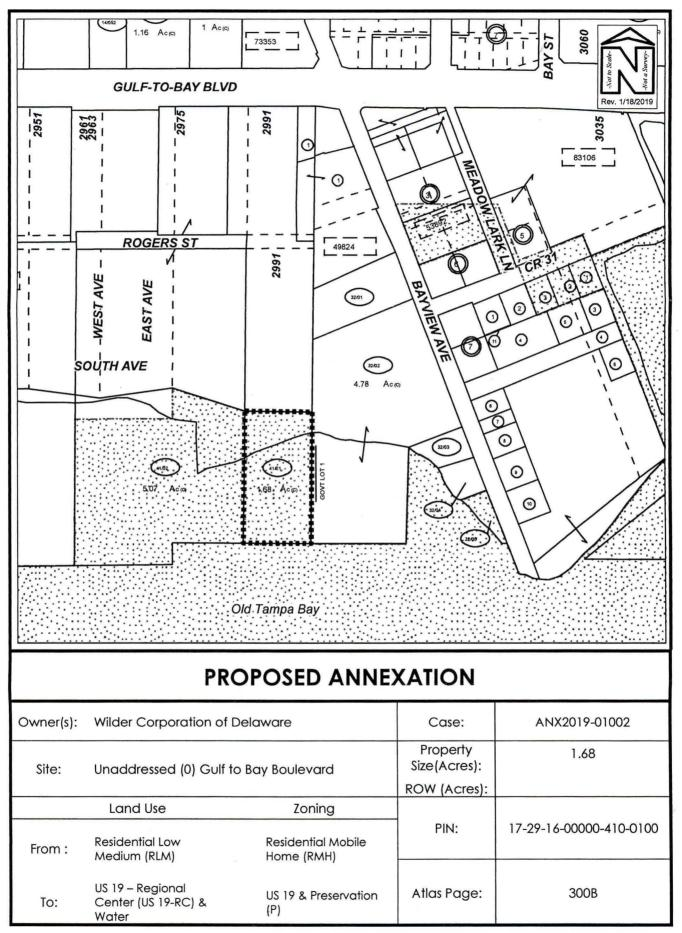
Rosemarie Call City Clerk



Exhibit A

Case: ANX2019-01002, 17-29-16-00000-410-0100

UNPLATTED UPLAND & SUBM LAND LYING S OF LOT 18 OF WM BROWN'S SUB OF BAYVIEW DESC FROM NE COR OF SE 1/4 OF SEC 17 TH S01DW 927FT (S) TO SE COR OF SD LOT 18 FOR POB TH S01DW 375FT(S) TO PNT 1298.44FT S OF E/W 1/2 SEC C/L TH N89DW 194.7 FT TH N01DE 372FT(S) TO SW COR OF SD LOT 18 TH E'LY 194.7FT TO POB CONT 1.68AC (C)



ORDINANCE NO. 9243-19

AN ORDINANCE OF THE CITY OF CLEARWATER, FLORIDA, ANNEXING CERTAIN REAL PROPERTIES LOCATED GENERALLY NORTH OF DREW STREET, SOUTH OF SR 590 AND WITHIN 1/4 MILE WEST OF NORTH MCMULLEN BOOTH ROAD, WHOSE POST OFFICE ADDRESSES ARE 3046 MERRILL AVENUE, 3035 TERRACE VIEW LANE, 3050 GLEN OAK AVENUE NORTH, 3012 AND 3020 LAKE VISTA DRIVE, 3023 GRAND VIEW AVENUE AND 3077 HOYT AVENUE, ALL WITHIN CLEARWATER, FLORIDA 33759 INTO THE CORPORATE LIMITS OF THE CITY, AND REDEFINING THE BOUNDARY LINES OF THE CITY TO INCLUDE SAID ADDITIONS; PROVIDING AN EFFECTIVE DATE.

WHEREAS, the owners of the real properties described herein and depicted on the map attached hereto as Exhibit B have petitioned the City of Clearwater to annex the properties into the City pursuant to Section 171.044, Florida Statutes, and the City has complied with all applicable requirements of Florida law in connection with this ordinance; now, therefore,

BE IT ORDAINED BY THE CITY COUNCIL OF THE CITY OF CLEARWATER, FLORIDA:

<u>Section 1</u>. The following-described properties are hereby annexed into the City of Clearwater and the boundary lines of the City are redefined accordingly:

See attached Exhibit A for Legal Descriptions.

(ANX2019-01003)

The map attached as Exhibit B are hereby incorporated by reference.

Section 2. The provisions of this ordinance are found and determined to be consistent with the City of Clearwater Comprehensive Plan. The City Council hereby accepts the dedication of all easements, parks, rights-of-way and other dedications to the public, which have heretofore been made by plat, deed or user within the annexed property. The City Engineer, the City Clerk and the Planning and Development Director are directed to include and show the property described herein upon the official maps and records of the City.

Section 3. This ordinance shall take effect immediately upon adoption. The City Clerk shall file certified copies of this ordinance, including the map attached hereto, with the Clerk of the Circuit Court and with the County Administrator of Pinellas County, Florida, within 7 days after adoption, and shall file a certified copy with the Florida Department of State within 30 days after adoption.

KEN BURKE, CLERK OF COURT AND COMPTROLLER PINELLAS COUNTY, FL INST# 2019116921 04/16/2019 08:56 AM OFF REC BK: 20500 PG: 1689-1692 DocType:GOV RECORDING: \$35.50

PASSED ON FIRST READING

PASSED ON SECOND AND FINAL READING AND ADOPTED

MAR 2 1 2019

APR 0 4 2019

- geogeneratikor

George N. Cretekos Mayor

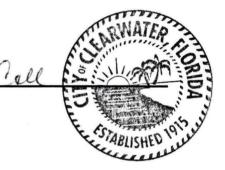
Approved as to form:

Attest:

Michar P.

1

Michael P. Fuino Assistant City Attorney Rosemarie Call City Clerk



Ordinance No. 9243-19

LEGAL DESCRIPTIONS ANX2019-01003

4

No. Parcel ID	Lot No., Block No.	Address
 09-29-16-45126-001-0120 09-29-16-45126-002-0100 09-29-16-45126-003-0160 09-29-16-45126-005-0080 09-29-16-45126-006-0040 	Lot 12, Block A Lot 10, Block B Lot 16, Block C Lot 8, Block E Lot 4 and a portion of Lot 5, Block F as further described in that certain deed recorded in the Official Records of Pinellas County, Florida	3046 Merrill Avenue 3035 Terrace View Lane 3050 Glen Oak Avenue North 3020 Lake Vista Drive 3012 Lake Vista Drive
6. 09-29-16-45126-008-0020	at Book 19201, Page 1822. Lot 2, Block H	3023 Grand View Avenue

The above in KAPOK TERRACE, as recorded in PLAT BOOK 36, PAGE 14 AND 15, of the Public Records of Pinellas County, Florida.

No. Parcel ID	Lot No., Block No.	Address
7. 09-29-16-45144-010-0020	Lot 2, Block J	3077 Hoyt Avenue

The above in KAPOK TERRACE FIRST ADDITION, as recorded in PLAT BOOK 49, PAGE 48, of the Public Records of Pinellas County, Florida.

283A	Atlas Page:	From : (RL) Residential Low Residential To: Residential Low Low Medium (RL) Density Residential	Fron Tc
See Attached	PIN:		
1.537	Property Size(Acres): ROW (Acres):	Site: Multiple Properties (7)	Sit
ANX2019-01003	Case:	Owner(s): Multiple Owners	Owne
	ANNEXATION	PROPOSED ANNE)	
N McMULLEN BOOTH RD N McMULLEN BOOTH RD N McMULLEN BOOTH RD 3109 3109 3109 3104 3100 3102 3102 3102 3103 3102 3103 3102 3103 3102 3103 3107 3108 3107 3108 3107 3108 3107 3108 3107 3108 3107 3108 3107 3108 3107 3108 3107 3108 3117 3108 3117 3108 3117 3118 3117 3118 3112 3117 3118 3112 3112 3112 3125 3125 3126 3125 3126 3125 3126 3125 3126	3065 3064 3065 3064 3065 3064 3065 3064 3065 3064 3065 3064 3065 3064 3065 3064 3069 3070 3071 3070 3071 3070 3071 3070 3070 3075 3074 3074 3074 3074 3074 3074 3074 3074 3074 3074 3074 3074 3074 3074 3074 3074 3076 3074 3074 3076 3074 3074 3076 3074 3074 3076 3074 3080	2998 2998 2998 3003 3000 3001 3006 3001 30000 3000 3000 3	
		0000 0000 0112 0118 24 300 00 10 10 10 10 14	X

Exhibit B