KEN BURKE, CLERK OF COURT AND COMPTROLLER PINELLAS COUNTY, FL INST# 2019114015 04/12/2019 11:21 AM OFF REC BK: 20497 PG: 2312-2323 DocType:GOV

RESOLUTION NO. 19-17

RESOLUTION DEDICATING A PORTION OF COUNTY OWNED PROPERTY ON PINE STREET, CAMPBELL LANE,  $128^{TH}$  AVENUE NORTH,  $125^{TH}$  STREET AND  $126^{TH}$  WAY NORTH IN SECTION 08, TOWNSHIP 30 SOUTH, RANGE 15 EAST AS PUBLIC ROAD RIGHT-OF-WAY FOR THE DANSVILLE AREA.

WHEREAS, Pinellas County (County) holds title in fee simple to Lots 308-310 and Lots 315-317, DANSVILLE – PHASE 3 Subdivision, as recorded in Plat Book 129, Page 83 of Public Records of Pinellas County Florida; Lots 401-402, Lot 413 and Lot 419, DANSVILLE PHASE 4 AND 5A Subdivision, as recorded in Plat Book 137, Page 51 of Public Records of Pinellas County Florida; and, Lots 505-509 thereof, DANSVILLE – PHASE 5 Subdivision, as recorded in Plat Book, Page 129, Page 22 of Public Records of Pinellas County Florida, all lying within the Northeast ¼ of Section 8, Township 30 South, Range 15 East;

WHEREAS, the County purchased property in the Dansville area, including parcels on Pine Street, Campbell Lane, 128<sup>th</sup> Avenue North ,125<sup>th</sup> Street and 126<sup>th</sup> Way N, as part of a community development capital improvement project; and

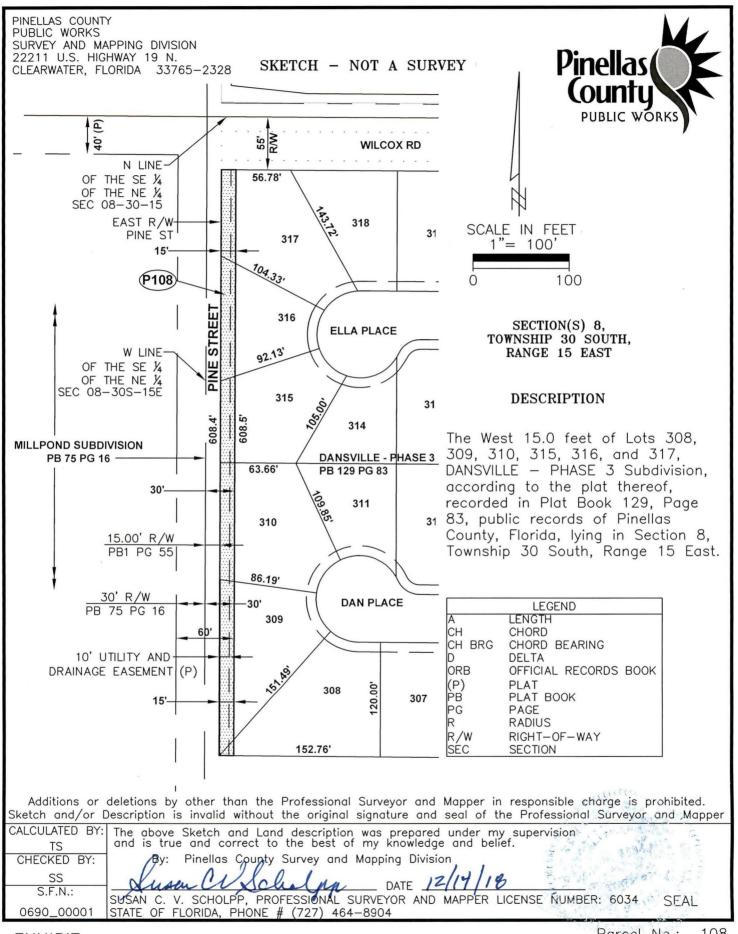
WHEREAS, those parcels as described in "EXHIBIT A", attached hereto have either been improved by the County, including water, sewer, roadway, and/or drainage improvements or are needed for public right-of-way in order to provide adequate access to the remainder of these respective lots; and

WHEREAS, it is necessary for the County to dedicate those parcels as described in "EXHIBIT A" as public right-of-way and

NOW THEREFORE, BE IT RESOLVED, by the Board of County Commissioners of Pinellas
County, Florida, duly assembled this 9th day of April , 2019, hereby dedicates as public right-
of-way those parcels located on Pine Street (P108), Campbell Lane, 128 <sup>th</sup> Avenue N (P109 and P110), 125 <sup>th</sup>
Street (Parcel No. P111) and 126th Way N (Parcel No. P114), as depicted in Exhibit A, attached hereto, and
authorizes the Clerk of the Circuit Court to certify and record this dedication of public right-of-way.
Commissioner Welch offered the foregoing resolution and moved its adoption which was
seconded by Commissioner Peters, and upon roll call the vote was:
AYES: Seel, Gerard, Eggers, Justice, Long, Peters, and Welch
NAYS: None.
ABSENT AND NOT VOTING: None.

Approved as to Form: Brendan Mackesey

**Assistant County Attorney** 



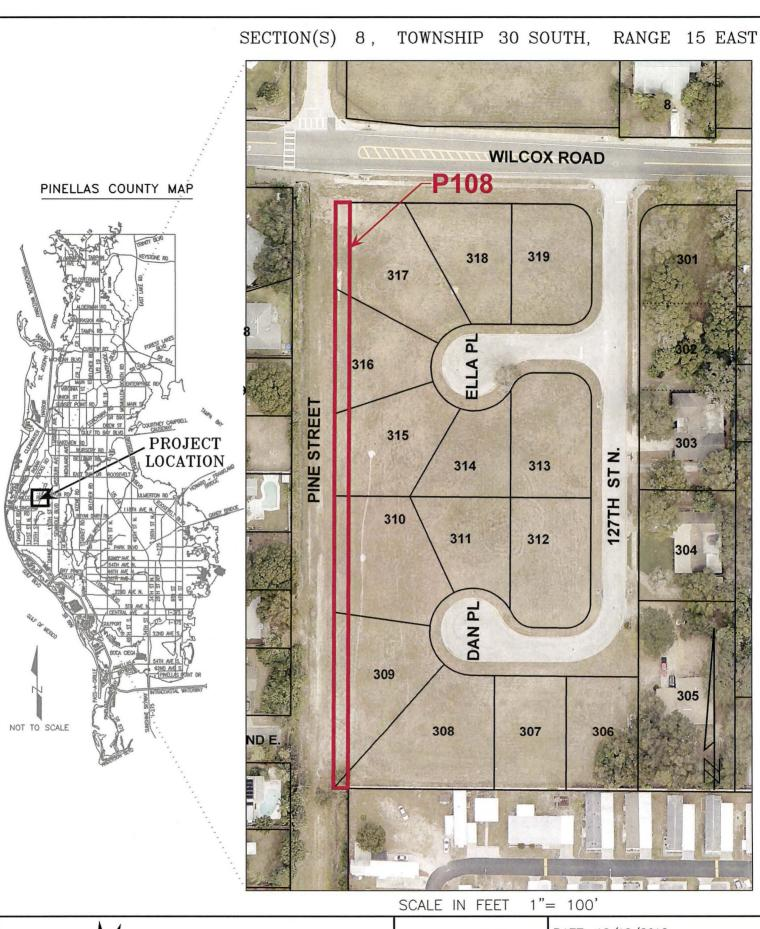




EXHIBIT
NOT A SURVEY

PARCEL P108

P108\_exhibit\_V2018.dwg

DATE: 12/12/2018

PHOTOGRAPHY DATE: 01/16

SURVEY FILE NO.: 690\_00001

SHEET O1 OF O1

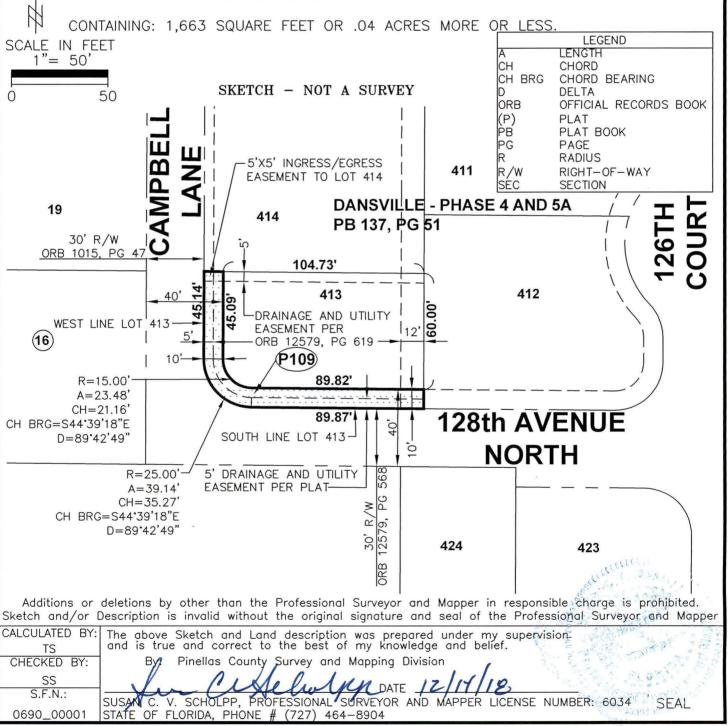
PINELLAS COUNTY
PUBLIC WORKS
SURVEY AND MAPPING DIVISION
22211 U.S. HIGHWAY 19 N.
CLEARWATER, FLORIDA 33765-2328

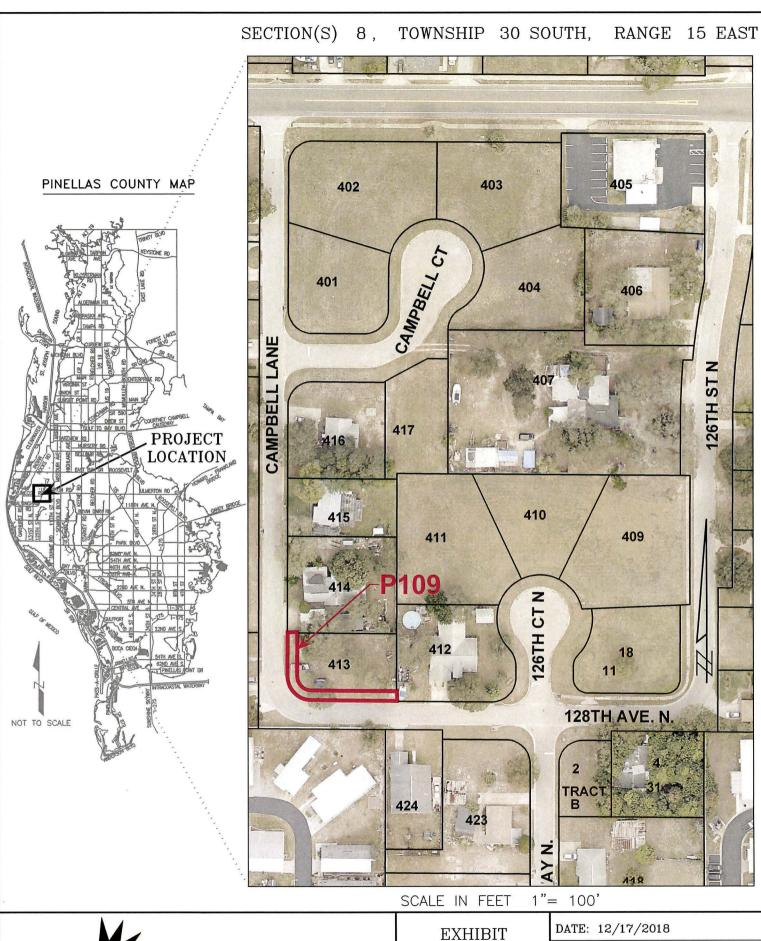


## SECTION(S) 8, TOWNSHIP 30 SOUTH, RANGE 15 EAST

DESCRIPTION

A 10' STRIP OF LAND BOUNDED AS FOLLOWS: ON THE WEST BY THE WEST LINE OF LOT 413; ON THE SOUTH BY THE SOUTH LINE OF LOT 413; AND OF A CCIRCLE WITH A RADIUS OF 25', CONCAVE TO THE NORTHWEST, TANGENT TO THE SOUTH LINE OF LOT 413 AND THE WEST LINE OF LOT 413.







NOT A SURVEY
PARCEL P109

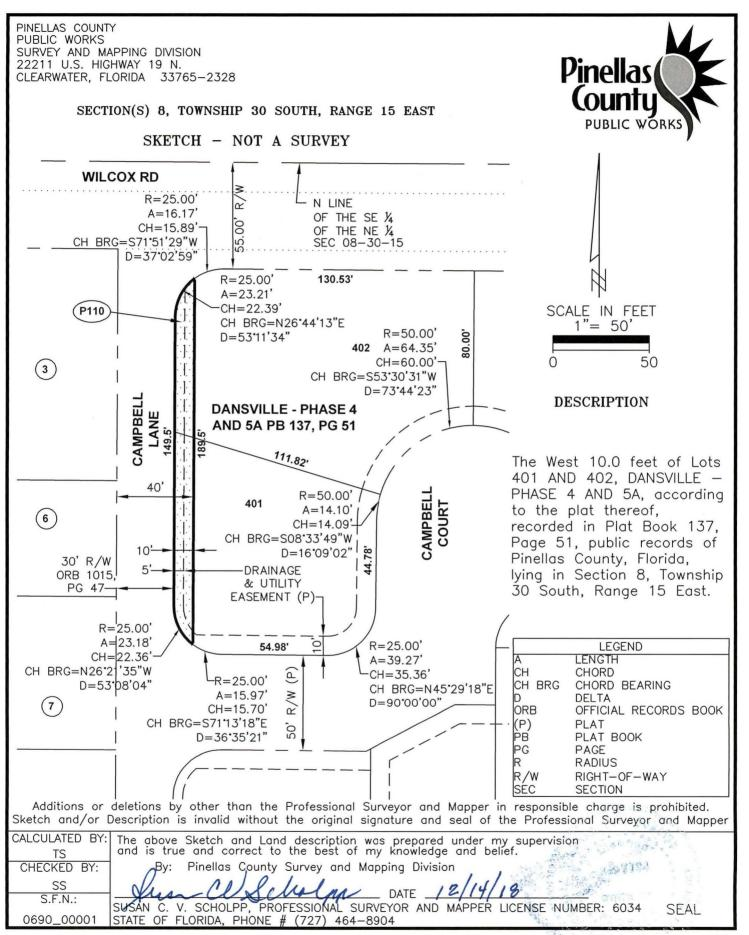
P109\_exhibit\_V2018.dwg

RCEL P109 SURVEY FILE NO.:

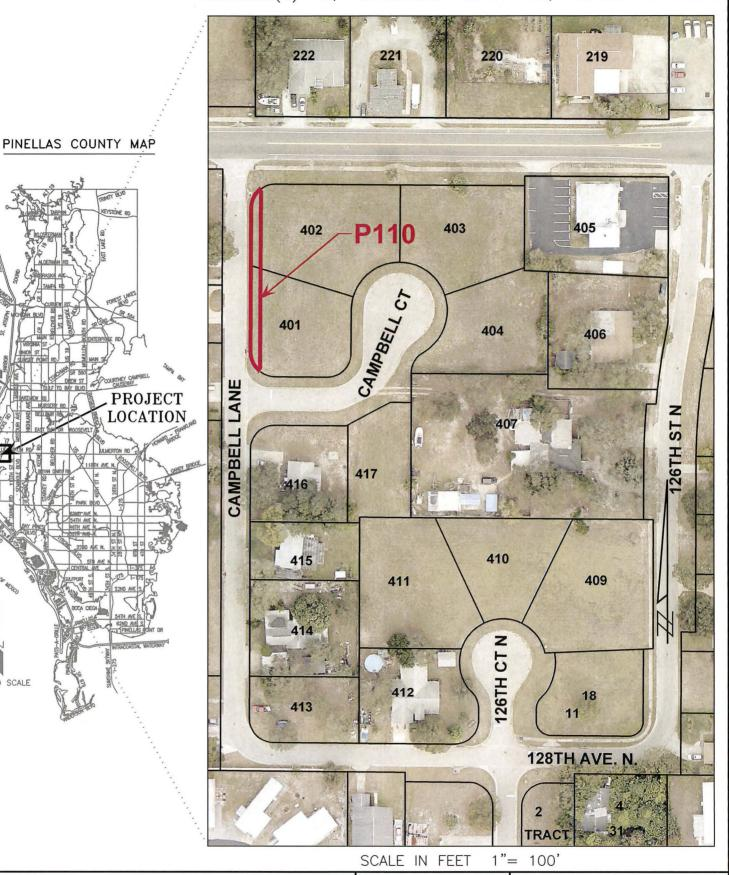
SHEET 01 OF 01

PHOTOGRAPHY DATE: 01/16

690\_00001









NOT TO SCALE

DANSVILLE AREA PROPERTY CONVEYANCE EXHIBIT
NOT A SURVEY
PARCEL P110

.....

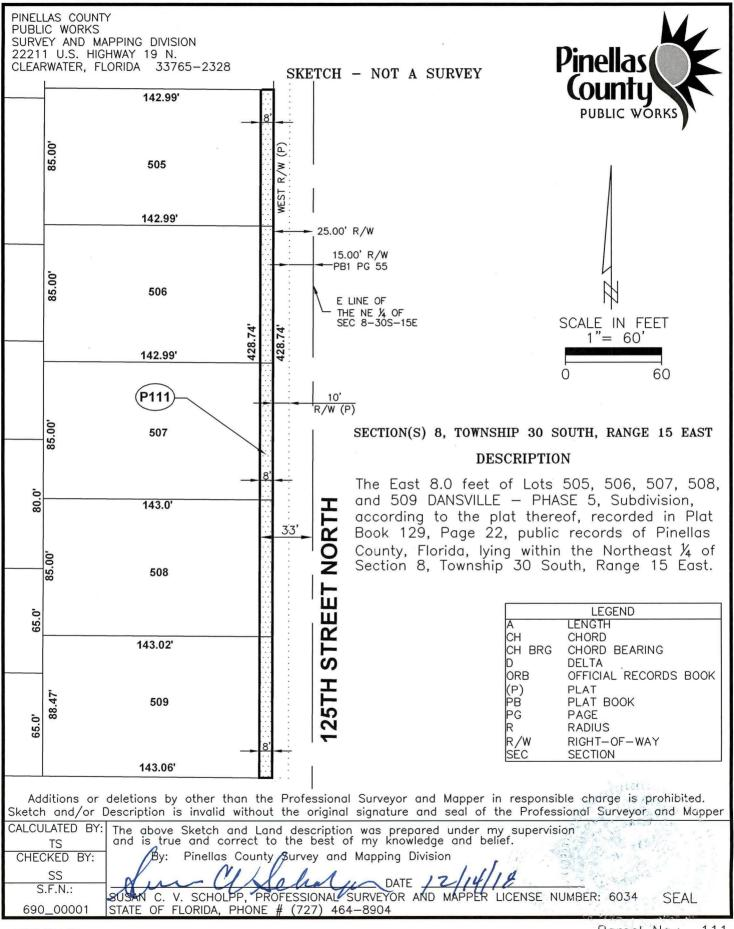
DATE: 12/12/2018

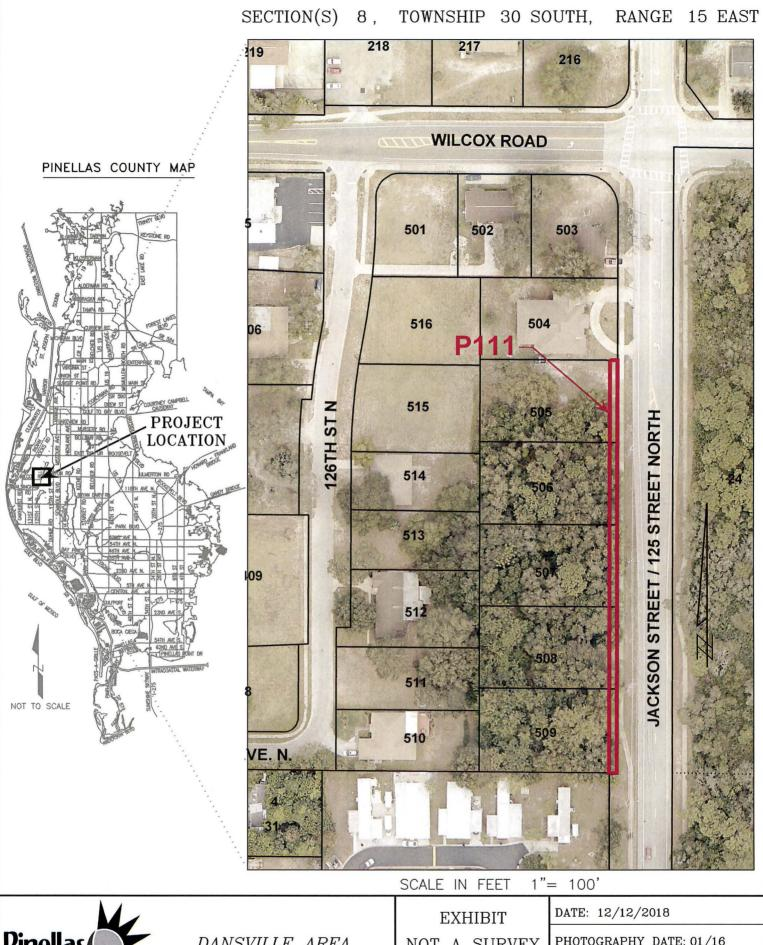
SURVEY FILE NO.: 690\_00001

PHOTOGRAPHY DATE: 01/16

P110\_exhibit\_V2018.dwg SH

SHEET 01 OF 01







NOT A SURVEY PARCEL P111

P111\_exhibit\_V2018.dwg

PHOTOGRAPHY DATE: 01/16

SURVEY FILE NO .: 690\_00001

01 OF 01 SHEET

PINELLAS COUNTY
PUBLIC WORKS
SURVEY AND MAPPING DIVISION
22211 U.S. HIGHWAY 19 N.
CLEARWATER, FLORIDA 33765-2328

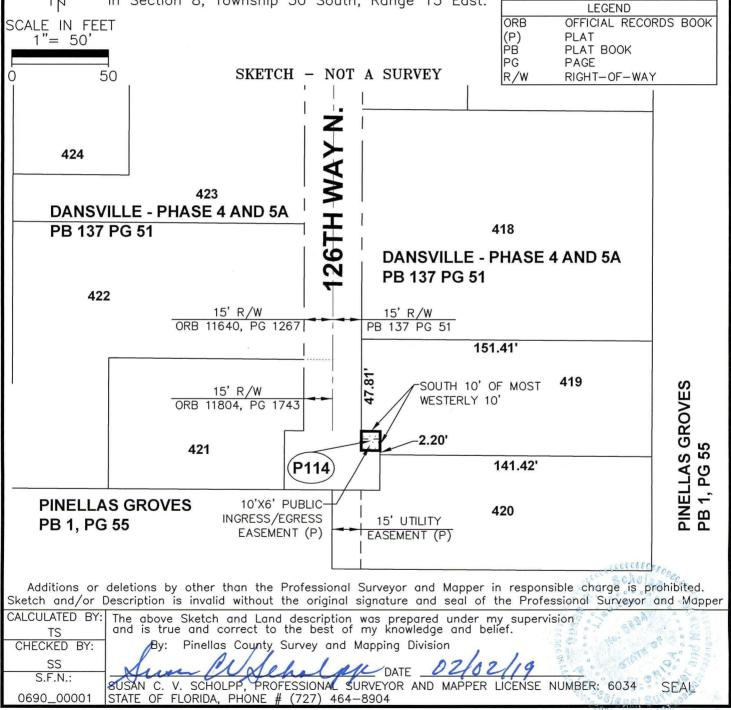


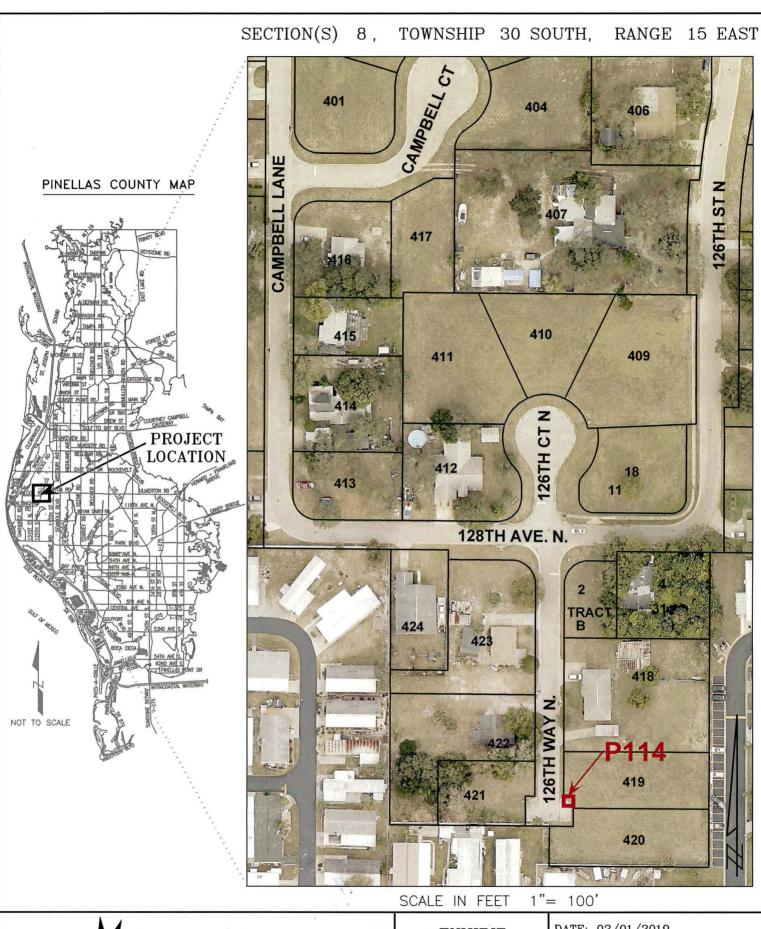
## SECTION(S)

## 8 , TOWNSHIP 30 SOUTH, RANGE 15 EAST

## DESCRIPTION

The South 10.0 feet of most Westerly 10.0 feet of Lot 419, DANSVILLE — PHASE 4 AND 5A Subdivision, according to the plat thereof, recorded in Plat Book 137, Page 51, public records of Pinellas County, Florida, lying in Section 8, Township 30 South, Range 15 East.







**EXHIBIT** NOT A SURVEY

PARCEL P114

P114\_exhibit\_V2018.dwg

DATE: 02/01/2019

PHOTOGRAPHY DATE: 01/16

690\_00001 SURVEY FILE NO .:

SHEET 01 01 OF

I, KENNETH P. BURKE, Clerk of the Circuit Court and Clerk Ex-Officio, Board of County Commissioners do hereby certify that the above and foregoing is a true and correct copy of the original as it appears in the official files of the Board of County Commissioners of Pinellas County, Florida. Winess my hand and scal of said County FL this day of A.D. 20

KENNETH WBURKE, Clerk of the Circuit Court Ex-Officio Clerk of the Board of County Commissioners, Pinellas County, Florida.