

# CITY OF CLEARWATER

Official Records & Legislative Services City Hall, 112 South Osceola Avenue, Clearwater, Florida 33756 Telephone (727) 562-4090 Fax (727) 562-4086

July 27, 2018

Mr. Charles Thomas Pinellas County Tax Collector 315 Court Street Clearwater, FL 33756

Dear Mr. Thomas:

Pursuant to Florida Statutes, Section 171.091, we have enclosed for filing a copy of Ordinance No.'s 9123-18 and 9164-18 passed and adopted by the City Council of the City of Clearwater on July 19, 2018, annexing certain properties into the municipal boundaries of the City of Clearwater.

When known, the property address is indicated in the title of the first page of each ordinance. If you have any questions, please call me at (727) 562-4099.

Very truly yours,

Susan Chase Documents & Records Specialist

Enclosure(s)

Cc: Secretary of State Detzner - (Certified Copies)
State of FL, Exec Office of the Governor - Valerie Jugger
State of FL, FL Legislative Office of Economic & Demographic
Research -Pam Schenker
Supervisor of Elections Office - Nicole Foglio
Pinellas County Property Appraiser - Mapping Department
County Administrator - Mark S. Woodard
Pinellas County Planning Dept. - Renea Vincent

#### **ORDINANCE NO. 9123-18**

AN ORDINANCE OF THE CITY OF CLEARWATER. REAL FLORIDA. ANNEXING CERTAIN PROPERTY LOCATED GENERALLY SOUTH OF CURLEW ROAD, WEST OF LAKE SHORE LANE AND EAST OF CURLEW CITY 1<sup>ST</sup> REPLAT SUBDIVISION AND NORTH OF TRAILS OF COUNTRYSIDE SUBDIVISION, WHOSE POST OFFICE ADDRESSES ARE 3474 ASPEN TRAIL, 3490 AND 3492 LAKE SHORE LANE, CLEARWATER, FLORIDA 33761 INTO CORPORATE LIMITS OF THE THE CITY. AND REDEFINING THE BOUNDARY LINES OF THE CITY TO INCLUDE SAID ADDITION; PROVIDING AN EFFECTIVE DATE.

KEN BURKE, CLERK OF COURT AND COMPTROLLER PINELLAS COUNTY, FL INST# 2018237617 07/26/2018 10:49 AM OFF REC BK: 20142 PG: 2126-2130 DocType:GOV RECORDING: \$44.00

WHEREAS, the owner of the real property described herein and depicted on the map attached hereto as Exhibit B has petitioned the City of Clearwater to annex the property into the City pursuant to Section 171.044, Florida Statutes, and the City has complied with all applicable requirements of Florida law in connection with this ordinance; now, therefore,

## BE IT ORDAINED BY THE CITY COUNCIL OF THE CITY OF CLEARWATER, FLORIDA:

<u>Section 1</u>. The following-described property is hereby annexed into the City of Clearwater and the boundary lines of the City are redefined accordingly:

See attached Exhibit A for Legal Description

(ANX2017-12026)

ş

The map attached as Exhibit B is hereby incorporated by reference.

Section 2. The provisions of this ordinance are found and determined to be consistent with the City of Clearwater Comprehensive Plan. The City Council hereby accepts the dedication of all easements, parks, rights-of-way and other dedications to the public, which have heretofore been made by plat, deed or user within the annexed property. The City Engineer, the City Clerk and the Planning and Development Director are directed to include and show the property described herein upon the official maps and records of the City.

Section 3. This ordinance shall take effect immediately upon adoption. The City Clerk shall file certified copies of this ordinance, including the map attached hereto, with the Clerk of the Circuit Court and with the County Administrator of Pinellas County, Florida, within 7 days after adoption, and shall file a certified copy with the Florida Department of State within 30 days after adoption.

## JUN 2 1 2018

#### PASSED ON FIRST READING

PASSED ON SECOND AND FINAL READING AND ADOPTED

## JUL 1 9 2018

- geonenarchetos

George N. Cretekos Mayor

Approved as to form:


٤

Attest:

n .

Michael P. Fuino Assistant City Attorney

**Rosemarie Call City Clerk** 



### **BEARING BASIS:**

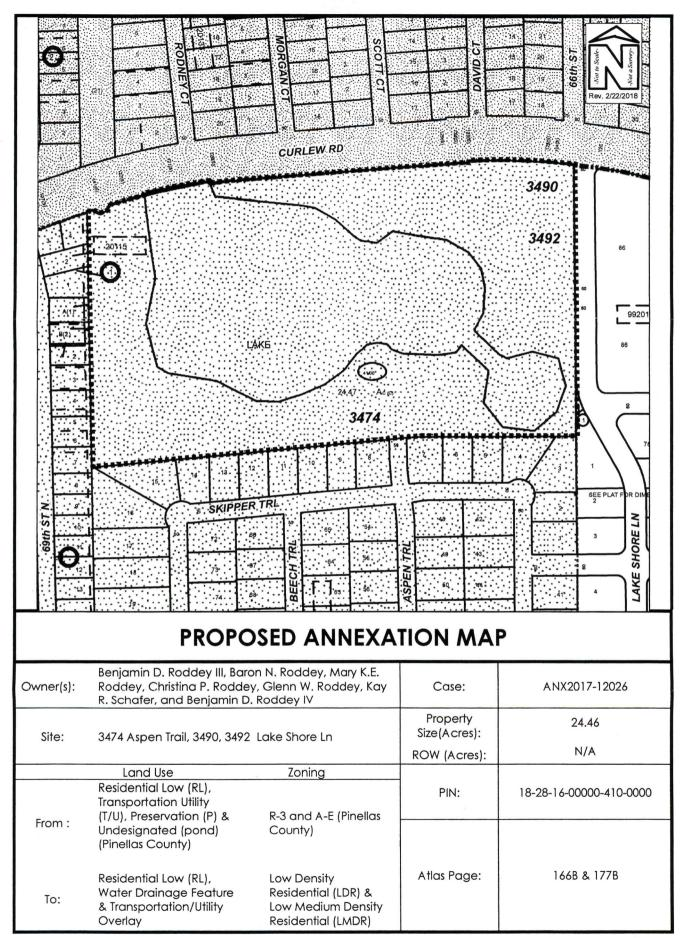
REFERENCE BEARING OF N85°33'56"E, ALONG THE CENTER LINE OF SURVEY (FLORIDA DEPARTMENT OF TRANSPORTATION RIGHT OF WAY MAP SECTION NO. 15009-2540), DERIVED FROM THE FLORIDA STATE PLANE COORDINATE SYSTEM, TRANSVERSE MERCATOR, WEST ZONE, NORTH AMERICAN DATUM 1983 ADJUSTMENT OF 1990, ORIGINATING FROM VALUES PUBLISHED FOR PINELLAS COUNTY CERTIFIED CORNER RECORD NO. 102294 AND 102294, PURSUANT TO FLORIDA STATUTE 177-151.

## **DESCRIPTION: (RE-WRITTEN TO RESOLVE AMBIGUITIES)**

FOR A POINT OF REFERENCE COMMENCE AT THE SOUTHEAST CORNER OF THE SOUTHEAST 1/4 OF THE NORTHEAST 1/4 OF SECTION 18, TOWNSHIP 28 SOUTH, RANGE 16 EAST, SAID POINT ALSO BEING THE POINT OF BEGINNING OF HEREIN DESCRIBED PARCEL; THENCE S00°24'05"E FOR A DISTANCE OF 404.83 FEET TO A POINT ON THE NORTHERLY BOUNDARY LINE OF TRAILS OF COUNTRYSIDE, PLAT BOOK 90, PAGE 49 OF THE PUBLIC RECORDS OF PINELLAS COUNTY, FLORIDA; THENCE S89°52'41"W, ALONG SAID NORTHERLY BOUNDARY LINE FOR A DISTANCE OF 452.36 FEET; THENCE CONTINUE ALONG SAID NORTHERLY BOUNDARY LINE, S84°41'31"W FOR A DISTANCE OF 941.50 FEET TO A POINT ON THE WEST BOUNDARY LINE OF THE NORTHEAST 1/4 OF THE SOUTHEAST 1/4 AND THE WEST BOUNDARY LINE OF THE SOUTHEAST 1/4 OF THE NORTHEAST 1/4 OF SAID SECTION 18; THENCE ALONG THE WEST BOUNDARY LINE OF THE NORTHEAST 1/4 OF THE SOUTHEAST 1/4 AND THE WEST BOUNDARY LINE OF THE SOUTHEAST 1/4 OF THE NORTHEAST 1/4 OF SAID SECTION 18 FOR A DISTANCE OF 718.29 FEET TO A POINT ON THE SOUTHERLY RIGHT OF WAY LINE OF STATE ROAD NO. 586 (CURLEW ROAD) PER FLORIDA DEPARTMENT OF TRANSPORTATION RIGHT OF WAY MAP SECTION NO. 15009-2540 AND A POINT OF CURVATURE OF A CURVE CONCAVE TO THE SOUTHERLY HAVING A RADIUS OF 1832.86 FEET, A CHORD BEARING AND CHORD DISTANCE OF N71°52'05"E, 16.12 FEET; THENCE ALONG THE ARC OF THE CURVE AND SAID SOUTHERLY RIGHT OF WAY LINE, 16.12 FEET TO A POINT OF TANGENCY; THENCE CONTINUING ALONG SAID SOUTHERLY RIGHT OF WAY LINE, S64°00'52"E, 20.10 FEET; THENCE N72°26'33"E, 23.95 FEET; THENCE N27°53'29"E, 19.74 FEET TO A POINT OF CURVATURE OF A CURVE CONCAVE TO THE SOUTHERLY HAVING A RADIUS OF 1832.86 FEET, A CHORD BEARING AND CHORD DISTANCE OF N74°51'00"E, 101.75 FEET; THENCE ALONG THE ARC OF THE CURVE, 101.77 FEET TO A POINT OF TANGENCY; THENCE N13°33'35"W, 5.00 FEET TO A POINT OF CURVATURE OF A CURVE CONCAVE TO THE SOUTHERLY HAVING A RADIUS OF 1837.86 FEET, A CHORD BEARING AND CHORD DISTANCE OF N79°22'56"E, 188.65 FEET; THENCE ALONG THE ARC OF THE CURVE, 188.73 FEET TO A POINT OF TANGENCY; THENCE S07°40'33"E, 7.00 FEET TO A POINT OF CURVATURE OF A CURVE CONCAVE TO THE SOUTHERLY HAVING A RADIUS OF 1830.86 FEET, A CHORD BEARING AND CHORD DISTANCE OF N83°56'42"E, 103.56 FEET; THENCE ALONG THE ARC OF THE CURVE, 103.57 FEET TO A POINT OF TANGENCY; THENCE N85°33'56"E, 593.93 FEET TO A POINT OF CURVATURE OF A CURVE CONCAVE TO THE SOUTHERLY HAVING A RADIUS OF 1330.86 FEET, A CHORD BEARING AND CHORD DISTANCE OF N86°27'04"E, 56.63 FEET; THENCE ALONG THE ARC OF THE CURVE, 56.63 FEET TO A POINT OF TANGENCY; THENCE N02°39'43"W, 5.00 FEET TO A POINT OF CURVATURE OF A CURVE CONCAVE TO THE SOUTHERLY HAVING A RADIUS OF 1835.86 FEET, A CHORD BEARING AND CHORD DISTANCE OF S88°00'19"E, 298.11 FEET; THENCE ALONG THE ARC OF THE CURVE, 298.44 FEET TO A POINT OF

TANGENCY AND THE EAST BOUNDARY LINE OF THE SOUTHEAST 1/4 OF THE NORTHEAST 1/4 OF SAID SECTION 18; THENCE ALONG SAID EAST BOUNDARY LINE, S00°34'56"E, 360.40 FEET TO THE POINT OF BEGINNING.

.



### **ORDINANCE NO. 9164-18**

AN ORDINANCE OF THE CITY OF CLEARWATER. FLORIDA. ANNEXING CERTAIN REAL PROPERTY LOCATED ON THE SOUTH SIDE OF MERRILL AVENUE APPROXIMATELY 340 FEET WEST OF MCMULLEN BOOTH ROAD, WHOSE POST OFFICE ADDRESS IS 3053 MERRILL AVENUE, CLEARWATER, FLORIDA 33759, INTO CORPORATE LIMITS OF THE THE CITY. AND REDEFINING THE BOUNDARY LINES OF THE CITY TO INCLUDE SAID ADDITIONS; PROVIDING AN EFFECTIVE DATE.

WHEREAS, the owner of the real property described herein and depicted on the map attached hereto as Exhibit A has petitioned the City of Clearwater to annex the property into the City pursuant to Section 171.044, Florida Statutes, and the City has complied with all applicable requirements of Florida law in connection with this ordinance; now, therefore,

## BE IT ORDAINED BY THE CITY COUNCIL OF THE CITY OF CLEARWATER, FLORIDA:

<u>Section 1</u>. The following-described property is hereby annexed into the City of Clearwater and the boundary lines of the City are redefined accordingly:

Lot 6, Block I, KAPOK TERRACE 1<sup>ST</sup> ADDITION, according to the map or plat thereof as recorded in Plat Book 49, Page 48, Public Records of Pinellas County, Florida;

(ANX2018-05006)

The map attached as Exhibit A is hereby incorporated by reference.

Section 2. The provisions of this ordinance are found and determined to be consistent with the City of Clearwater Comprehensive Plan. The City Council hereby accepts the dedication of all easements, parks, rights-of-way and other dedications to the public, which have heretofore been made by plat, deed or user within the annexed property. The City Engineer, the City Clerk and the Planning and Development Director are directed to include and show the property described herein upon the official maps and records of the City.

Section 3. This ordinance shall take effect immediately upon adoption. The City Clerk shall file certified copies of this ordinance, including the map attached hereto, with the Clerk of the Circuit Court and with the County Administrator of Pinellas County, Florida, within 7 days after adoption, and shall file a certified copy with the Florida Department of State within 30 days after adoption.

PASSED ON FIRST READING

JUN 2 1 2018

PASSED ON SECOND AND FINAL READING AND ADOPTED

JUL 1 9 2018

-geonencretekos

George N. Cretekos Mayor

Approved as to form:

Attest:

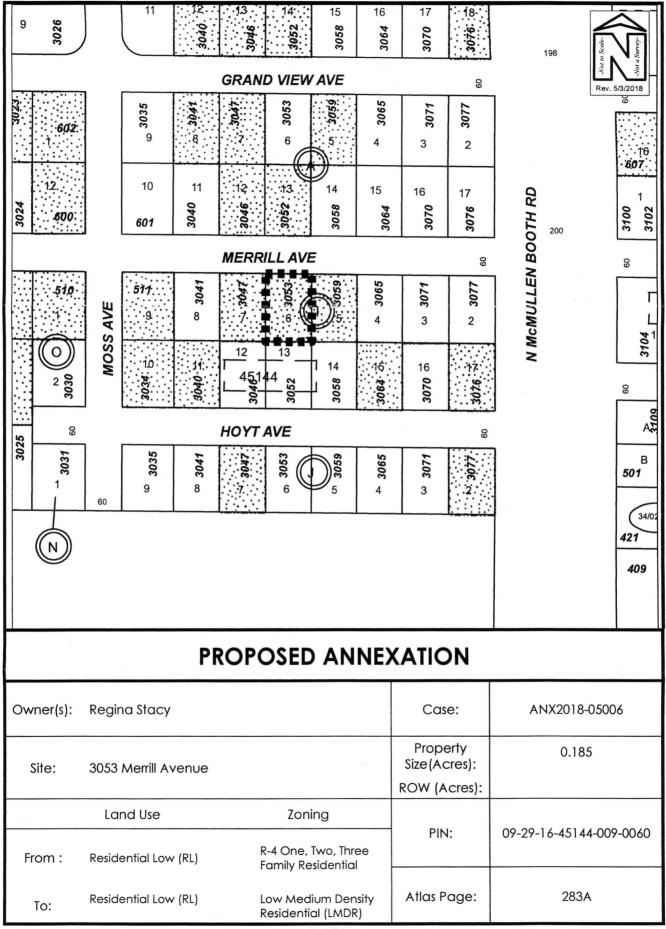
2

Michael P. Fuino Assistant City Attorney

U

Rosemarie Call City Clerk





هر ۲۰

Exhibit A