

DA-02-01-18

Location Map

Amendment to an approved Development Agreement (case no. LU-4-12-07) to allow an additional five-year time extension.

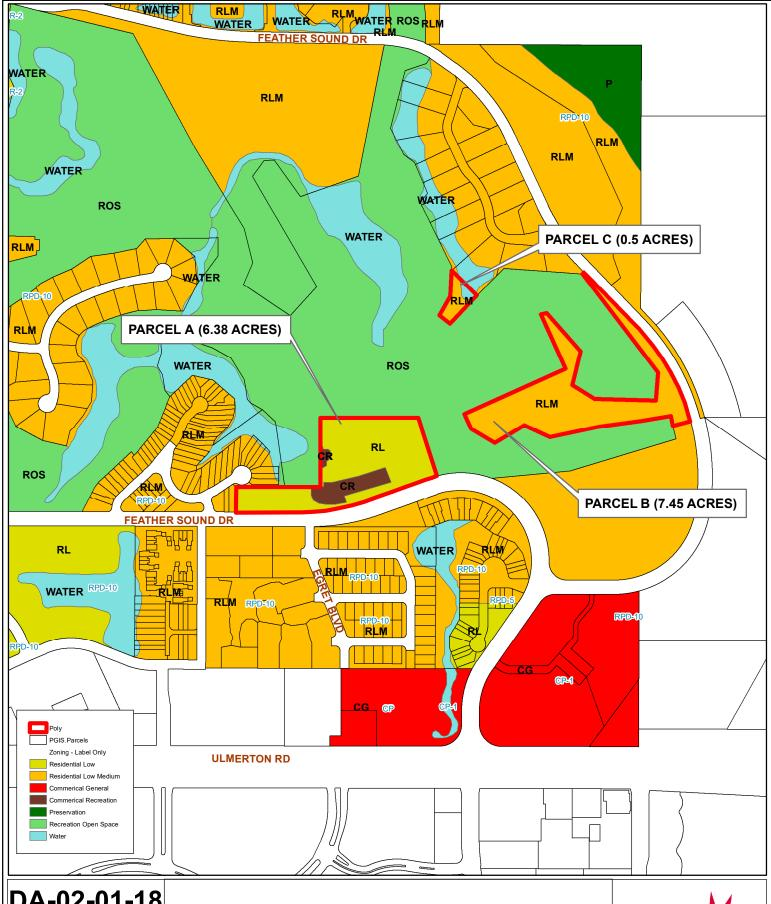
Date: 11/28/2017

Parcel I.D. A portion of 02/30/16/00000/420/0100 and 01/30/16/00000/320/0200

Prepared by: Pinellas County Planning Department







DA-02-01-18

Current Land Use & Zoning Amendment to an approved Development Agreement (case no. LU-4-12-07) to allow an additional five-year time extension.

Date: 11/28/2017

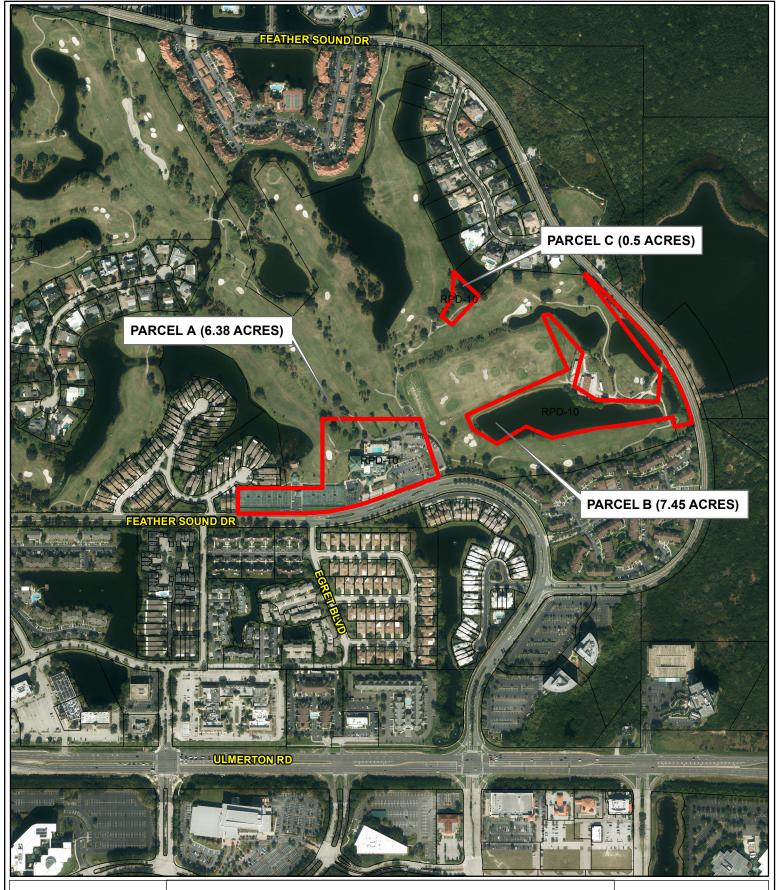
Parcel I.D. A portion of 02/30/16/00000/420/0100 and 01/30/16/00000/320/0200

Prepared by: Pinellas County Planning Department





1 inch = 0.1 miles



DA-02-01-18

Aerial Map

Amendment to an approved Development Agreement (case no. LU-4-12-07) to allow an additional five-year time extension.

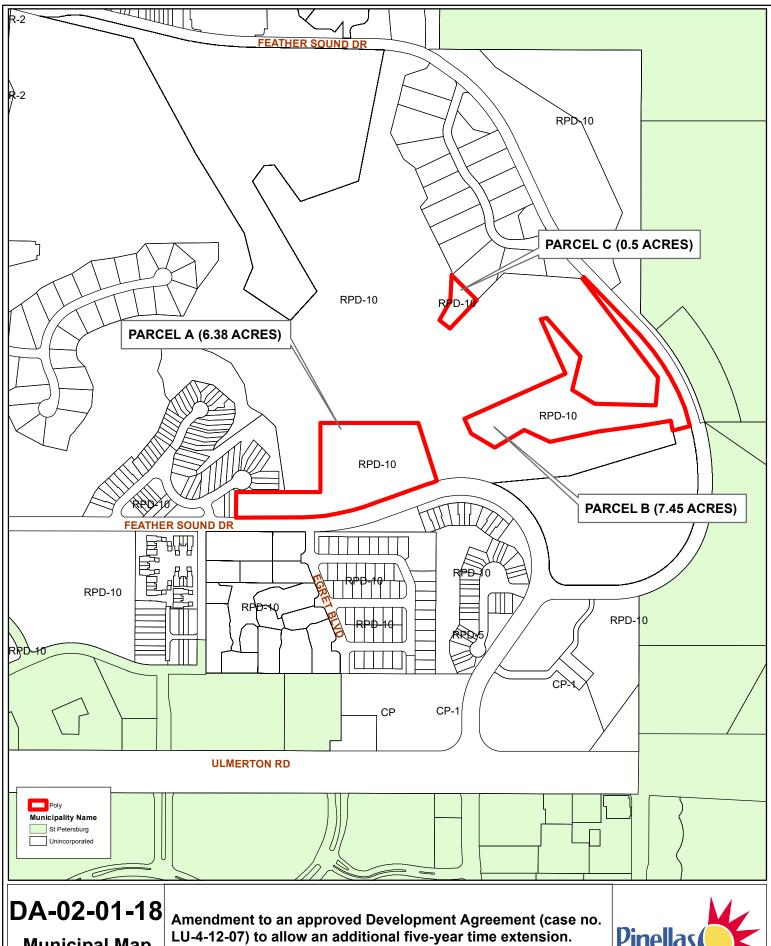
Date: 11/28/2017

Parcel I.D. A portion of 02/30/16/00000/420/0100 and 01/30/16/00000/320/0200

Prepared by: Pinellas County Planning Department







Municipal Map

Parcel I.D. A portion of 02/30/16/00000/420/0100 and 01/30/16/00000/320/0200

Prepared by: Pinellas County Planning Department

NORTH

Date: 11/28/2017



1 inch = 0.1 miles