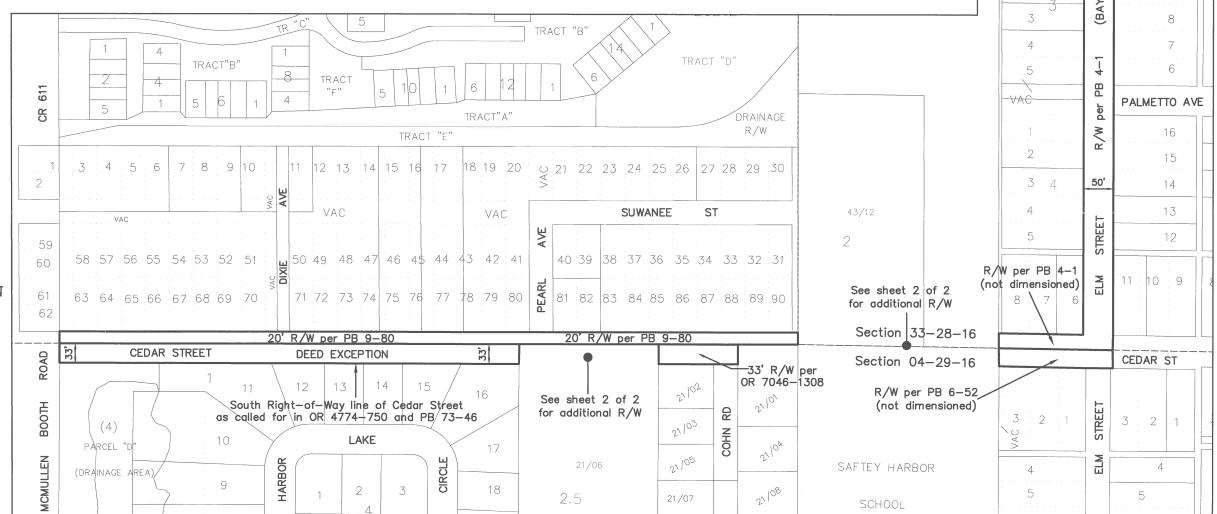
PINELLAS COUNTY MAP

## SECTION 33, TOWNSHIP 28 SOUTH, RANGE 16 EAST SECTION 04, TOWNSHIP 29 SOUTH, RANGE 16 EAST



## ROAD SEGMENTS TRANSFERRED FROM: PINELLAS COUNTY, FLORIDA TO: CITY OF SAFETY HARBOR, FLORIDA

Road Name	From	То	Lane Miles	Instrument Name or Type	Book - Page
Cedar St	CR 611 (McMullen Booth Rd)	Elm St	0.67	Jackson Park Lincoln Heights Dixie Sub Deed Maintained R/W Map	PB 4-1 PB 6-52 PB 9-80 OR 7046-1308 RB B-77
Elm St	Cedar St	North Dead End	0.10	Jackson Park	PB 4-1
Total Lane Miles			0.77		

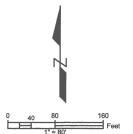
## Legend

PB	Plat Book
RB	Road Book
DB	Deed Book
OR	Official Reco
R/W	Right-of-Way

BCC Board of County Commissioner's Minutes Book

This Transfer Map when recorded is an instrument of title conveyance, transferring in accordance with Florida Statute 337.29 (2018) all right, title and interest of the County of Pinellas, Florida, in the road, street, highway as set forth on the map to the City of Safety Harbor, Pinellas County, Florida.

Recorded in the Public Records of Pinellas County, Florida this\_\_\_\_\_\_ day of \_\_\_\_\_\_ A.D. 2018 in R/W Transfer Book\_\_\_\_\_\_,



10

ST)

REVISIONS	BY	DATE	SURVEY BOOK No.:		
REVISIONS	D1	DAIL	SURVEY SECTION	BY	DATE
			SURVEYED		
			TECHNICIAN	•	
			CHECKED		
			DESIGN SECTION		
			DESIGNED		
			DRAWN		
			CHECKED		

City of Safety Harbor

CEDAR STREET and

ELM STREET

RIGHT-OF-WAY
TRANSFER MAP
(NOT A SURVEY)

PINELLAS COUNTY, FLORIDA PUBLIC WORKS

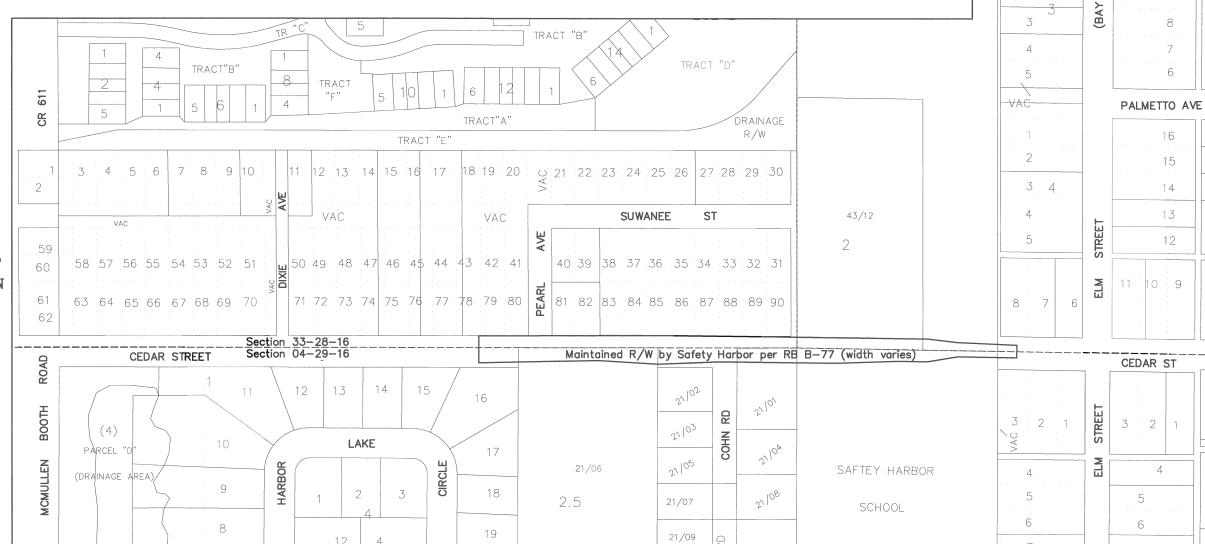
SURVEY AND MAPPING DIVERON
22211 U.S. HWY. 19 NORTH
CLEARWATER, FLORIDA 35765-2347
PHONE (727) 484-8904

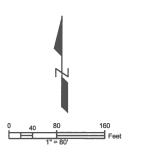
## EXHIBIT B3

MAP DATE: 11/29/2017

SURV	EY FI	LE NO	D.: 2	2011_	00005
PID.:	00185	51B			
f201	1_000	005_0	EDA	IR ST	dwg
SHEE	T: 1	of	2	T	

SECTION 33, TOWNSHIP 28 SOUTH, RANGE 16 EAST SECTION 04, TOWNSHIP 29 SOUTH, RANGE 16 EAST





10

REVISIONS	BY	DATE	SURVEI BUUK NO.:			
REVISIONS			SURVEY SECTION	BY	DATE	
		L	SURVEYED			
		I	TECHNICIAN			
			CHECKED			
			DESIGN SECTION			
			DESIGNED	•		
	l		DRAWN			
			CHECKED			

City of Safety Harbor

CEDAR STREET and

ELM STREET

RIGHT-OF-WAY
TRANSFER MAP
(NOT A SURVEY)

PINELLAS COUNTY, FLORIDA
PUBLIC WORKS

SURVEY AND MAPPING DIVISION
22211 U.S. HWY. 19 NORTH
CLEARWAIER, FLORIDA 33795-2347
PHONE (727) 484-8904

EXHIBIT B3

MAP DATE: 11/29/2017

SURVEY FILE NO.: 2011\_00005
PID.: 001851B

f2011\_00005\_CEDAR ST.dwg SHEET: 2 of 2