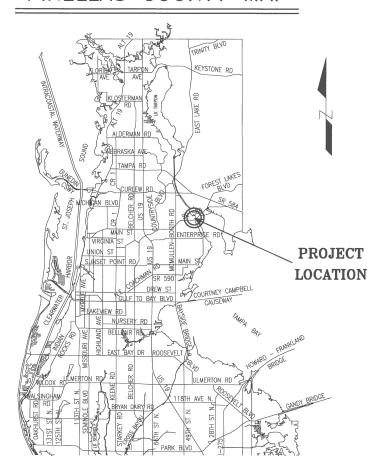
## PINELLAS COUNTY MAP



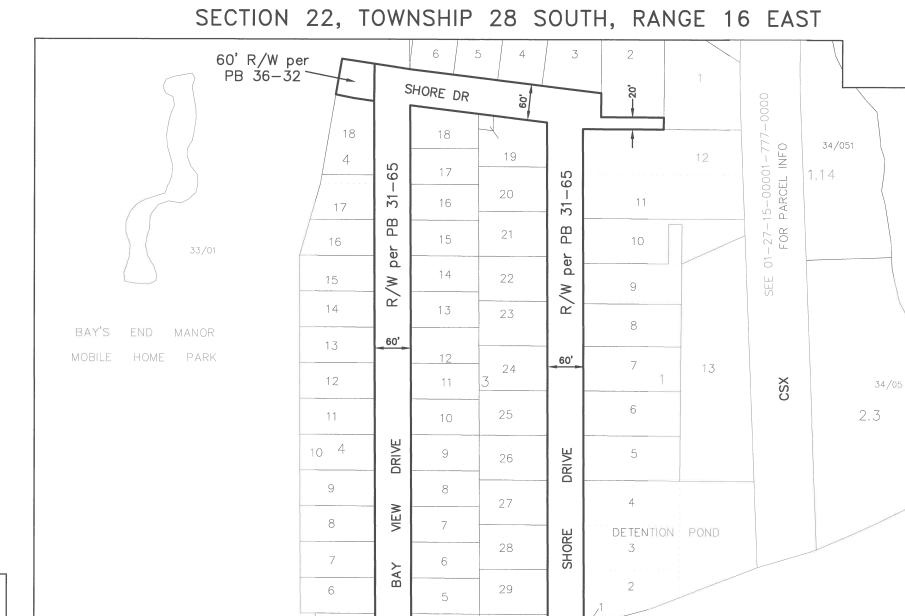
## ROAD SEGMENTS TRANSFERRED FROM: PINELLAS COUNTY, FLORIDA TO: CITY OF SAFETY HARBOR, FLORIDA

Road Name	From	Тө	Lane Miles	Instrument Name or Type	Book - Page
Shore Dr	SR 580	Bay View Dr	0.44	Bayfront Manor Bayfront Manor 1st Addition	PB 31-65 PB 36-32
Bay View Dr	SR 580	Shore Dr	0.38	Bayfront Manor	PB 31-65
Total Lane Miles			0.82		

## Legend

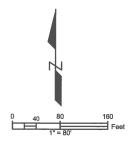
PB RB DB OR R/W BCC Plat Book Road Book Deed Book Official Record Right-of-Way

Board of County Commissioner's Minutes Book



This Transfer Map when recorded is an instrument of title conveyance, transferring in accordance with Florida Statute 337.29 (2018) all right, title and interest of the County of Pinellas, Florida, in the road, street, highway as set forth on the map to the City of Safety Harbor, Pinellas County, Florida.

Recorded in the Public Records of Pinellas County, Florida this\_\_\_\_\_ day of \_\_\_\_\_\_ A.D. 2018 in R/W Transfer Book\_\_\_



REVISIONS		DATE	SURVEY BOOK No.:		
NEVISIONS	BY	DAIL	SURVEY SECTION	BY	DATE
		!	SURVEYED		
		L	TECHNICIAN		
			CHECKED		
			DESIGN SECTION		
			DESIGNED		
			DRAWN		
			CHECKED		·

City of Safety Harbor BAY VIEW DRIVE and SHORE DRIVE

RIGHT-OF-WAY TRANSFER MAP (NOT A SURVEY)

PINELLAS COUNTY, FLORIDA

SURVEY AND MAPPING DIVISION 22211 U.S. HWY. 19 NORTH CLEARWATER, FLORIDA 33765-2347 PHONE (727) 464-8904

EXHIBIT B1

MAP DATE: 11/29/2017

SURVEY FILE NO.: 2011\_00005 PID.: 001851B

f2011\_00005\_SHORE DR.dwg SHEET: 1 of 1

34/062