Tampa Bay Times Published Daily

STATE OF FLORIDA -**COUNTY OF Pinellas County**

Before the undersigned authority personally appeared Deirdre Almeida who on oath says that he/she is Legal Clerk of the Tampa Bay Times a daily newspaper printed in St. Petersburg, in Pinellas County, Florida; that the attached copy of advertisement, being a Legal Notice in the matter RE: Proposed Amendments was published in Tampa Bay Times: 4/14/17. in said newspaper in the issues of **B** Pinellas

Affiant further says the said Tampa Bay Times is a newspaper published in Pinellas County, Florida and that the said newspaper has heretofore been continuously published in said Pinellas County. Florida, each day and has been entered as a second class mail matter at the post office in said Pinellas County, Florida for a period of one year next preceding the first publication of the attached copy of advertisement, and affiant further says that he/she neither paid not promised any person, firm or corporation any discount, rebate, commission or refund for the purpose of securing this advertisement for publication in the

or produced identification

said newspaper

Signature of Affiant

Sworn to and subscribed before me this 04/14/2017.

Signature of Notary Public

Personally known

Type of identification produced



VERIO LA INTODISTICIANA 140

2017 APR 20 AM 10: 46

O DE VOS

PROPOSED AMENDMENTS TO THE PINELLAS COUNTY FUTURE LAND USE MAP, ZONING ATLAS AND THE PINELLAS COUNTY LAND DEVELOPMENT CODE

The Pinellas County Board of County Commissioners proposes to adopt the following Ordinances and Resolutions amending the Pinellas County Future Land Use Map, Zoning Atlas, and the Land Development Code. A public hearing on the Ordinance will be held on **Tuesday, April 25, 2011 at 6:00 p.m.** in the County Commission Assembly Room, Fifth Floor, Pinellas County Courthouse, 315 Court Street, Clearwater, Florida 33756.

Interested parties may appear at the hearing and be heard regarding the proposed esolutions and Ordinances

A. PROPOSED RESOLUTIONS AND ORDINANCE AMENDING THE ZONING ATLAS AND THE FUTURE LAND USE MAP

1. Q Z-4-3-17

Resolution changing the Zoning classification of approximately 0.5 acre located 185 feet east of the southeast corner of the Walsingham Road and 131st Street North intersection in the unincorporated area of Largo (a portion of parcel 17-30-15-70632-100-0802); Page 253 of the Zoning Attas, as being in Section 17, Township 30, Range 15; from C-1, Neighborhood Commercial to C-2; General Retail Commercial & Limited Services; upon application of Country Day World School LLC through V. Derek Oberschall, CSC Properties LLC, Representative

2. Q Z/LU-5-3-17

Resolution changing the Zoning classification of approximately 11.23 acres located at 500 Anclote Road in the unincorporated area of Tarpon Springs (a portion of parcel 02-27-15-90810-000-0010); Page 4 of the Zoning Atlas, as being in Section 02, Township 27, Range 15; from M-1, Light Manufacturing & Industry to R-5, Urban Residential and a Development Agreement limiting the use of the industrial portion (24.86 acres) of the subject property (parcel 02-27-15-90810-000-0010) (36.09 acres) to those uses permitted by the Employment Future Land Use Map category, requiring a minimum 20 ford exaction between industrial and residential portion (20 use structures, and 20 foot separation between industrial and residential principal use structures, and limiting building intensities and height to those permitted by the property's zoning and land use designations; upon application of Anclote Road Industrial Park Inc. through George P. Stamas or Paul J. Wikle, Representatives

and

An Ordinance amending the Future Land Use Map of Pinellas County, Florida by changing the Land Use designation of approximately 11.23 acres located at 500 Anclote Road In the unincorporated area of Tarpon Springs (a portion of parcel 02-27-15-90810-000-0010) located in Section 02, Township 27, Range 15; from Employment to Residential Low; and providing an effective date.

B. PROPOSED ORDINANCE AMENDING THE LAND DEVELOPMENT CODE

LDR-6-3-17 (Final Hearing)

AN ORDINANCE OF THE COUNTY OF PINELLAS AMENDING PINELLAS COUNTY CODE SECTIONS 138-1, 833, 857, AND 972 AND ADDING SECTION 138-1378; PROVIDING FOR LEGISLATIVE FINDINGS OF FACT; PROVIDING FOR INTENT AND PURPOSE; PROVIDING FOR AUTHORITY; PROVIDING FOR LOCATION, ZONING POHPOSE; PROVIDING FOR AUTHORITY; PROVIDING FOR LOCATION, ZONING, OPERATING CONDITIONS, AND NUMBER OF MEDICAL MARIJUANA DISPENSING FACILITIES AND TREATMENT CENTERS; PROVIDING FOR THE REPEAL OF PINELLAS COUNTY ORDINANCE NO. 17-05; PROVIDING FOR AREA EMBRACED; PROVIDING FOR SEVERABILITY; PROVIDING FOR INCLUSION IN THE PINELLAS COUNTY CODE; AND PROVIDING FOR AN EFFECTIVE DATE.

Any written arguments, evidence, explanations, studies, reports, petitions or other documentation that an applicant, proponent or opponent wishes to be provided to the Board of County Commissioners for their consideration in support of, or in opposition to, any of the applications proposed above should be submitted to the attention of the Pinellas County Zoning Manager, 440 Court Street, Fourth Floor, Clearwater, Florida 33756. Materials must be submitted at least one week (7 days) in advance of the advertised hearing. Hard copy written comments must be submitted on 81/2 x 11-inch paper.

The proposed Resolutions and Ordinance amending the Future Land Use Map and Zoning Atlas can be inspected by the public in the Pinellas County Planning Department, Land Use and Zoning Division, located at 440 Court Street, Fourth Floor, Clearwater, Florida 33756, or at the Pinellas County Board Records Department, located at 315 Court Street, Fifth Floor, Clearwater, Florida 33756. You can contact the Pinellas County Zoning Division at (727) 464-5047 or <u>zoning@pinellascounty.org</u> with any questions.

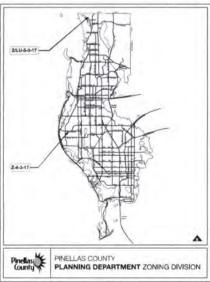
The proposed Amendment to the Pinellas County Land Development Code can b inspected by the public at the Pinellas County Planning Department, located at 31 Court Street, First Floor, Clearwater, Florida 33756. Send comments to this address or call the Department at (727) 464-8200. d at 310

Persons are advised that, if they decide to appeal any decision made at this meeting/ hearing, they will need a record of the proceedings, and, for such purpose, they may need to ensure that a verbatim record of the proceedings is made, which record includes the testimony and evidence upon which the appeal is

to be based

IF YOU ARE A PERSON WITH A DISABILITY WITH A DISABILITY WHO NEEDS ANY ACCOMMODATION IN ORDER TO PARTICIPATE IN THIS PROCEEDING, YOU ARE ENTITLED, AT NO COST TO YOU, TO THE PROVISION OF CERTAIN ASSISTANCE. WITHIN TWO WITHIN TWO (2) WORKING DAYS OF YOUR RECEIPT OF THIS NOTICE, PLEASE CONTACT THE OFFICE OF HUMAN RIGHTS, 400 (2) OF SOUTH FORT HARRISON AVENUE, SUITE 500, AVENUE, SUITE 500, CLEARWATER, FLORIDA 33756, (727) 464-4880 (VOICE), (727) 464-4062 TDD KEN BURKE, CLERK TO THE BOARD OF COUNTY COMMISSIONERS By Norman D. Loy Deputy Clerk

04/14/17



From: Sent: To: Subject: Attachments: Deirdre Almeida <dalmeida@tampabay.com> Friday, April 14, 2017 7:49 AM Bachteler, James J 4/14 affidavit for your records 455408 Proposed Amendments 455408 Proposed Amendments.pdf

Thank you,

Deirdre Almeida

Legal Advertising Representative **Citrus, Hernando, Pasco, Pinellas & Hillsborough** 11321 U.S. Highway 19 Port Richey, FL 34668 Direct **727-869-6276** 455408

Tampa Bay Times Published Daily

STATE OF FLORIDA } _{ss} **COUNTY OF Pinellas County**

Before the undersigned authority personally appeared Deirdre Almeida who on oath says that he/she is Legal Clerk of the Tampa Bay Times a daily newspaper printed in St. Petersburg, in Pinellas County, Florida; that the attached copy of advertisement, being a Legal Notice in the matter RE: Proposed Amendments was published in Tampa Bay Times: 4/14/17. in said newspaper in the issues of **B** Pinellas

Affiant further says the said Tampa Bay Times is a newspaper published in Pinellas County, Florida and that the said newspaper has heretofore been continuously published in said Pinellas County, Florida, each day and has been entered as a second class mail matter at the post office in said Pinellas County, Florida for a period of one year next preceding the first publication of the attached copy of advertisement, and affiant further says that he/she neither paid not promised any person, firm or corporation any discount, rebate, commission or refund for the purpose of securing this advertisement for publication in the

said newspap

Signature of Affiant

Sworn to and subscribed before me this 04/14/2017.

Male

Signiture of Notary Public

Personally known or produced identification

Type of identification produced



JEAN M MITOTES COMMISSION # GG009269 EXPIRES July 06, 2020

PROPOSED AMENDMENTS TO THE PINELLAS COUNTY FUTURE LAND USE MAP, ZONING ATLAS AND THE PINELLAS COUNTY LAND **DEVELOPMENT CODE**

The Pinellas County Board of County Commissionens proposes to adopt the following Ordinances and Resolutions amending the Pinellas County Future Land Lee Map, Zoring Atles, and the Land Development Code. A public hearing on the Ordinance will be held on Tuseday, April 25, 2017 at 6:00 pum. In the County Commission Assembly Room, Fifth Floor, Pinellas County Courthouse, 315 Court Street, Clearwater, Florida 33756.

Interested parties may appear at the hearing and be heard regarding the proposed Resolutions and Ordinances:

A, PROPOSED RESOLUTIONS AND ORDINANCE AMENDING THE ZONING ATLAS AND THE FUTURE LAND USE MAP

1. Q Z-4-3-17

Resolution changing the Zaning classification of approximately 0.5 acre locate 185 feet east of the southeast corner of the Walsingham Road and 131st Stra 185 feet east of the southeast corner of the Welsingham Road and 131st Street North Intersection in the unincorporated area of Largo (a portion of parcel 17-30-15-70632-100-0802); Page 253 of the Zoning Atlas, as being in Sociation 17, Township 30, Range 15; from C-1, Neighborhood Commercial to C-2, General Retail Commercial & Limited Services: upon application of Country Day World School LLC through V. Derek Oberschall, CSC Properties LLC, Representative. am Road and 131st Street

2. 0 Z/LU-5-3-17

Q 2/LU-5-3-17 Resolution changing the Zoning classification of approximately 11.23 acres located at 500 Anclote Road In the unincorporated area of Tarpon Springs (a portion of parcel 02-27-15-90810-000-0010); Page 4 of the Zoning Atlas, as being in Section 02, Township 27, Range 15; from M-1, Light Manufacturing & Industry to R-5, Urban Residential and a Development Agreement limiting the use of the Industrial portion (24.86 acres) of the subject property (parcel 02-27-15-90810-000-0010) (38.09 acres) to those uses permitted by the Einsteinment Land Use Map category, requiring a minimum 20 foot separation between industrial and residential principal use structures, and limiting building intensities and height to those permitted by the property's zoning and land use designations; yoon application of Anclote Road Industrial Park Inc. through George P. Stamas or Paul J. Wikle, Representatives,

and

An Ordinance amending the Future Land Use Map of Pinelias County, Florida by changing the Land Use designation of approximately 11.23 acres located at 500 Anciote Road in the unincorporated area of Tarpon Springs (a portion of perceil 02-27-15-90810-000-0010) located in Section 02, Township 27, Range 15; from Employment to Residential Low; and providing an effective date.

B. PROPOSED ORDINANCE AMENDING THE LAND DEVELOPMENT CODE

LDR-6-3-17 (Final Hearing)

AN ORDINANCE OF THE COUNTY OF PINELLAS AMENDING PINELLAS COUNTY CODE SECTIONS 138-1, 833, 857, AND 972 AND ADDING SECTION 138-1378; PROVIDING FOR LEGISLATIVE FINDINGS OF FACT; PROVIDING FOR INTENT AND PURPOSE; PROVIDING FOR ALTHORITY; PROVIDING FOR LOCATION, ZONING, OPERATING CONDITIONS, AND NUMBER OF MEDICAL MARILUANA DISPENSING FACILITIES AND TREATMENT CENTERS; PROVIDING FOR THE REPEAL OF PINELLAS COUNTY ORDINANCE NO, 17-05; PROVIDING FOR AREA EMBRACED; PROVIDING FOR SEVERABILITY; PROVIDING FOR INCLUSION IN THE PINELLAS COUNTY ORDINANCE ION AND FOR INCLUSION IN THE PINELLAS COUNTY CODE; AND PROVIDING FOR AN EFFECTIVE DATE

Any written arguments, evidence, explanations, studies, reports, petitions or other documentation that an applicant, proponent or opponent wishes to be provided to the Board of County Commissioners for their consideration in support of, or in opposition to, any of the applications proposed above should be submitted to the attention of the Pinelias County Zoning Manager, 440 Court Street, Fourth Floor. Clearwater, Florida 3756. Materials must be automitted at least one week (7 days) in advence of the advertised hearing. Hard copy written comments must be submitted on 81/2 x 11-inch paper. Daper.

The proposed Resolutions and Ordinance amending the Future Land Use Map and Zoning Alias can be inspected by the public in the Pinelas County Planning Department, Land Use and Zoning Division, located at 440 Court Street, Fourth Floor, Clearwater, Florida 33756, or at the Pinelas County Board Records Department, located at 315 Court Street, Fifth Floor, Clearwater, Florida 33756, You can contact the Pinelas County Zoning Division at (727) 484-5047 or <u>zoning@pinelascounty.con</u> with any questions.

The proposed Amendment to the Pinellas County Land Development Code can be inspected by the public at the Pinellas County Planning Department, located at 310 Court Street, Finst Floor, Clearwater, Florida 33756. Send comments to this address or call the Department at (727) 464-8200.

Persons are advised that, if they decide to appeal any decision made at this meeting hearing, they will need a record of the proceedings, and, for such purpose, they may need to ensure that a verbatim record of the proceedings is made, which record includes the testimony and evidence upon which the appeal is to be based.

IF YOU ARE A PERSON WITH A DISABILITY WHO NEEDS ANY ACCOMMODATION IN ORDER TO PARTICIPATE ORDER TO PARTICUPATE IN THIS PROCEEDING, YOU ARE ENTITLED, AT NO COST TO YOU, TO THE PROVISION OF CERTAIN ASSISTANCE. CERTAIN ASSISTANCE. WITHIN TWO (2) WORKING DAYS OF YOUR RECEIPT OF THIS NOTICE, PLEASE CONTACT THE OFFICE OF HUMAN RIGHTS, 400 SOUTH FORT HARRISON AUCHINE SUITE SOU AVENUE, SUITE 500, CLEARWATER, FLORIDA 33756, (727) 464-4880 (VOICE), (727) 464-4062 (TDD). KEN BURKE, CLERK TO THE BOARD OF COUNTY COMMISSIONERS By Norman D. Loy PINELLAS COUNTY Deputy Clerk Pinetes PLANNING DEPARTMENT TONING DWISKIN 04/14/17 455408

From:Deirdre Almeida <dalmeida@tampabay.com>Sent:Wednesday, April 12, 2017 9:34 AMTo:BoardRecords,Subject:RE: TBT Ad 455408 - Notice of Public Hearing - Proposed Ordinances and Resolutions -
Pinellas Planning - TBT - 04-14-17

Thank you, Deirdre Almeida Legal Advertising Representative Citrus, Hernando, Pasco, Pinellas & Hillsborough 11321 U.S. Highway 19 Port Richey, FL 34668 Direct 727-869-6276

From: Bachteler, James J [mailto:jbachteler@co.pinellas.fl.us] On Behalf Of BoardRecords,
Sent: Wednesday, April 12, 2017 9:25 AM
To: Deirdre Almeida
Cc: Bailey, Glenn ; Vincent, Renea ; Swearengen, Scott M ; Swinton, Tammy M ; Loy, Norman ; Baxter, Kevin ; Smitke, Arlene L ; Young, Bernie C
Subject: RE: TBT Ad 455408 - Notice of Public Hearing - Proposed Ordinances and Resolutions - Pinellas Planning - TBT - 04-14-17

Good Morning, Tampa Bay Times.....

Pinellas County Board Records and the authorizing Pinellas County Departments have reviewed the Final Proof for Ad 455408 as attached. There are no further corrections or changes necessary to be made to this advertisement.

This Notice of Public Hearing advertisement is Good to Go for Publication in the Local / B Section of the Pinellas Edition, on Friday, 14 April 2017.

Please send the original Affidavit of Publication for the advertisement as it appears in the final printed edition of the paper and the advertisement Invoice to:

Norman D. Loy, Deputy Clerk Pinellas County Board Records Department 315 Court Street, Fifth Floor Clearwater, Florida 33756.

Thank You for Your Assistance in the Processing and Publication of this Advertisement

1

James Bachteler Deputy Clerk Pinellas County Board Records Department Office of Ken Burke, Clerk of the Circuit Court and Comptroller 315 Court Street, 5th Floor, Clearwater, Florida 33756 (727) 464-4334 | Fax (727) 464-4716 www.mypinellasclerk.org

From: Sent: To:	Bachteler, James J Wednesday, April 12, 2017 8:58 AM Vincent, Renea		
Cc: Subject:	Bailey, Glenn; Swearengen, Scott M; Loy, Norman RE: Corrected Proof for TBT AD 455408 - Notice of Public Hearing for Proposed Ordinances		
	and Resolutions - Pinellas Planni	ng - BCC 042517	
Tracking:	Recipient	Read	
	Vincent, Renea	Read: 4/12/2017 9:14 AM	
	Bailey, Glenn	Read: 4/12/2017 9:09 AM	
	Swearengen, Scott M	Read: 4/12/2017 10:04 AM	
	Loy, Norman		

Thank You, Renea.

From: Vincent, Renea
Sent: Wednesday, April 12, 2017 8:25 AM
To: Bachteler, James J <jbachteler@co.pinellas.fl.us>
Subject: RE: Corrected Proof for TBT AD 455408 - Notice of Public Hearing for Proposed Ordinances and Resolutions - Pinellas Planning - BCC 042517

Looks good for me as well.

Renea Vincent, AICP

Director, Pinellas County Planning

Pinellas County Planning

(tell us how we are doing!) www.pinellascounty.org/surveys/plan

310 Court St.

Clearwater, FL 33756

(727) 464-5698

rvincent@pinellascounty.org

All government correspondence is subject to the public records law.

From: Bachteler, James J Sent: Tuesday, April 11, 2017 3:00 PM

To: Bailey, Glenn <<u>gbailey@co.pinellas.fl.us</u>>; Vincent, Renea <<u>rvincent@co.pinellas.fl.us</u>>; Swearengen, Scott M <<u>sswearengen@co.pinellas.fl.us</u>>; Swinton, Tammy M <<u>tswinton@co.pinellas.fl.us</u>>

Cc: Loy, Norman <<u>nloy@co.pinellas.fl.us</u>>; Young, Bernie C <<u>bcyoung@co.pinellas.fl.us</u>>

Subject: FW: Corrected Proof for TBT AD 455408 - Notice of Public Hearing for Proposed Ordinances and Resolutions -Pinellas Planning - BCC 042517

The attached is the CORRECT revised Proof the be reviewed.

Good Afternoon.....

The attached *PDF* file is for the <u>CORRECTED</u> Proof from the *Tampa Bay Times* for the Notice of Public Hearing advertisement for Proposed Ordinances and Resolutions from Pinellas Planning for BCC 25 April 2017.

Please carefully review this Final Proof and make any necessary Final corrections or changes and submit to Board Records as soon as possible.

The deadline for release of this advertisement for publication is tomorrow morning, Wednesday, at 9:00 a.m.

If there any questions, please call 464-4334.

Thank You for Your review and Input.

James Bachteler

Deputy Clerk Pinellas County Board Records Department Office of Ken Burke, Clerk of the Circuit Court and Comptroller 315 Court Street, Fifth Floor, Clearwater, Florida 33756 (727) 464-4334 | Fax (727) 464-4716 www.mypinellasclerk.org

From:	Bachteler, James J
Sent:	Wednesday, April 12, 2017 8:03 AM
To:	Bailey, Glenn
Cc:	Swearengen, Scott M; Vincent, Renea
Subject:	RE: Corrected Proof for TBT AD 455408 - Notice of Public Hearing for Proposed Ordinances and Resolutions - Pinellas Planning - BCC 042517

Thank You for your review.

From: Bailey, Glenn
Sent: Tuesday, April 11, 2017 4:12 PM
To: Bachteler, James J <jbachteler@co.pinellas.fl.us>
Subject: RE: Corrected Proof for TBT AD 455408 - Notice of Public Hearing for Proposed Ordinances and Resolutions - Pinellas Planning - BCC 042517

My items appear accurate.

Glenn Bailey, AICP Pinellas County Planning Department (727) 464-5640 gbailey@pinellascounty.org All government correspondence is subject to the public records law.

From: Bachteler, James J
Sent: Tuesday, April 11, 2017 3:00 PM
To: Bailey, Glenn <<u>gbailey@co.pinellas.fl.us</u>>; Vincent, Renea <<u>rvincent@co.pinellas.fl.us</u>>; Swearengen, Scott M
<<u>sswearengen@co.pinellas.fl.us</u>>; Swinton, Tammy M <<u>tswinton@co.pinellas.fl.us</u>>
Cc: Loy, Norman <<u>nloy@co.pinellas.fl.us</u>>; Young, Bernie C <<u>bcyoung@co.pinellas.fl.us</u>>
Subject: FW: Corrected Proof for TBT AD 455408 - Notice of Public Hearing for Proposed Ordinances and Resolutions - Pinellas Planning - BCC 042517

The attached is the CORRECT revised Proof the be reviewed.

Good Afternoon.....

The attached **PDF** file is for the <u>CORRECTED</u> Proof from the **Tampa Bay Times** for the Notice of Public Hearing advertisement for Proposed Ordinances and Resolutions from Pinellas Planning for BCC 25 April 2017.

Please carefully review this **Final Proof** and make any necessary Final corrections or changes and submit to Board Records as soon as possible.

The deadline for release of this advertisement for publication is tomorrow morning, Wednesday, at 9:00 a.m.

If there any questions, please call 464-4334.

Thank You for Your review and Input.

James Backteler

Deputy Clerk Pinellas County Board Records Department Office of Ken Burke, Clerk of the Circuit Court and Comptroller 315 Court Street, Fifth Floor, Clearwater, Florida 33756 (727) 464-4334 | Fax (727) 464-4716 www.mypinellasclerk.org

From: Sent: To: Subject: Attachments: Deirdre Almeida <dalmeida@tampabay.com> Tuesday, April 11, 2017 2:41 PM Bachteler, James J REVISED proof 455408 attached 455408-1.PDF

Thank you,

Deirdre Almeida

Legal Advertising Representative **Citrus, Hernando, Pasco, Pinellas & Hillsborough** 11321 U.S. Highway 19 Port Richey, FL 34668 Direct **727-869-6276** LEGAL NOTICE

PROPOSED AMENDMENTS TO THE PINELLAS COUNTY FUTURE LAND USE MAP, ZONING ATLAS AND THE PINELLAS COUNTY LAND DEVELOPMENT CODE

The Pinellas County Board of County Commissioners proposes to adopt the following Ordinances and Resolutions amending the Pinellas County Future Land Use Map, Zoning Atlas, and the Land Development Code. A public hearing on the Ordinance will be held on **Tuesday, April 25, 2017** at **6:00 p.m.** in the County Commission Assembly Room, Fifth Floor, Pinellas County Courthouse, 315 Court Street, Clearwater, Florida 33756.

Interested parties may appear at the hearing and be heard regarding the proposed Resolutions and Ordinances:

A. PROPOSED RESOLUTIONS AND ORDINANCE AMENDING THE ZONING ATLAS AND THE FUTURE LAND USE MAP

1. Q Z-4-3-17

Resolution changing the Zoning classification of approximately 0.5 acre located 185 feet east of the southeast corner of the Walsingham Road and 131st Street North intersection in the unincorporated area of Largo (a portion of parcel 17-30-15-70632-100-0802); Page 253 of the Zoning Atlas, as being in Section 17, Township 30, Range 15; from C-1, Neighborhood Commercial to C-2, General Retail Commercial & Limited Services; upon application of Country Day World School LLC through V. Derek Oberschall, CSC Properties LLC, Representative,

2. Q Z/LU-5-3-17

Resolution changing the Zoning classification of approximately 11.23 acres located at 500 Anclote Road in the unincorporated area of Tarpon Springs (a portion of parcel 02-27-15-90810-000-0010); Page 4 of the Zoning Atlas, as being in Section 02, Township 27, Range 15; from M-1, Light Manufacturing & Industry to R-5, Urban Residential and a Development Agreement limiting the use of the industrial portion (24.86 acres) of the subject property (parcel 02-27-15-90810-000-0010) (36.09 acres) to those uses permitted by the Employment Future Land Use Map category, requiring a minimum 20 foot separation between industrial and residential principal use structures, and limiting building intensities and height to those permitted by the property's zoning and land use designations; upon application of Anclote Road Industrial Park Inc. through George P. Stamas or Paul J. Wikle, Representatives,

and

An Ordinance amending the Future Land Use Map of Pinellas County, Florida by changing the Land Use designation of approximately 11.23 acres located at 500 Anclote Road in the unincorporated area of Tarpon Springs (a portion of parcel 02-27-15-90810-000-0010) located in Section 02, Township 27, Range 15; from Employment to Residential Low; and providing an effective date.

B. PROPOSED ORDINANCE AMENDING THE LAND DEVELOPMENT CODE

LDR-6-3-17 (Final Hearing)

AN ORDINANCE OF THE COUNTY OF PINELLAS AMENDING PINELLAS COUNTY CODE SECTIONS 138-1, 833, 857, AND 972 AND ADDING SECTION 138-1378; PROVIDING FOR LEGISLATIVE FINDINGS OF FACT; PROVIDING FOR INTENT AND PURPOSE; PROVIDING FOR AUTHORITY; PROVIDING FOR LOCATION, ZONING, OPERATING CONDITIONS, AND NUMBER OF MEDICAL MARIJUANA DISPENSING FACILITIES AND TREATMENT CENTERS; PROVIDING FOR THE REPEAL OF PINELLAS COUNTY ORDINANCE NO. 17-05; PROVIDING FOR AREA EMBRACED; PROVIDING FOR SEVERABILITY; PROVIDING FOR INCLUSION IN THE PINELLAS COUNTY CODE; AND PROVIDING FOR AN EFFECTIVE DATE.

Any written arguments, evidence, explanations, studies, reports, petitions or other documentation that an applicant, proponent or opponent wishes to be provided to the Board of County Commissioners for their consideration in support of, or in opposition to, any of the applications proposed above should be submitted to the attention of the Pinellas County Zoning Manager, 440 Court Street, Fourth Floor, Clearwater, Florida 33756. Materials must be submitted at least one week (7 days) in advance of the advertised hearing. Hard copy written comments must be submitted on 81/2 x 11-inch paper.

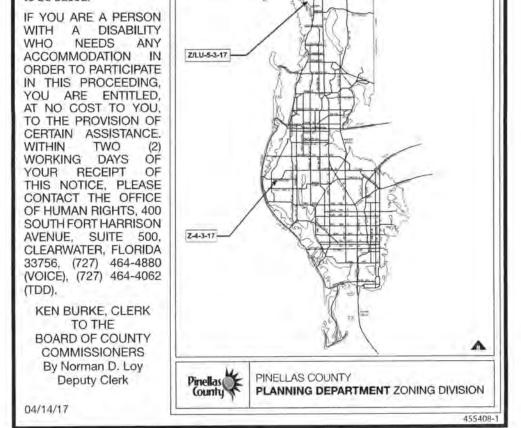
The proposed Resolutions and Ordinance amending the Future Land Use Map and Zoning Atlas can be inspected by the public in the Pinellas County Planning Department, Land Use and Zoning Division, located at 440 Court Street, Fourth Floor, Clearwater, Florida 33756, or at the Pinellas County Board Records Department, located at 315 Court Street, Fifth Floor, Clearwater, Florida 33756. You can contact the Pinellas County Zoning Division at (727) 464-5047 or zoning@pinellascounty.org with any questions.

The proposed Amendment to the Pinellas County Land Development Code can be inspected by the public at the Pinellas County Planning Department, located at 310 Court Street, First Floor, Clearwater, Florida 33756. Send comments to this address or call the Department at (727) 464-8200.

Persons are advised that, if they decide to appeal any decision made at this meeting/ hearing, they will need a record of the proceedings, and, for such purpose, they may need to ensure that a verbatim record of the proceedings is made, which record includes the testimony and evidence

upon which the appeal is to be based.

B 55.71 1



From:Deirdre Almeida <dalmeida@tampabay.com>Sent:Tuesday, April 11, 2017 2:37 PMTo:Bachteler, James JSubject:RE: Corrections to Proof TBT AD 455408 Pinellas Planning - BCC 042517

Thank you Jim. Will send a revised as soon as available.

Thank you,

Deirdre Almeida

Legal Advertising Representative Citrus, Hernando, Pasco, Pinellas & Hillsborough 11321 U.S. Highway 19 Port Richey, FL 34668 Direct 727-869-6276

From: Bachteler, James J [mailto:jbachteler@co.pinellas.fl.us]
Sent: Tuesday, April 11, 2017 2:22 PM
To: Deirdre Almeida <dalmeida@tampabay.com>
Subject: RE: Corrections to Proof TBT AD 455408 Pinellas Planning - BCC 042517

Good Afternoon, Deirdre.....

The attached **PDF** file shows the following **Corrections** to be made to Ad **455408**:

- In the Paragraph under 1. Q Z-4-3-17: As indicated on the PDF, the Parcel Number should be written to match the other parcel numbers in this ad. This Parcel Number should read: "......17-30-15-70632-100-0802...." Using DASHES in place of the forward slash (/).
- In the Paragraph beginning with "Any written arguments....." on the last Line beginning with "...advertised hearing.." the reference to paper size should be corrected as indicated.
 This line should read as follows: "......Hard copy written comments must be submitted on 8-1/2 x 11-inch paper."

This is standard for these ads. The asterisk shown is incorrect and needs to be changed to an " x ".

3. If possible, please enlarge the Map vertically to give more legibility to the identification of Zoning Case tabs as indicated. There is space to allow for this.

Once these corrections have been implemented, please provide a new Proof for review.

Thank You and Have A Pleasant Afternoon

James Backteler

Deputy Clerk Pinellas County Board Records Department Office of Ken Burke, Clerk of the Circuit Court and Comptroller LEGAL NOTICE

PROPOSED AMENDMENTS TO THE PINELLAS COUNTY FUTURE LAND USE MAP, ZONING ATLAS AND THE PINELLAS COUNTY LAND DEVELOPMENT CODE

The Pinellas County Board of County Commissioners proposes to adopt the following Ordinances and Resolutions amending the Pinellas County Future Land Use Map, Zoning Atlas, and the Land Development Code. A public hearing on the Ordinance will be held on **Tuesday, April 25, 2017** at **6:00 p.m.** in the County Commission Assembly Room, Fifth Floor, Pinellas County Courthouse, 315 Court Street, Clearwater, Florida 33756.

Interested parties may appear at the hearing and be heard regarding the proposed Resolutions and Ordinances:

A. PROPOSED RESOLUTIONS AND ORDINANCE AMENDING THE ZONING ATLAS AND THE FUTURE LAND USE MAP

1. Q Z-4-3-17

PARCER NUMBER:

CHANGE "/" TO "-" DASHES BETWERT NUMBERS TO MATCH OTHER S Resolution changing the Zoning classification of approximately 0.5 acre located 185 feet east of the southeast corner of the Walsingham Road and 131st Street North intersection in the unincorporated area of Largo (a portion of parcel 17/30/15/70632/100/0802); Page 253 of the Zoning Atlas, as being in Section 17, Township 30, Range 15; from C-1, Neighborhood Commercial to C-2, General Retail Commercial & Limited Services; upon application of Country Day World School LLC through V. Derek Oberschall, CSC Properties LLC, Representative.

2. Q Z/LU-5-3-17

Resolution changing the Zoning classification of approximately 11.23 acres located at 500 Anclote Road in the unincorporated area of Tarpon Springs (a portion of parcel 02-27-15-90810-000-0010); Page 4 of the Zoning Atlas, as being in Section 02, Township 27, Range 15; from M-1, Light Manufacturing & Industry to R-5, Urban Residential and a Development Agreement limiting the use of the industrial portion (24.86 acres) of the subject property (parcel 02-27-15-90810-000-0010) (36.09 acres) to those uses permitted by the Employment Future Land Use Map category, requiring a minimum 20 foot separation between industrial and residential principal use structures, and limiting building intensities and height to those permitted by the property's zoning and land use designations; upon application of Anclote Road Industrial Park Inc. through George P. Stamas or Paul J. Wikle, Representatives,

and

An Ordinance amending the Future Land Use Map of Pinellas County, Florida by changing the Land Use designation of approximately 11.23 acres located at 500 Anclote Road in the unincorporated area of Tarpon Springs (a portion of parcel 02-27-15-90810-000-0010) located in Section 02, Township 27, Range 15; from Employment to Residential Low; and providing an effective date.

B. PROPOSED ORDINANCE AMENDING THE LAND DEVELOPMENT CODE

LDR-6-3-17 (Final Hearing)

AN ORDINANCE OF THE COUNTY OF PINELLAS AMENDING PINELLAS COUNTY CODE SECTIONS 138-1, 833, 857, AND 972 AND ADDING SECTION 138-1378; PROVIDING FOR LEGISLATIVE FINDINGS OF FACT; PROVIDING FOR INTENT AND PURPOSE; PROVIDING FOR AUTHORITY; PROVIDING FOR LOCATION, ZONING, OPERATING CONDITIONS, AND NUMBER OF MEDICAL MARIJUANA DISPENSING FACILITIES AND TREATMENT CENTERS; PROVIDING FOR THE REPEAL OF PINELLAS COUNTY ORDINANCE NO. 17-05; PROVIDING FOR AREA EMBRACED; PROVIDING FOR SEVERABILITY; PROVIDING FOR INCLUSION IN THE PINELLAS COUNTY CODE; AND PROVIDING FOR AN EFFECTIVE DATE.

Any written arguments, evidence, explanations, studies, reports, petitions or other documentation that an applicant, proponent or opponent wishes to be provided to the Board of County Commissioners for their consideration in support of, or in opposition to, any of the applications proposed above should be submitted to the attention of the Pinellas County Zoning Manager, 440 Court Street, Fourth Floor, Clearwater, Florida 33756. Materials must be submitted at least one week (7 days) in advance of the advertised hearing. Hard copy written comments must be submitted on 81/2 * 11-inch paper.

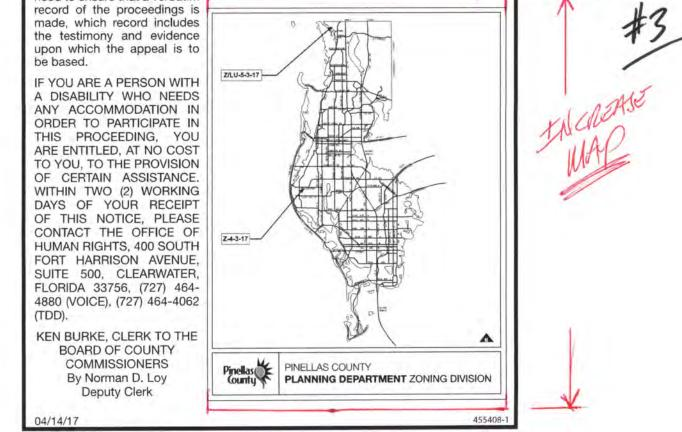
The proposed Resolutions and Ordinance amending the Future Land Use Map and Zoning Atlas can be inspected by the public in the Pinellas County Planning Department, Land Use and Zoning Division, located at 440 Court Street, Fourth Floor, Clearwater, Florida 33756, or at the Pinellas County Board Records Department, located at 315 Court Street, Fifth Floor, Clearwater, Florida 33756. You can contact the Pinellas County Zoning Division at (727) 464-5047 or <u>zoning@pinellascounty.org</u> with any questions.

The proposed Amendment to the Pinellas County Land Development Code can be inspected by the public at the Pinellas County Planning Department, located at 310 Court Street, First Floor, Clearwater, Florida 33756. Send comments to this address or call the Department at (727) 464-8200.

Persons are advised that, if they decide to appeal any decision made at this meeting/ hearing, they will need a record of the proceedings, and, for such purpose, they may need to ensure that a verbatim

8/2× Il-inal

f-25-11



From:	Bachteler, James J
Sent:	Tuesday, April 11, 2017 1:53 PM
To:	Bailey, Glenn; Vincent, Renea; Swearengen, Scott M; Swinton, Tammy M
Cc:	Loy, Norman; Young, Bernie C
Subject:	RE: Proof TBT AD 455408 Notice of Public Hearing for Proposed Ordinances and Resolutions - Pinellas Planning - BCC 042517
Attachments:	Proof_TBT_AD_455408 _NoticePublicHearing_ProposedOrdinancesResolutions_PinellasPlanning_BCC_042517.pdf

Good Morning.....

The attached PDF file is for the **Proof** from the **Tampa Bay Times** for the **Notice of Public Hearing** advertisement for Proposed Ordinances and Resolutions from Pinellas Planning for **BCC 25 April 2017**.

Please carefully review this Proof and make any necessary corrections or changes in addition to that already notated. Please submit the corrections or changes to Board Records as soon as possible in order to have the final proof received back from the Times later today.

If there any questions, please call 464-4334.

Thank You for Your review and Input.

James Bachteler

Deputy Clerk Pinellas County Board Records Department Office of Ken Burke, Clerk of the Circuit Court and Comptroller 315 Court Street, Fifth Floor, Clearwater, Florida 33756 (727) 464-4334 | Fax (727) 464-4716 www.mypinellasclerk.org

From: Sent: To: Subject: Attachments: Deirdre Almeida <dalmeida@tampabay.com> Tuesday, April 11, 2017 8:32 AM Bachteler, James J Proof 455408 attached 455408-1.PDF

Good morning Jim,

I was in Georgia and just returned today. Please see your proof for this Friday edition.

Thank you,

Deirdre Almeida

Legal Advertising Representative Citrus, Hernando, Pasco, Pinellas & Hillsborough 11321 U.S. Highway 19 Port Richey, FL 34668 Direct 727-869-6276

From: Bachteler, James J [mailto:jbachteler@co.pinellas.fl.us]
Sent: Monday, April 10, 2017 1:03 PM
To: Deirdre Almeida <dalmeida@tampabay.com>
Subject: RE: 4-7 affidavit 454640 Public Meeting

Good Afternoon, Deirdre.....

Is there a status of the Proof for Ad 455408?

Thank You and Have A Pleasant Afternoon

James Backteler

Deputy Clerk Pinellas County Board Records Department Office of Ken Burke, Clerk of the Circuit Court and Comptroller 315 Court Street, Fifth Floor, Clearwater, Florida 33756 (727) 464-4334 | Fax (727) 464-4716 www.mypinellasclerk.org

Tell us how we're doing by filling out a comment card!

From: Deirdre Almeida [mailto:dalmeida@tampabay.com] Sent: Wednesday, April 05, 2017 1:41 PM To: Bachteler, James J <<u>ibachteler@co.pinellas.fl.us</u>> Subject: RE: 4-7 affidavit 454640 Public Meeting

Production has scheduled to release to me Monday 11:00

Thank you,

Deirdre Almeida

Legal Advertising Representative **Citrus, Hernando, Pasco, Pinellas & Hillsborough** 11321 U.S. Highway 19 Port Richey, FL 34668 Direct **727-869-6276**

From: Bachteler, James J [<u>mailto:jbachteler@co.pinellas.fl.us</u>] Sent: Wednesday, April 05, 2017 1:38 PM To: Deirdre Almeida <<u>dalmeida@tampabay.com</u>> Subject: RE: 4-7 affidavit 454640 Public Meeting

Is there a status update on the proof for ad 455408 scheduled for publication on Friday, 14 April 2017.

From: Deirdre Almeida [mailto:dalmeida@tampabay.com] Sent: Wednesday, April 05, 2017 1:23 PM To: Bachteler, James J <<u>jbachteler@co.pinellas.fl.us</u>> Subject: 4-7 affidavit 454640 Public Meeting

I will be out of the office tomorrow and Friday. The legal notice(s) have been verified for newsprint so I am sending the affidavit(s) out today. Please note, affidavits are not for legal use until their effective publication date. Thank you

Deirdre Almeida

Legal Advertising Representative Citrus, Hernando, Pasco, Pinellas & Hillsborough 11321 U.S. Highway 19 Port Richey, FL 34668 Direct 727-869-6276 LEGAL NOTICE

PROPOSED AMENDMENTS TO THE PINELLAS COUNTY FUTURE LAND USE MAP, ZONING ATLAS AND THE PINELLAS COUNTY LAND DEVELOPMENT CODE

The Pinellas County Board of County Commissioners proposes to adopt the following Ordinances and Resolutions amending the Pinellas County Future Land Use Map, Zoning Attas, and the Land Development Code. A public hearing on the Ordinance will be held on **Tuesday, April 25, 2017** at 6:00 p.m. in the County Commission Assembly Room, Fifth Floor, Pinellas County Courthouse, 315 Court Street, Clearwater, Florida 33756.

Interested parties may appear at the hearing and be heard regarding the proposed Resolutions and Ordinances:

A. PROPOSED RESOLUTIONS AND ORDINANCE AMENDING THE ZONING ATLAS AND THE FUTURE LAND USE MAP

1. Q Z-4-3-17

Resolution changing the Zoning classification of approximately 0.5 acre located 185 feet east of the southeast corner of the Walsingham Road and 131st Street North intersection in the unincorporated area of Largo (a portion of parcel 17/30/15/70632/100/0802); Page 253 of the Zoning Atlas, as being in Section 17, Township 30, Range 15; from C-1, Neighborhood Commercial to C-2, General Retail Commercial & Limited Services; upon application of Country Day World School LLC through V. Derek Oberschall, CSC Properties LLC, Representative,

2. Q Z/LU-5-3-17

Resolution changing the Zoning classification of approximately 11.23 acres located at 500 Anclote Road in the unincorporated area of Tarpon Springs (a portion of parcel 02-27-15-90810-000-0010); Page 4 of the Zoning Atlas, as being in Section 02, Township 27, Range 15; from M-1, Light Manufacturing & Industry to R-5. Urban Residential and a Development Agreement limiting the use of the industrial portion (24.86 acres) of the subject property (parcel 02-27-15-90810-000-0010) (36.09 acres) to those uses permitted by the Employment Future Land Use Map category, requiring a minimum 20 foot separation between industrial and residential principal use structures, and limiting building intensities and height to those permitted by the property's zoning and land use designations; upon application of Anclote Road Industrial Park Inc. through George P. Stamas or Paul J. Wikle, Representatives,

and

An Ordinance amending the Future Land Use Map of Pinellas County, Florida by changing the Land Use designation of approximately 11.23 acres located at 500 Anclote Road in the unincorporated area of Tarpon Springs (a portion of parcel 02-27-15-90810-000-0010) located in Section 02, Township 27, Range 15; from Employment to Residential Low; and providing an effective date.

B. PROPOSED ORDINANCE AMENDING THE LAND DEVELOPMENT CODE

LDR-6-3-17 (Final Hearing)

AN ORDINANCE OF THE COUNTY OF PINELLAS AMENDING PINELLAS COUNTY CODE SECTIONS 138-1, 833, 857, AND 972 AND ADDING SECTION 138-1378; PROVIDING FOR LEGISLATIVE FINDINGS OF FACT; PROVIDING FOR INTENT AND PURPOSE; PROVIDING FOR AUTHORITY; PROVIDING FOR LOCATION, ZONING, OPERATING CONDITIONS, AND NUMBER OF MEDICAL MARIJUANA DISPENSING FACILITIES AND TREATMENT CENTERS; PROVIDING FOR ANEL REPEAL OF PINELLAS COUNTY ORDINANCE NO. 17-05; PROVIDING FOR AREA EMBRACED; PROVIDING FOR SEVERABILITY; PROVIDING FOR INCLUSION IN THE PINELLAS COUNTY CODE; AND PROVIDING FOR AN EFFECTIVE DATE.

Any written arguments, evidence, explanations, studies, reports, petitions or other documentation that an applicant, proponent or opponent wishes to be provided to the Board of County Commissioners for their consideration in support of, or in opposition to, any of the applications proposed above should be submitted to the attention of the Pinellas County Zoning Manager, 440 Court Street, Fourth Floor, Clearwater, Florida 33756. Materials must be submitted at least one week (7 days) in advance of the advertised hearing. Hard copy written comments must be submitted on 81/2 * 11-inch paper.

The proposed Resolutions and Ordinance amending the Future Land Use Map and Zoning Atlas can be inspected by the public in the Pinellas County Planning Department, Land Use and Zoning Division, located at 440 Count Street, Fourth Floor, Clearwater, Florida 33756, or at the Pinellas County Board Records Department, located at 315 Court Street, Fifth Floor, Clearwater, Florida 33756. You can contact the Pinellas County Zoning Division at (727) 464-5047 or <u>zoning@pinellascounty.org</u> with any guestions.

The proposed Amendment to the Pinelias County Land Development Code can be inspected by the public at the Pinelias County Planning Department, located at 310 Court Street, First Floor, Clearwater, Florida 33756. Send comments to this address or call the Department at (727) 464-8200.

Persons are advised that, if they decide to appeal any decision made at this meeting/ hearing, they will need a record of the proceedings, and, for such purpose, they may need to ensure that a verbatim

record of the proceedings is made, which record includes the testimony and evidence upon which the appeal is to be based.

IF YOU ARE A PERSON WITH A DISABILITY WHO NEEDS ANY ACCOMMODATION IN ORDER TO PARTICIPATE IN THIS PROCEEDING, YOU ARE ENTITLED, AT NO COST TO YOU, TO THE PROVISION OF CERTAIN ASSISTANCE. WITHIN TWO (2) WORKING DAYS OF YOUR RECEIPT OF THIS NOTICE. PLEASE CONTACT THE OFFICE OF HUMAN RIGHTS, 400 SOUTH FORT HARRISON AVENUE, SUITE 500, CLEARWATER, FLORIDA 33756, (727) 464-4062 (TDD),

KEN BURKE, CLERK TO THE BOARD OF COUNTY COMMISSIONERS By Norman D. Loy Deputy Clerk



From: Sent: To: Subject: Deirdre Almeida <dalmeida@tampabay.com> Wednesday, April 05, 2017 1:41 PM Bachteler, James J RE: 4-7 affidavit 454640 Public Meeting

Production has scheduled to release to me Monday 11:00

Thank you,

Deirdre Almeida

Legal Advertising Representative Citrus, Hernando, Pasco, Pinellas & Hillsborough 11321 U.S. Highway 19 Port Richey, FL 34668 Direct 727-869-6276

From: Bachteler, James J [mailto:jbachteler@co.pinellas.fl.us] Sent: Wednesday, April 05, 2017 1:38 PM To: Deirdre Almeida <dalmeida@tampabay.com> Subject: RE: 4-7 affidavit 454640 Public Meeting

Is there a status update on the proof for ad 455408 scheduled for publication on Friday, 14 April 2017.

From: Deirdre Almeida [mailto:dalmeida@tampabay.com] Sent: Wednesday, April 05, 2017 1:23 PM To: Bachteler, James J <<u>ibachteler@co.pinellas.fl.us</u>> Subject: 4-7 affidavit 454640 Public Meeting

I will be out of the office tomorrow and Friday. The legal notice(s) have been verified for newsprint so I am sending the affidavit(s) out today. Please note, affidavits are not for legal use until their effective publication date. Thank you

Deirdre Almeida

Legal Advertising Representative Citrus, Hernando, Pasco, Pinellas & Hillsborough 11321 U.S. Highway 19 Port Richey, FL 34668 Direct 727-869-6276

Tampa Bay Times

Ad Proof

-Ad Proof-

This is the proof of your ad scheduled to run on the dates indicated below. Please proof read carefully if changes are needed. please contact us prior to deadline at

or email at dalmeida@tampabay.com.

Date:		Publications:
Dale.	04/04/17	Tampa Bay Times
Account #:	107095	
Company:	BOARD RECORDS	
DEPARTMENT		Zones or
		Sections:
Contact:		B Pinellas
Address:	315 COURT ST 5TH	
LOOR		
	CLEARWATER, FL	
	33756	
		Classification:
Telephone:	(727) 464-3464	0
Fax:	(727) 464-4716	
Ad ID:	455408	
		11
Start	04/14/17	
	04/14/17	
	04/14/17 04/14/17	
Stop: Total Cost:	04/14/17 \$1,370.00	
Stop: Total Cost: Billed Lines:	04/14/17 \$1,370.00 0.0	
Stop: Total Cost: Billed Lines: Total Depth:	04/14/17 \$1,370.00 0.0	
Stop: Total Cost: Billed Lines:	04/14/17 \$1,370.00 0.0	
Stop: Total Cost: Billed Lines: Total Depth: # of Inserts:	04/14/17 \$1,370.00 0.0	
Stop: <u>Total Cost:</u> Billed Lines: Total Depth: # of Inserts: Phone #	04/14/17 \$1,370.00 0.0 12.0	
Stop: <u>Total Cost:</u> Billed Lines: Total Depth: # of Inserts: Phone #	04/14/17 \$1,370.00 0.0	
Stop: <u>Total Cost:</u> Billed Lines: Total Depth: # of Inserts: Phone #	04/14/17 \$1,370.00 0.0 12.0	
Stop: <u>Total Cost:</u> Billed Lines: Total Depth: # of Inserts: Phone #	04/14/17 \$1,370.00 0.0 12.0	
Stop: <u>Total Cost:</u> Billed Lines: Total Depth: # of Inserts: Phone #	04/14/17 \$1,370.00 0.0 12.0	

4-25-17

From:	Bachteler, James J on behalf of BoardRecords,	
Sent:	Tuesday, April 04, 2017 10:14 AM	
То:	'Deirdre Almeida'	
Cc:	Loy, Norman; Bailey, Glenn; Vincent, Renea; Swearengen, Scott M; Swinton, Tammy M; Baxter, Kevin; Smitke, Arlene L; Young, Bernie C	
Subject:	RE: Notice of Public Hearing - BCC 04-25-17 - Proposed Amendments - PlanningZoning - Tampa Bay Times - 04-14-17	
Attachments:	BCC_042517_NoticePublicHearing_ProposedAmendments_PlanningZoning_TBT_ 041417.docx; BCC_042517_Ad_Map_TBT_041417.pdf	
Tracking:	Recipient	Read
	'Deirdre Almeida'	
	Loy, Norman	
	Bailey, Glenn	Read: 4/4/2017 10:14 AM
	Vincent, Renea	
	Swearengen, Scott M	Read: 4/4/2017 10:25 AM
	Swinton, Tammy M	
	Baxter, Kevin	
	Smitke, Arlene L	
	Young, Bernie C	

REQUEST FOR ADVERTISING OF NOTICE OF PUBLIC HEARING – Planning and Zoning Amendments

TO: TAMPA BAY TIMES ATTENTION: DEIRDRE ALMEIDA

FROM: PINELLAS COUNTY BOARD RECORDS DEPARTMENT ACCOUNT: 107095

SUBMITTAL DATE: 4 APRIL 2017

PUBLICATION DATE: FRIDAY, 14 APRIL 2017 COUNTY EDITION: PINELLAS – Local/B Section

Good Morning:

Attached herewith is an *MS WORD* file for a NOTICE OF PUBLIC HEARING advertisement to be published in your Friday, 14 April 2017 issue.

Also attached is a **PDF** file for a **Map** to be incorporated into the advertisement.

This advertisement is to be published as a 2-column by 10 inch ad with an 18 point header.

Do not print in the Legal Notices / Classifieds Section.

Please provide a proof copy for review when available, but no later than MONDAY Afternoon, 10 APRIL 2017.

Please send this Proof to the BoardRecords@pinellascounty.org address.

The proof should be representative of the layout of the ad copy provided, with the Map at the bottom right corner of the ad layout. The Map is to be as legible as possible within the space allotted and with a <u>SINGLE</u> border.

<u>Indentations</u> should appear on the proof layout exactly as shown on the original copy layout submitted. <u>There should be no hyphenated wording.</u>

Please <u>review</u> the proof <u>before</u> sending it to Pinellas County Board Records to ensure that it is correct for these requested parameters.

Please send the original **Affidavit of Publication** of the advertisement as it appears in the **final printed edition** of the paper and the advertisement **Invoice** to:

Norman D. Loy, Deputy Clerk Pinellas County Board Records Department 315 Court Street, Fifth Floor Clearwater, Florida 33756

Thank You for your assistance in the publication of this advertisement.

James Bachteler

Deputy Clerk Pinellas County Board Records Department Office of Ken Burke, Clerk of the Circuit Court and Comptroller 315 Court Street, Fifth Floor, Clearwater, Florida 33756 (727) 464-4334 | Fax (727) 464-4716 www.mypinellasclerk.org

Tell us how we're doing by filling out a comment card!

PROPOSED AMENDMENTS TO THE PINELLAS COUNTY FUTURE LAND USE MAP, ZONING ATLAS AND THE PINELLAS COUNTY LAND DEVELOPMENT CODE

The Pinellas County Board of County Commissioners proposes to adopt the following Ordinances and Resolutions amending the Pinellas County Future Land Use Map, Zoning Atlas, and the Land Development Code. A public hearing on the Ordinance will be held on Tuesday April 25, 2017 at 6:00 p.m. in the County Commission Assembly Room, Fifth Floor, Pinellas County Courthouse, 315 Court Street, Clearwater, Florida 33756.

Interested parties may appear at the hearing and be heard regarding the proposed Resolutions and Ordinances:

A. PROPOSED RESOLUTIONS AND ORDINANCE AMENDING THE ZONING ATLAS AND THE FUTURE LAND USE MAP

1. Q Z-4-3-17

Resolution changing the Zoning classification of approximately 0.5 acre located 185 feet east of the southeast corner of the Walsingham Road and 131st Street North intersection in the unincorporated area of Largo (a portion of parcel 17/30/15/70632/100/0802); Page 253 of the Zoning Atlas, as being in Section 17, Township 30, Range 15; from C-1, Neighborhood Commercial to C-2, General Retail Commercial & Limited Services; upon application of Country Day World School LLC through V. Derek Oberschall, CSC Properties LLC, Representative.

2. Q Z/LU-5-3-17

Resolution changing the Zoning classification of approximately 11.23 acres located at 500 Anclote Road in the unincorporated area of Tarpon Springs (a portion of parcel 02-27-15-90810-000-0010); Page 4 of the Zoning Atlas, as being in Section 02, Township 27, Range 15; from M-1, Light Manufacturing & Industry to R-5, Urban Residential and a Development Agreement limiting the use of the industrial portion (24.86 acres) of the subject property (parcel 02-27-15-90810-000-0010) (36.09 acres) to those uses permitted by the Employment Future Land Use Map category, requiring a minimum 20 foot separation between industrial and residential principal use structures, and limiting building intensities and height to those permitted by the property's zoning and land use designations; upon application of Anclote Road Industrial Park Inc. through George P. Stamas or Paul J. Wikle, Representatives,

and

An Ordinance amending the Future Land Use Map of Pinellas County, Florida by changing the Land Use designation of approximately 11.23 acres located at 500 Anclote Road in the unincorporated area of Tarpon Springs (a portion of parcel 02-27-15-90810-000-0010) located in Section 02, Township 27, Range 15; from Employment to Residential Low; and providing an effective date.

B. PROPOSED ORDINANCE AMENDING THE LAND DEVELOPMENT CODE

LDR-6-3-17 (Final Hearing)

AN ORDINANCE OF THE COUNTY OF PINELLAS AMENDING PINELLAS COUNTY CODE SECTIONS 138-1, 833, 857, AND 972 AND ADDING SECTION 138-1378; PROVIDING FOR LEGISLATIVE FINDINGS OF FACT; PROVIDING FOR INTENT AND PURPOSE; PROVIDING FOR AUTHORITY; PROVIDING FOR LOCATION, ZONING, OPERATING CONDITIONS, AND NUMBER OF MEDICAL MARIJUANA DISPENSING FACILITIES AND TREATMENT CENTERS; PROVIDING FOR THE REPEAL OF PINELLAS COUNTY ORDINANCE NO. 17-05; PROVIDING FOR AREA EMBRACED; PROVIDING FOR SEVERABILITY; PROVIDING FOR INCLUSION IN THE PINELLAS COUNTY CODE; AND PROVIDING FOR AN EFFECTIVE DATE.

Any written arguments, evidence, explanations, studies, reports, petitions or other documentation that an applicant, proponent or opponent wishes to be provided to the Board of County Commissioners for their consideration in support of, or in opposition to, any of the applications proposed above should be submitted to the attention of the Pinellas County Zoning Manager, 440 Court Street, Fourth Floor, Clearwater, Florida 33756. Materials must be submitted at least one week (7 days) in advance of the advertised hearing. Hard copy written comments must be submitted on $8\frac{1}{2} \times 11$ -inch paper.

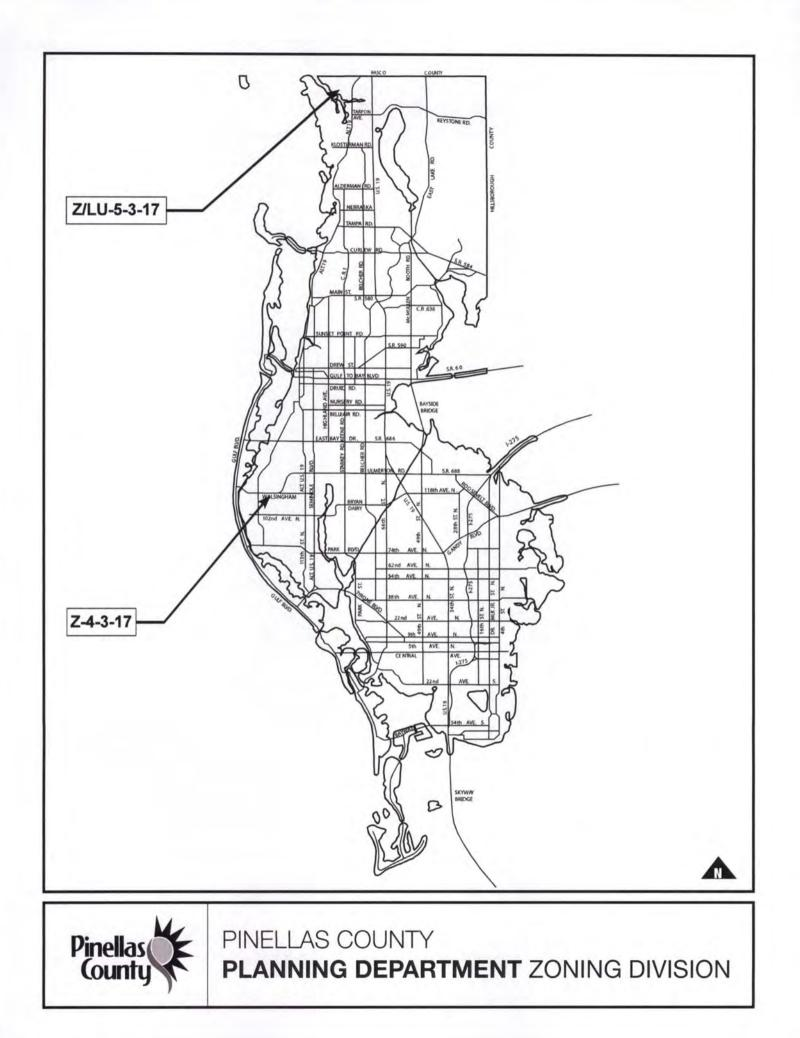
The proposed Resolutions and Ordinance amending the Future Land Use Map and Zoning Atlas can be inspected by the public in the Pinellas County Planning Department, Land Use and Zoning Division, located at 440 Court Street, Fourth Floor, Clearwater, Florida 33756, or at the Pinellas County Board Records Department, located at 315 Court Street, Fifth Floor, Clearwater, Florida 33756. You can contact the Pinellas County Zoning Division at (727) 464-5047 or zoning@pinellascounty.org with any questions.

The proposed Amendment to the Pinellas County Land Development Code can be inspected by the public at the Pinellas County Planning Department, located at 310 Court Street, First Floor, Clearwater, Florida 33756. Send comments to this address or call the Department at (727) 464-8200.

Persons are advised that, if they decide to appeal any decision made at this meeting/hearing, they will need a record of the proceedings, and, for such purpose, they may need to ensure that a verbatim record of the proceedings is made, which record includes the testimony and evidence upon which the appeal is to be based.

IF YOU ARE A PERSON WITH A DISABILITY WHO NEEDS ANY ACCOMMODATION IN ORDER TO PARTICIPATE IN THIS PROCEEDING, YOU ARE ENTITLED, AT NO COST TO YOU, TO THE PROVISION OF CERTAIN ASSISTANCE. WITHIN TWO (2) WORKING DAYS OF YOUR RECEIPT OF THIS NOTICE, PLEASE CONTACT THE OFFICE OF HUMAN RIGHTS, 400 SOUTH FORT HARRISON AVENUE, SUITE 500, CLEARWATER, FLORIDA 33756, (727) 464-4880 (VOICE), (727) 464-4062 (TDD).

> KEN BURKE, CLERK TO THE BOARD OF COUNTY COMMISSIONERS By Norman D. Loy, Deputy Clerk



From: Sent: To: Subject: Attachments: Deirdre Almeida <dalmeida@tampabay.com> Tuesday, April 04, 2017 10:43 AM Bachteler, James J Updated Legal Order 455408 - B Pinellas BOARDRECOR-45-455408-1.pdf

Jim,

I was not supposed to email you that PDF. I'm training on what to look for because of last week's error and I emailed you the wrong PDF confirmation. We are good to go with B Pinellas.

Thank you,

Deirdre Almeida

Legal Advertising Representative **Citrus, Hernando, Pasco, Pinellas & Hillsborough** 11321 U.S. Highway 19 Port Richey, FL 34668 Direct **727-869-6276**

Tampa Bay Times

Ad Proof

-Ad Proof-

This is the proof of your ad scheduled to run on the dates indicated below. Please proof read carefully if changes are needed, please contact us prior to deadline at

or email at dalmeida@tampabay.com.

107095 BOARD RECORDS 315 COURT ST 5TH CLEARWATER, FL	Zones or Sections: B Tampa
315 COURT ST 5TH CLEARWATER, FL	Sections:
CLEARWATER, FL	Sections:
CLEARWATER, FL	
CLEARWATER, FL	H
33756	Classification:
(727) 464-3464	0
455408	
04/14/17	
\$1,368.80	
12.0	
dalmeida@tampabay.com	
	(727) 464-3464 (727) 464-4716 ecords@co.pinellas.fl.us 455408 04/14/17 04/14/17 \$1,368.80 0.0 12.0 dalmeida@tampabay.com

From:	Deirdre Almeida <dalmeida@tampabay.com></dalmeida@tampabay.com>
Sent:	Tuesday, April 04, 2017 10:29 AM
To:	BoardRecords,
Subject:	RE: Notice of Public Hearing - BCC 04-25-17 - Proposed Amendments - PlanningZoning -
Attachments:	Tampa Bay Times - 04-14-17 order 455408 BOARDRECOR-42-455408-1.pdf

Thank you Jim. Proof to follow Monday. I am asking for early proof.

Deirdre Almeida

Legal Advertising Representative Citrus, Hernando, Pasco, Pinellas & Hillsborough 11321 U.S. Highway 19 Port Richey, FL 34668 Direct 727-869-6276

From: Bachteler, James J [mailto:jbachteler@co.pinellas.fl.us] On Behalf Of BoardRecords,

Sent: Tuesday, April 04, 2017 10:14 AM

To: Deirdre Almeida <dalmeida@tampabay.com>

Cc: Loy, Norman <nloy@co.pinellas.fl.us>; Bailey, Glenn <gbailey@co.pinellas.fl.us>; Vincent, Renea

<rvincent@co.pinellas.fl.us>; Swearengen, Scott M <sswearengen@co.pinellas.fl.us>; Swinton, Tammy M

<tswinton@co.pinellas.fl.us>; Baxter, Kevin <kbaxter@co.pinellas.fl.us>; Smitke, Arlene L <asmitke@co.pinellas.fl.us>; Young, Bernie C <bcyoung@co.pinellas.fl.us>

Subject: RE: Notice of Public Hearing - BCC 04-25-17 - Proposed Amendments - PlanningZoning - Tampa Bay Times - 04-14-17

REQUEST FOR ADVERTISING OF NOTICE OF PUBLIC HEARING – Planning and Zoning Amendments

TO: TAMPA BAY TIMES ATTENTION: DEIRDRE ALMEIDA

FROM: PINELLAS COUNTY BOARD RECORDS DEPARTMENT ACCOUNT: 107095

SUBMITTAL DATE: 4 APRIL 2017

PUBLICATION DATE: FRIDAY, 14 APRIL 2017 COUNTY EDITION: PINELLAS – Local/B Section

Good Morning:

Attached herewith is an *MS WORD* file for a NOTICE OF PUBLIC HEARING advertisement to be published in your Friday, 14 April 2017 issue.

Also attached is a **PDF** file for a **Map** to be incorporated into the advertisement.

This advertisement is to be published as a 2-column by 10 inch ad with an 18 point header.

Do not print in the Legal Notices / Classifieds Section.

Please provide a proof copy for review when available, but no later than MONDAY Afternoon, 10 APRIL 2017. Please send this Proof to the *BoardRecords@pinellascounty.org* address.

The proof should be representative of the layout of the ad copy provided, with the Map at the bottom right corner of the ad layout. The Map is to be as legible as possible within the space allotted and with a SINGLE border.

<u>Indentations</u> should appear on the proof layout exactly as shown on the original copy layout submitted. There should be no hyphenated wording.

Please <u>review</u> the proof <u>before</u> sending it to Pinellas County Board Records to ensure that it is correct for these requested parameters.

Please send the original **Affidavit of Publication** of the advertisement as it appears in the **final printed edition** of the paper and the advertisement **Invoice** to:

Norman D. Loy, Deputy Clerk Pinellas County Board Records Department 315 Court Street, Fifth Floor Clearwater, Florida 33756

Thank You for your assistance in the publication of this advertisement.

James Backteler

Deputy Clerk Pinellas County Board Records Department Office of Ken Burke, Clerk of the Circuit Court and Comptroller 315 Court Street, Fifth Floor, Clearwater, Florida 33756 (727) 464-4334 | Fax (727) 464-4716 www.mypinellasclerk.org

Tell us how we're doing by filling out a comment card!

From: Sent: To: Subject: Loy, Norman Tuesday, April 04, 2017 9:37 AM Bachteler, James J RE: RE: BCC 04-25-17 - Notice of Public Hearing Advertisement - Planning & Zoning - TBT -04-14-17

Looks good to go.

Norman D. Loy Manager, Board Records Department Office of Ken Burke, Clerk of the Circuit Court and Comptroller Pinellas County, Florida 315 Court St., 5th Floor, Clearwater, FL 33756 (727) 464-3463 | Fax (727) 464-4716 nloy@pinellascounty.org | www.mypinellasclerk.org

From: Bachteler, James J
Sent: Tuesday, April 04, 2017 8:29 AM
To: Loy, Norman <nloy@co.pinellas.fl.us>
Cc: Young, Bernie C <bcyoung@co.pinellas.fl.us>; Bailey, Glenn <gbailey@co.pinellas.fl.us>; Vincent, Renea <rvincent@co.pinellas.fl.us>; Swearengen, Scott M <sswearengen@co.pinellas.fl.us>
Subject: RE: BCC 04-25-17 - Notice of Public Hearing Advertisement - Planning & Zoning - TBT - 04-14-17

Good Morning, Norm.....

The attached *MS WORD* file is a review copy for a Notice of Public Hearing Advertisement for the BCC Meeting of 25 April 2017,

regarding **Proposed Ordinances and Resolutions** Amending the Pinellas County Land Development Code and the Comprehensive Plan.

There is also a **PDF** file attached for the accompanying **Map** that will be inserted into the main advertisement.

Please review the ad text and indicate any suggested corrections or changes. Once corrected as necessary following your review, this file will be sent to the **Tampa Bay Times** for preparation of the proof.

This advertisement will be published in the Tampa Bay Times on Friday, 14 April 2017. This Advertisement will be published as a display ad in the Local/B section of the newspaper. (Not in the Classifieds.)

Thank You for your review and input.

James Bachteler

Deputy Clerk Pinellas County Board Records Department Office of Ken Burke, Clerk of the Circuit Court and Comptroller 315 Court Street, Fifth Floor, Clearwater, Florida 33756

1

PROPOSED AMENDMENTS TO THE PINELLAS COUNTY FUTURE LAND USE MAP, ZONING ATLAS AND THE PINELLAS COUNTY LAND DEVELOPMENT CODE

The Pinellas County Board of County Commissioners proposes to adopt the following Ordinances and Resolutions amending the Pinellas County Future Land Use Map, Zoning Atlas, and the Land Development Code. A public hearing on the Ordinance will be held on Tuesday April 25, 2017 at 6:00 p.m. in the County Commission Assembly Room, Fifth Floor, Pinellas County Courthouse, 315 Court Street, Clearwater, Florida 33756.

Interested parties may appear at the hearing and be heard regarding the proposed Resolutions and Ordinance:

A. PROPOSED RESOLUTIONS AND ORDINANCE AMENDING THE ZONING ATLAS AND THE FUTURE LAND USE MAP

1. Q Z-4-3-17

Resolution changing the Zoning classification of approximately 0.5 acre located 185 feet east of the southeast corner of the Walsingham Road and 131st Street North intersection in the unincorporated area of Largo (a portion of parcel 17/30/15/70632/100/0802); Page 253 of the Zoning Atlas, as being in Section 17, Township 30, Range 15; from C-1, Neighborhood Commercial to C-2, General Retail Commercial & Limited Services; upon application of Country Day World School, LLC through V. Derek Oberschall, CSC Properties, LLC, Representative.

2. Q Z/LU-5-3-17

Resolution changing the Zoning classification of approximately 11.23 acres located at 500 Anclote Road in the unincorporated area of Tarpon Springs (a portion of parcel 02-27-15-90810-000-0010); Page 4 of the Zoning Atlas, as being in Section 02, Township 27, Range 15; from M-1, Light Manufacturing & Industry to R-5, Urban Residential and a Development Agreement limiting the use of the industrial portion (24.86 acres) of the subject property (parcel 02-27-15-90810-000-0010) (36.09 acres) to those uses permitted by the Employment Future Land Use Map category, requiring a minimum 20 foot separation between industrial and residential principal use structures, and limiting building intensities and height to those permitted by the property's zoning and land use designations; upon application of Anclote Road Industrial Park, Inc. through George P. Stamas or Paul J. Wikle, Representatives,

and

An Ordinance amending the Future Land Use Map of Pinellas County, Florida by changing the Land Use designation of approximately 11.23 acres located at 500 Anclote Road in the unincorporated area of Tarpon Springs (a portion of parcel 02-27-15-90810-000-0010) located in Section 02, Township 27, Range 15; from: Employment To: Residential Low; and providing an effective date.

B. PROPOSED ORDINANCE AMENDING THE LAND DEVELOPMENT CODE

LDR-6-3-17 (Final Hearing)

AN ORDINANCE OF THE COUNTY OF PINELLAS AMENDING THE PINELLAS COUNTY CODE SECTIONS 138-1, 833, 857, AND 972 AND ADDING SECTION 138-1378; PROVIDING



FOR LEGISLATIVE FINDINGS OF FACT; PROVIDING FOR INTENT AND PURPOSE; PROVIDING FOR AUTHORITY; PROVIDING FOR LOCATION, ZONING, OPERATING CONDITIONS, AND NUMBER OF MEDICAL MARIJUANA DISPENSING FACILITIES AND TREATMENT CENTERS; PROVIDING FOR THE REPEAL OF PINELLAS COUNTY ORDINANCE NO. 17-05; PROVIDING FOR AREA EMBRACED; PROVIDING FOR SEVERABILITY; PROVIDING FOR INCLUSION IN THE PINELLAS COUNTY CODE; AND PROVIDING FOR AN EFFECTIVE DATE.

Any written arguments, evidence, explanations, studies, reports, petitions or other documentation that an applicant, proponent or opponent wishes to be provided to the Board of County Commissioners for their consideration in support of, or in opposition to, any of the applications proposed above should be submitted to the attention of the Pinellas County Zoning Manager, 440 Court Street, Fourth Floor, Clearwater, Florida 33756. Materials must be submitted at least one week (7 days) in advance of the advertised hearing. Hard copy written comments must be submitted on $8\frac{1}{2} \times 11$ -inch paper.

The proposed Resolutions and Ordinance amending the Future Land Use Map and Zoning Atlas can be inspected by the public in the Pinellas County Planning Department, Land Use and Zoning Division, located at 440 Court Street, Fourth Floor, Clearwater, Florida 33756, or at the Pinellas County Board Records Department, located at 315 Court Street, Fifth Floor, Clearwater, Florida 33756. You can contact the Pinellas County Zoning Division at (727) 464-5047 or zoning@pinellascounty.org with any questions.

The proposed amendment to the Pinellas County Land Development Code can be inspected by the public at the Pinellas County Planning Department, located at 310 Court Street, First Floor, Clearwater, Florida 33756. Send comments to this address or call the Department at (727) 464-8200.

Persons are advised that, if they decide to appeal any decision made at this meeting/hearing, they will need a record of the proceedings, and, for such purpose, they may need to ensure that a verbatim record of the proceedings is made, which record includes the testimony and evidence upon which the appeal is to be based.

IF YOU ARE A PERSON WITH A DISABILITY WHO NEEDS ANY ACCOMMODATION IN ORDER TO PARTICIPATE IN THIS PROCEEDING, YOU ARE ENTITLED, AT NO COST TO YOU, TO THE PROVISION OF CERTAIN ASSISTANCE. WITHIN TWO (2) WORKING DAYS OF YOUR RECEIPT OF THIS NOTICE, PLEASE CONTACT THE OFFICE OF HUMAN RIGHTS, 400 SOUTH FORT HARRISON AVENUE, SUITE 500, CLEARWATER, FLORIDA 33756, (727) 464-4880 (VOICE), (727) 464-4062 (TDD).

> KEN BURKE, CLERK TO THE BOARD OF COUNTY COMMISSIONERS By Norman D. Loy, Deputy Clerk

REQUEST FOR ADVERTISING FORM Phone No. 464-8200 Fax No. 464-8201

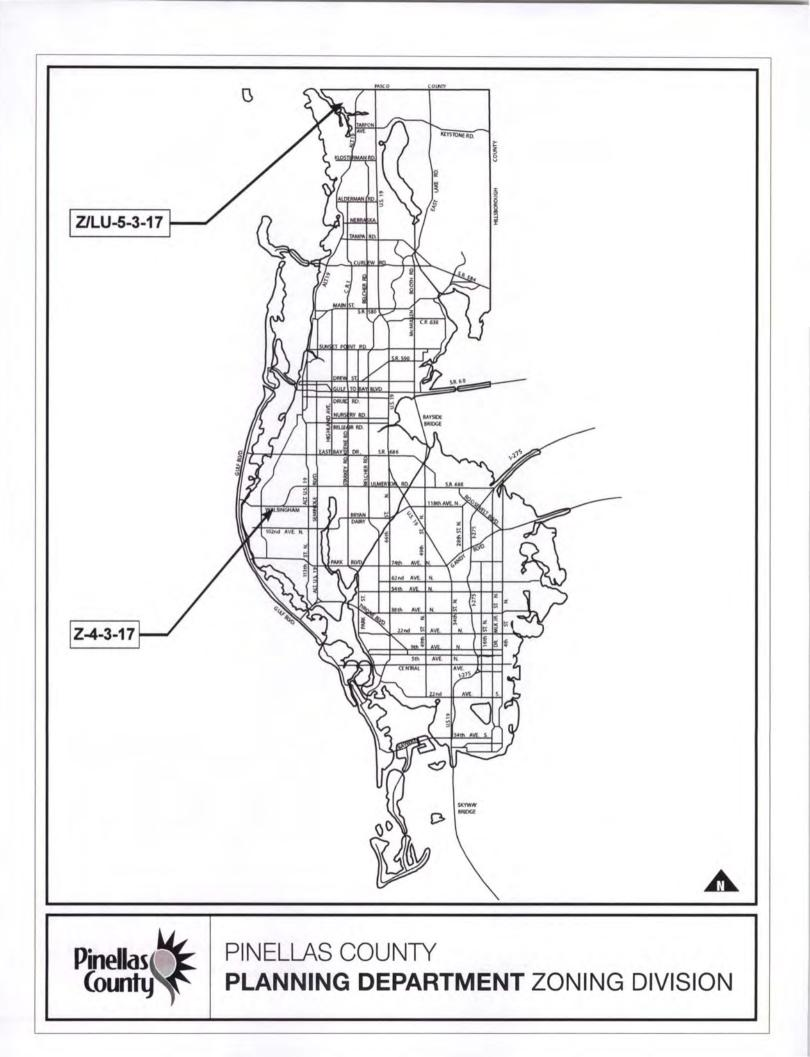
To: Board Records

FROM: Tammy Swinton, Planning Department (April 25, 2017 BCC Hearing)

DATE: April 3, 2017

AD COPY ATTACHED:	Yes No _X WITH MAP
REQUIRES SPECIAL HANDLING:	Yes NoX
NEWSPAPER:	St. Petersburg Times X
DATE(<u>S</u>) TO APPEAR:	<u>April 14, 2017</u>
SIZE OF AD:	<u>2 COLUMN BY 10 INCH AD (or quarter-page ad if</u> necessary for legibility)
SIZE OF HEADER:	18 Point Header
SIZE OF PRINT:	<u>N/A</u>
SPECIAL INSTRUCTIONS:	Do Not Print in Legal/Classified Section

cc: Renea Vincent, Planning Department Glenn Bailey, Planning Department Tammy Swinton, Planning Department



April 25, 2017

A. Proposed Amendments to the Pinellas County Future Land Use Map and Zoning Atlas:

1. Case No. Q Z-4-3-17 (Country Day World School, LLC)

A request for zoning change from C-1, Neighborhood Commercial to C-2, General Retail Commercial & Limited Services on approximately 0.5 acre located 185 feet east of the southeast corner of the Walsingham Road and 131st Street North intersection in the unincorporated area of Largo (a portion of parcel 17/30/15/70632/100/0802).

2. Case No. Q Z/LU-5-3-17 (Anclote Road Industrial Park, Inc.)

A request for a zoning change from M-1, Light Manufacturing & Industry to R-5, Urban Residential (11.23 acres) and a land use change from Employment to Residential Low (11.23 acres) and a development agreement limiting the use of the industrial portion (24.86 acres) of the subject property (parcel 02/27/15/90810/000/0010) (36.09 acres) to those uses permitted by the Employment Future Land Use Map category, requiring a minimum 20 foot separation between industrial and residential principal use structures, and limiting building intensities and height to those permitted by the property's zoning and land use designations on approximately 36.09 acres located at 500 Anclote Road in the unincorporated area of Tarpon Springs.

B. Proposed Ordinance Amending the Land Development Code

1. Ordinance amending County Code providing for locations, zoning, operating conditions, and number of medical marijuana dispensing facilities and treatment centers (final hearing).

BCC HEARING April 11, 2017

A. Proposed Ordinance Amending the Land Development Code

1. Ordinance amending County Code providing for locations, zoning, operating conditions, and number of medical marijuana dispensing facilities and treatment centers (first hearing).

From:	Swinton, Tammy M
Sent:	Monday, April 03, 2017 5:32 PM
To:	Bachteler, James J; Bailey, Glenn; Baxter, Kevin; Creech, Whitney; Greenleaf, Kim;
	Haumann, Cynthia N; Herring, Darlina; Klug, Della; Lowack, Brian; Loy, Norman; Lyon,
	Blake G; MacDaniel, Kathleen A; Mandilk, Jean M; Simmons, Cyndi M; Smitke, Arlene L;
	Stowers, Jake; Vandenberg, Courtney; Vincent, Renea; Walsh, J Doyle; Young, Bernie C;
	Swearengen, Scott M
Cc:	Andriese, Natasha L; Watkins, Cynthia D
Subject:	BCC AD/Map/Agenda for the April 25th Meeting
Attachments:	04-25-17 BCC Ad.docx; Ad_Map_March 2017.pdf; 04-25-17 BCC Agenda.pdf
	이 이 것 같아요. 그는 것 같은 것 같아요. 이 것 ? ? ? ? ? ? ? ? ? ? ? ? ? ? ? ? ? ?

Tammy Swinton Pinellas County Planning Dept Phone (727) 464-3583/464-5697 <u>tswinton@pinellascounty.org</u>

(Tell us how we are doing!) www.pinellascounty.org/surveys/plan

Follow Pinellas County:

www.pinellascounty.org Subscribe to county updates and news

All government correspondence is subject to the public records law.