

CITY OF CLEARWATER

Official Records & Legislative Services
City Hall, 112 South Osceola Avenue, Clearwater, Florida 33756
Telephone (727) 562-4090 Fax (727) 562-4086

February 23, 2017

Ms. Diane Nelson Pinellas County Tax Collector 315 Court Street Clearwater, FL 33756

Dear Ms. Nelson:

Pursuant to Florida Statutes, Section 171.091, we have enclosed for filing copies of Ordinance No.'s 8986-17, 8989-17, and 8992-17 passed and adopted by the City Council of the City of Clearwater on February 2, 2017, annexing certain properties into the municipal boundaries of the City of Clearwater.

When known, the property address is indicated in the title of the first page of each ordinance. If you have any questions, please call me at (727) 562-4099.

Very truly yours,

Susan Chase

Documents & Records Specialist

Enclosure(s)

Cc: Secretary of State Detzner - (Certified Copies)

State of FL, Exec Office of the Governor - Valerie Jugger

State of FL, FL Legislative Office of Economic & Demographic

Research -Pam Schenker

Supervisor of Elections Office - Nicole Foglio

Pinellas County Property Appraiser - Mapping Department

County Administrator - Mark S. Woodard

Pinellas County Planning Dept. - Renea Vincent

KEN BURKE, CLERK OF COURT AND COMPTROLLER PINELLAS COUNTY, FL INST# 2017041464 02/07/2017 at 02:28 PM OFF REC BK: 19512 PG: 389-392 DocType:GOV RECORDING: \$35.50

ORDINANCE NO. 8986-17

AN ORDINANCE OF THE CITY OF CLEARWATER, FLORIDA, VACATING A PORTION OF A 45 FOOT DRAINAGE AND UTILITY EASEMENT THAT LIES ON THE NORTH BOUNDARY OF LOT 148 OF COACHMAN RIDGE – TRACT A-1, ACCORDING TO THE MAP OR PLAT THEREOF RECORDED IN PLAT BOOK 83, PAGES 62, 63, AND 64, PUBLIC RECORDS OF PINELLAS COUNTY, FLORIDA; PROVIDING AN EFFECTIVE DATE.

WHEREAS, the owner in fee title of real property described herein and depicted in Exhibit "A" attached hereto, has requested that the City vacate said easement; and

WHEREAS, the City Council of the City of Clearwater, Florida finds that said easement is not necessary for municipal use and it is deemed to be in the best interest of the City and the general public that the same be vacated; now, therefore,

BE IT ORDAINED BY THE CITY COUNCIL OF THE CITY OF CLEARWATER, FLORIDA:

Section 1. The following:

A partial easement vacation described as follows:

LEGAL DESCRIPTION:

A PORTION OF A 45 FOOT WIDE DRAINAGE & UTILITY EASEMENT LYING IN LOT 148, COACHMAN RIDGE — "TRACT A—1", ACCORDING TO THE MAP OR PLAT THEREOF RECORDED IN PLAT BOOK 83, PAGES 62 THROUGH 64, PUBLIC RECORDS OF PINELLAS COUNTY, FLORIDA AND BEING MORE PARTICULARLY DESCRIBED AS FOLLOWS:

COMMENCE AT THE SOUTHEAST CORNER OF SAID LOT 148 AND THENCE RUN NORTH 01'16'47" EAST, ALONG THE EAST BOUNDARY OF SAID LOT 148, A DISTANCE OF 74.33 FEET; THENCE NORTH 78'51'47" WEST, ALONG THE SOUTH LINE OF SAID 45 FOOT WIDE EASEMENT, A DISTANCE OF 8.74 FEET TO THE POINT OF BEGINNING; THENCE CONTINUE NORTH 78'51'47" WEST, A DISTANCE OF 51.09 FEET; THENCE LEAVING SAID SOUTH LINE OF EASEMENT NORTH 03'24'52" WEST, A DISTANCE OF 7.30 FEET; THENCE NORTH 86'34'08" EAST, A DISTANCE OF 49.45 FEET; THENCE SOUTH 03'25'52" EAST, A DISTANCE OF 20.15 FEET TO THE POINT OF BEGINNING.

CONTAINING 678.84 SQUARE FEET OR 0.01588 ACRES MORE OR LESS.

is hereby vacated, closed and released, and the City of Clearwater releases all of its right, title and interest thereto.

<u>Section 2</u>. The City Clerk shall record this ordinance in the Public Records of Pinellas County, Florida, following adoption.

Section 3. This ordinance shall take effect immediately upon adoption.

PASSED ON FIRST READING

JAN 1 9 2017

PASSED ON SECOND AND FINAL READING AND ADOPTED

FEB 2 - 2017

- georgencretekos

George N. Cretekos Mayor

Approved as to form:

Laura Lipowski Mahony
Assistant City Attorney

Attest:

Rosemarie Call

City Clerk

SECTION 7, TOWNSHIP 29 SOUTH, RANGE 16 EAST, PINELLAS COUNTY, FLORIDA Sketch of Legal not a Survey

PROPOSED PARTIAL EASEMENT VACATION

EXHIBIT A

LEGAL DESCRIPTION:

A PORTION OF A 45 FOOT WIDE DRAINAGE & UTILITY EASEMENT LYING IN LOT 148, COACHMAN RIDGE — "TRACT A—1", ACCORDING TO THE MAP OR PLAT THEREOF RECORDED IN PLAT BOOK 83, PAGES 62 THROUGH 64, PUBLIC RECORDS OF PINELLAS COUNTY, FLORIDA AND BEING MORE PARTICULARLY DESCRIBED AS FOLLOWS:

COMMENCE AT THE SOUTHEAST CORNER OF SAID LOT 148 AND THENCE RUN NORTH 01'16'47" EAST, ALONG THE EAST BOUNDARY OF SAID LOT 148, A DISTANCE OF 74.33 FEET; THENCE NORTH 78'51'47" WEST, ALONG THE SOUTH LINE OF SAID 45 FOOT WIDE EASEMENT, A DISTANCE OF 8.74 FEET TO THE POINT OF BEGINNING; THENCE CONTINUE NORTH 78'51'47" WEST, A DISTANCE OF 51.09 FEET; THENCE LEAVING SAID SOUTH LINE OF EASEMENT NORTH 03'25'52" WEST, A DISTANCE OF 7.30 FEET; THENCE NORTH 86'34'08" EAST, A DISTANCE OF 49.45 FEET; THENCE SOUTH 03'25'52" EAST, A DISTANCE OF 20.15 FEET TO THE POINT OF BEGINNING.

CONTAINING 678.84 SQUARE FEET OR 0.01588 ACRES MORE OR LESS.

CERTIFICATION:

CERTIFIED AS A SKETCH OF LEGAL
UNLESS IT BEARS THE SIGNATURE AND THE
ORIGINAL RAISED SEAL OF A FLORIDA LICENSED
SURVEYOR & MAPPER, THIS DRAWING, SKETCH,
PLAT OR MAP IS FOR INFORMATIONAL PURPOSES
ONLY AND IS NOT VALID.

GUY D. HALE PLS

2016200-SKETCH

11/29/2016 REV DATE: 11/08/2016 GUY HALE LAND SURVEYING

PAGE 1 OF 2

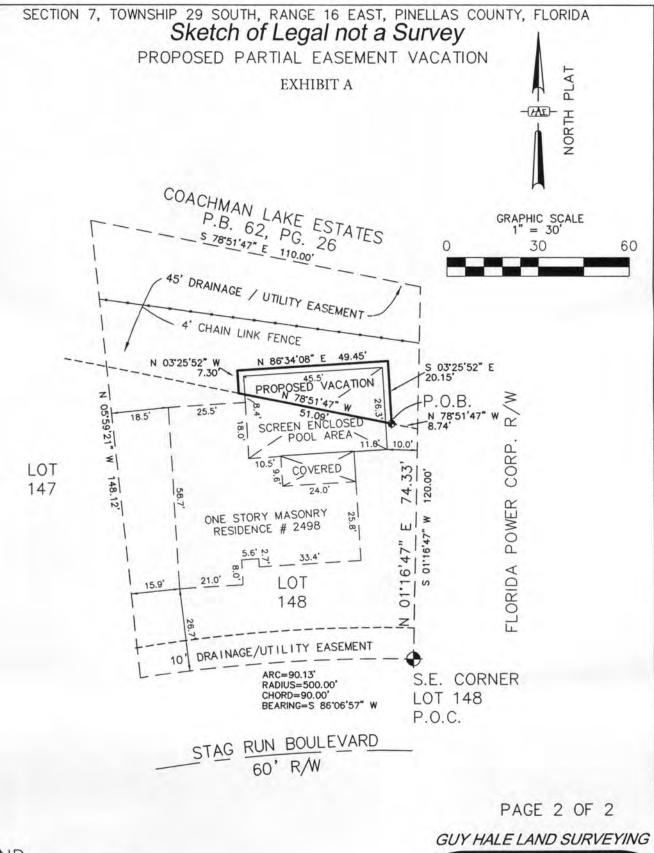
1166 KAPP DRIVE CLEARWATER, FL 33765 (727) 734-4266 Guy@HaleLandSurvey.us

LEGEND

P.O.C. = Point of Commencement
P.O.B. = Point of Beginning
(M) = Data Measured

(C) = Calculated Data
PG.(s) = Page (s)
O.R. = Official Record Book

P.B. = Plat Book R/W = Right-of-way



LEGEND

P.O.C. = Point of Commencement

P.O.B. = Point of Beginning

(M) = Data Measured(C) = Calculated Data

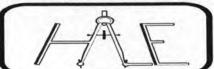
PG.(s) = Page (s) O.R. = Official Record Book

P.B. = Plat Book R/W = Right-of-way SURVEYOR NOTES:

BASIS OF BEARINGS ARE REFERENCED TO THE EAST BOUNDARY OF LOT 148, BEARING N 01"16'47" E.

Division Division

2016200-SKETCH DATE: 11/08/2016



1166 KAPP DRIVE CLEARWATER, FL 33765 (727) 734-4266 Guy@HaleLandSurvey.us

ORDINANCE NO. 8989-17

AN ORDINANCE OF THE CITY OF CLEARWATER, FLORIDA, ANNEXING CERTAIN REAL PROPERTY LOCATED ON THE SOUTH SIDE OF HOYT AVENUE APPROXIMATELY 118 FEET WEST OF MCMULLEN BOOTH ROAD, WHOSE POST OFFICE ADDRESS IS 3071 HOYT AVENUE, CLEARWATER, FLORIDA 33759 INTO THE CORPORATE LIMITS OF THE CITY, AND REDEFINING THE BOUNDARY LINES OF THE CITY TO INCLUDE SAID ADDITION; PROVIDING AN EFFECTIVE DATE.

WHEREAS, the owner of the real property described herein and depicted on the map attached hereto as Exhibit A has petitioned the City of Clearwater to annex the property into the City pursuant to Section 171.044, Florida Statutes, and the City has complied with all applicable requirements of Florida law in connection with this ordinance; now, therefore,

BE IT ORDAINED BY THE CITY COUNCIL OF THE CITY OF CLEARWATER, FLORIDA:

Section 1. The following-described property is hereby annexed into the City of Clearwater and the boundary lines of the City are redefined accordingly:

Lot 3, Block J, KAPOK TERRACE FIRST ADDITION, according to the plat thereof as recorded in Plat Book 49, page 48, Public Records of Pinellas County, Florida;

(ANX2016-11037)

The map attached as Exhibit A is hereby incorporated by reference.

Section 2. The provisions of this ordinance are found and determined to be consistent with the City of Clearwater Comprehensive Plan. The City Council hereby accepts the dedication of all easements, parks, rights-of-way and other dedications to the public, which have heretofore been made by plat, deed or user within the annexed property. The City Engineer, the City Clerk and the Planning and Development Director are directed to include and show the property described herein upon the official maps and records of the City.

Section 3. This ordinance shall take effect immediately upon adoption. The City Clerk shall file certified copies of this ordinance, including the map attached hereto, with the Clerk of the Circuit Court and with the County Administrator of Pinellas County, Florida, within 7 days after adoption, and shall file a certified copy with the Florida Department of State within 30 days after adoption.

PASSED ON FIRST READING

PASSED ON SECOND AND FINAL READING AND ADOPTED

JAN 1 9 2017

FEB 2 - 2017

- georgencretebos

George N. Cretekos Mayor

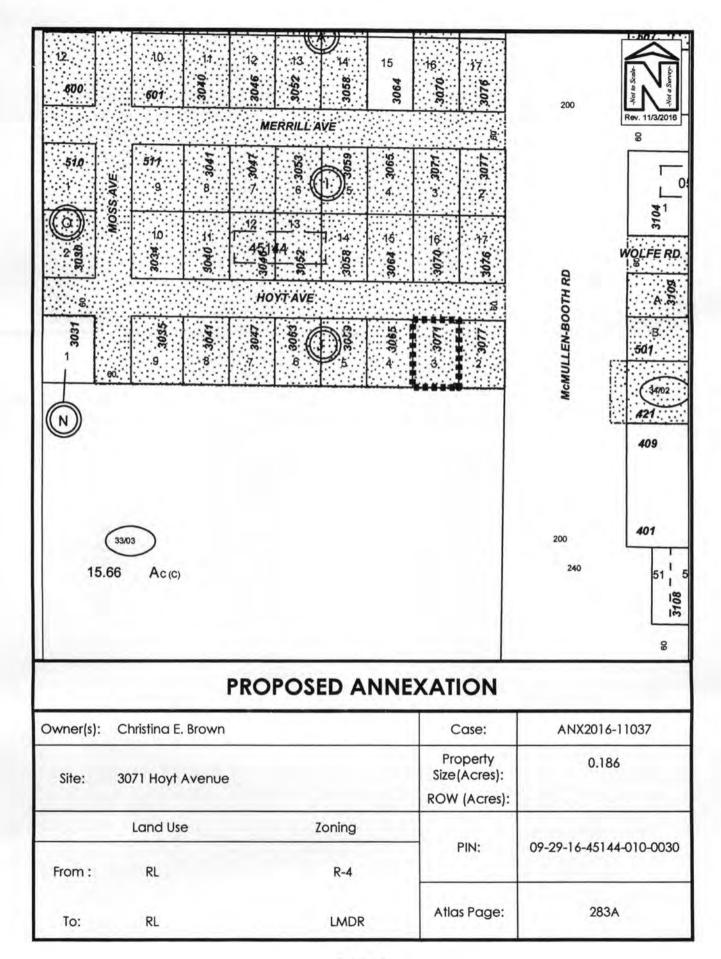
Approved as to form

Camilo A. Soto

Assistant City Attorney

Attest:

Rosemarie Call
City Clerk



ORDINANCE NO. 8992-17

AN ORDINANCE OF THE CITY OF CLEARWATER, FLORIDA, ANNEXING CERTAIN REAL PROPERTY LOCATED ON THE WEST SIDE OF THOMAS DRIVE APPROXIMATELY 405 FEET NORTH OF SR 590, WHOSE POST OFFICE ADDRESS IS 1720 THOMAS DRIVE, CLEARWATER, FLORIDA 33759 INTO THE CORPORATE LIMITS OF THE CITY, AND REDEFINING THE BOUNDARY LINES OF THE CITY TO INCLUDE SAID ADDITION; PROVIDING AN EFFECTIVE DATE.

WHEREAS, the owner of the real property described herein and depicted on the map attached hereto as Exhibit A has petitioned the City of Clearwater to annex the property into the City pursuant to Section 171.044, Florida Statutes, and the City has complied with all applicable requirements of Florida law in connection with this ordinance; now, therefore,

BE IT ORDAINED BY THE CITY COUNCIL OF THE CITY OF CLEARWATER, FLORIDA:

<u>Section 1</u>. The following-described property is hereby annexed into the City of Clearwater and the boundary lines of the City are redefined accordingly:

Lot 6, Block 5, VIRGINIA GROVE TERRACE SECOND ADDITION, a subdivision according to the plat thereof recorded at Plat Book 37, Page 73, in the Public Records of Pinellas County, Florida;

(ANX2016-11038)

The map attached as Exhibit A is hereby incorporated by reference.

Section 2. The provisions of this ordinance are found and determined to be consistent with the City of Clearwater Comprehensive Plan. The City Council hereby accepts the dedication of all easements, parks, rights-of-way and other dedications to the public, which have heretofore been made by plat, deed or user within the annexed property. The City Engineer, the City Clerk and the Planning and Development Director are directed to include and show the property described herein upon the official maps and records of the City.

Section 3. This ordinance shall take effect immediately upon adoption. The City Clerk shall file certified copies of this ordinance, including the map attached hereto, with the Clerk of the Circuit Court and with the County Administrator of Pinellas County, Florida, within 7 days after adoption, and shall file a certified copy with the Florida Department of State within 30 days after adoption.

PASSED ON FIRST READING

PASSED ON SECOND AND FINAL READING AND ADOPTED

JAN	1 9	2017	
FEB	2 -	2017	

- georencratekos

George N. Cretekos Mayor

Approved as to form

Camilo A. Soto Assistant City Attorney Attest:

Rosemarie Call City Clerk

