

Pinellas Planning Council Regular Countywide Plan Map Amendment

Case CW17-1

City of Largo

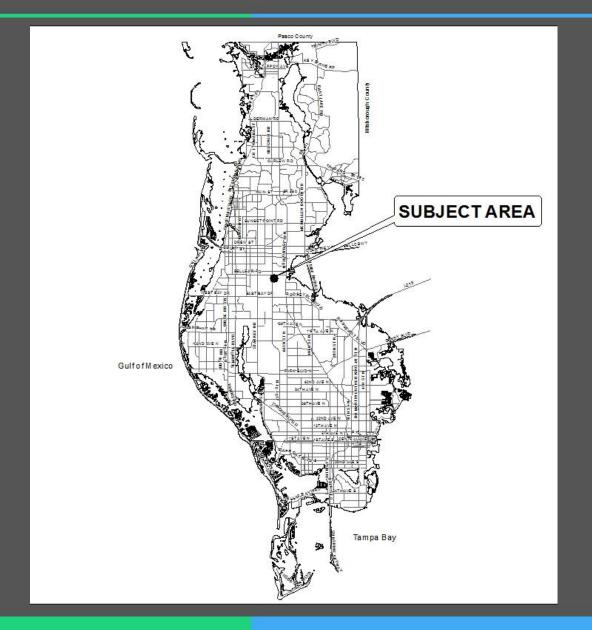
Countywide Planning Authority – March 7, 2017

General Location

• LOCATION: 1685
Belcher Road

• ACRES: 1.35 m.o.l.

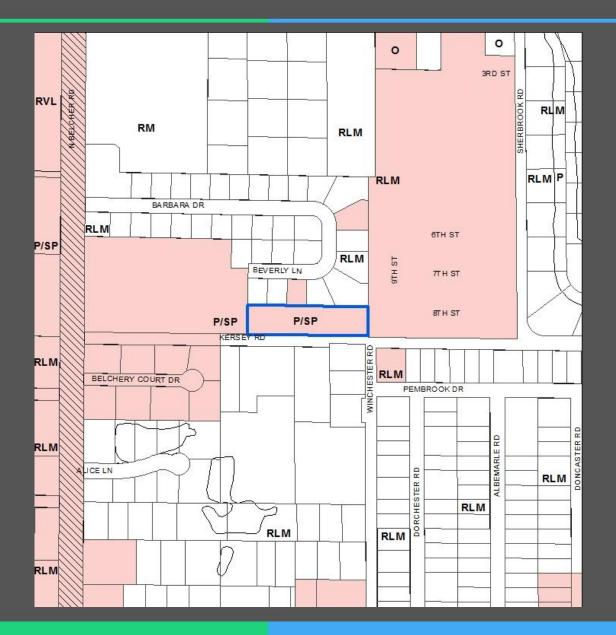
• EXISTING USES: vacant





Jurisdiction

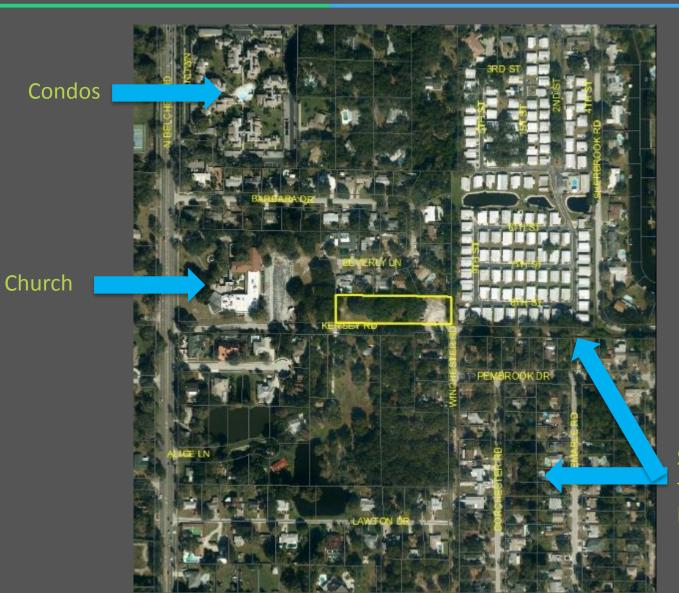
 Amendment area is located in the City of Largo, and is adjacent to unincorporated Pinellas County





Area Characteristics


- Surrounding uses are residential
- The amendment area is part of a larger 7.11 acre parcel that contains a church






Single family homes

Looking northwest






Looking northeast





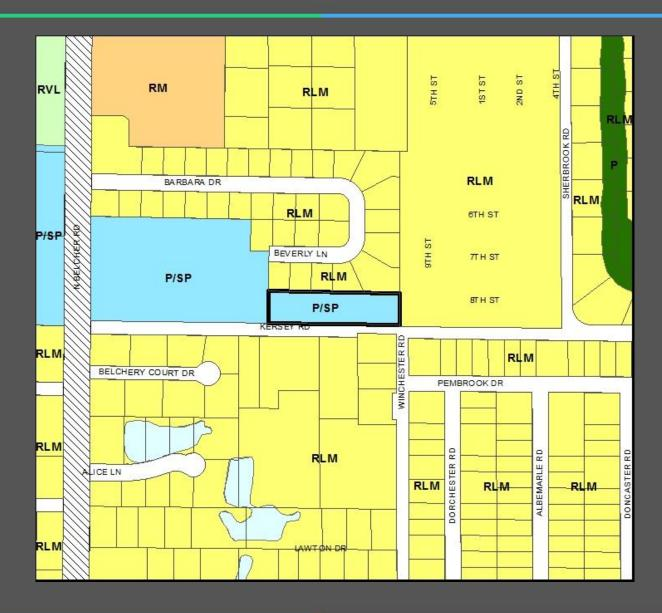
Existing church on larger parcel





Current Categories

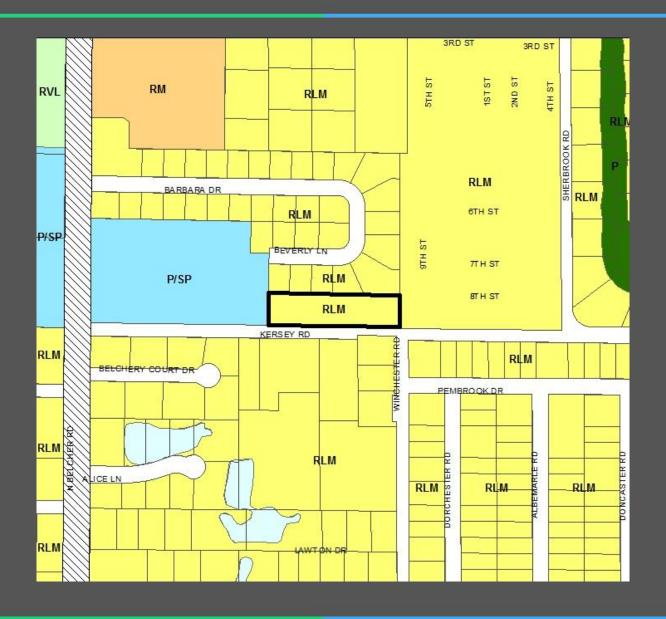
 Currently categorized as Public/Semi-Public (P/SP)





Proposed Categories

- This amendment seeks to change the category from Public/Semi-Public (P/SP) to Residential Low Medium (RLM)
- Seven single family detached homes are proposed for the site





Findings and Recommendation

- Consistent with the Countywide Rules, and reviewed against the Countywide Considerations:
 - Consistent with the utilization of this category; and
 - Will not significantly impact other Countywide Considerations.

Staff recommends approval

