

Planning February 14, 2017



Who We Are

- 37 FTE, < 2% of County Administrator workforce
- Long Range Planning
- Community Development
- Redevelopment
- Land Use and Zoning



What We Do

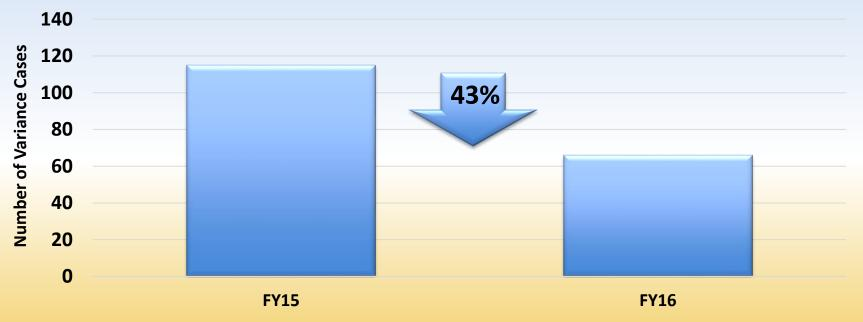
- Comprehensive planning and code development
- Land use and zoning administration
- Affordable housing programs
- Community development projects
- Redevelopment (CRA's and target areas)





Land Development Code "QUICK FIX" results

Reduction in Variance Cases







- Land Development Code update (99%)
- Land Development Code adoption (2017)
 - Redevelopment standards and regulations
 - Improved, clearer processes
 - Housing incentives
 - Higher density, mixed-use centers







- RESTORE Act Grant (\$300,000 Award)
 - Countywide sea level rise and storm surge vulnerability assessment









- Lealman CRA
 - CRA Plan and TIF adoption
 - Lealman CRA logo



- Lealman Heights building and site improvements
- Countywide CRA Policy Guidelines

SCORING RANGE	LOCAL DESIGNATION	TIF LENGTH	INTERIM REVIEW	COUNTY TIF PARTICIPATION
<u>></u> 85	Urban Revitalization	30 years	15 years	Up to 95%
50-84	Community Renewal	20 years	10 years	Up to 75%
<u><</u> 49	Economic Development	10 years	5 years	Up to 50%



BOARD OF





- Affordable housing programs
 - Homebuyer assistance
 - Rental communities
 - Land Assembly Fund









- Lealman Heights
- Affordable Housing Land Assembly Fund
 - Fully leased
 - 33 of 46 units renovated and upgraded
 - 13 original tenants







- Dansville Community
- Partnering with Habitat for Humanity
 - 6 new single family homes completed
 - 3 under construction







- Community development
 - Public facilities, services and infrastructure
 - City and agency Partners













 CDBG funded City and CRA safety and connectivity infrastructure improvements









- Comprehensive Plan
 - Vision element
 - Policy consolidation
 - Strategic/Surgical Amendments
 - MHP redevelopment
 - Economic development and employment centers



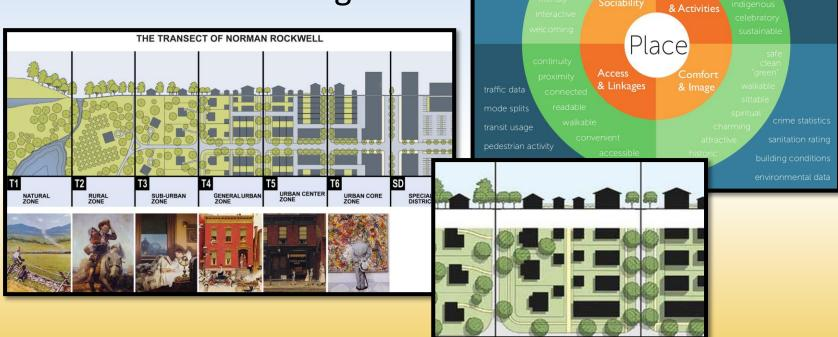


property values

Doing Things



Neighborhood and **Place-Based Planning**








- Lealman Heights
 - Focus on improving neighborhood scale, pedestrian access and safety









- Community Wellness and Active Recreation
 - Joe's Creek Greenway Park recreation amenities
 - Lealman Area Joe's Creek East-West Trail Alignment Study
 - Expansion of community services and programs







- Community redevelopment
- Lealman CRA reinvestment
 - Adoption of SAP and Year 1 programs
 - Property acquisition and disposition
 - Supermarket industry recruitment
 - 54th Ave Business District Association
 - Haines Road improvements and redevelopment opportunities







- New housing and mixed-use development projects
- Incentivize and assist redevelopment





Thank you!