

# CITY OF CLEARWATER

Official Records & Legislative Services City Hall, 112 South Osceola Avenue, Clearwater, Florida 33756 Telephone (727) 562-4090 — Fax (727) 562-4086

September 13, 2016

2016 SEP

 $\sim$ 

PR

ڢ

0

Ms. Diane Nelson Pinellas County Tax Collector 315 Court Street Clearwater, FL 33756

Dear Ms. Nelson:

Pursuant to Florida Statutes, Section 171.091, we have enclosed for filing copies of Ordinance No.'s 8914-16, 8917-16, 8920-16 and 8926-16 passed and adopted by the City Council of the City of Clearwater on September 1, 2016, annexing certain properties into the municipal boundaries of the City of Clearwater.

When known, the property address is indicated in the title of the first page of each ordinance. If you have any questions, please call me at (727) 562-4099.

Very truly yours,

useen Chase

Susan Chase Documents & Records Specialist

Enclosure(s)

Cc: Secretary of State Detzner - (Certified Copies)
State of FL, Exec Office of the Governor - Valerie Jugger
State of FL, FL Legislative Office of Economic & Demographic
Research -Pam Schenker
Supervisor of Elections Office - Nicole Foglio
Pinellas County Property Appraiser - Mapping Department
Pinellas Planning Council - Michael Schoderbock
County Administrator - Mark S. Woodard
Pinellas County Planning Dept. - Gordon Beardslee

#### ORDINANCE NO. 8914-16

AN ORDINANCE OF THE CITY OF CLEARWATER, FLORIDA, ANNEXING CERTAIN REAL PROPERTY LOCATED ON THE NORTH SIDE OF BELL CHEER DRIVE, APPROXIMATELY 470 FEET WEST OF SOUTH BELCHER ROAD, WHOSE POST OFFICE ADDRESS IS 2160 BELL CHEER DRIVE, CLEARWATER, FLORIDA 33764, INTO THE CORPORATE LIMITS OF THE CITY, AND REDEFINING THE BOUNDARY LINES OF THE CITY TO INCLUDE SAID ADDITION; PROVIDING AN EFFECTIVE DATE.

WHEREAS, the owner of the real property described herein and depicted on the map attached hereto as Exhibit A has petitioned the City of Clearwater to annex the property into the City pursuant to Section 171.044, Florida Statutes, and the City has complied with all applicable requirements of Florida law in connection with this ordinance; now, therefore,

BE IT ORDAINED BY THE CITY COUNCIL OF THE CITY OF CLEARWATER, FLORIDA:

<u>Section 1</u>. The following-described property is hereby annexed into the City of Clearwater and the boundary lines of the City are redefined accordingly:

Lot 5, Bell-Cheer subdivision, according to the map or plat thereof, as recorded in the Plat Book 30, Page 60, Public Records of Pinellas County, Florida.

(ATA2016-05007)

The map attached as Exhibit A is hereby incorporated by reference.

Section 2. The provisions of this ordinance are found and determined to be consistent with the City of Clearwater Comprehensive Plan. The City Council hereby accepts the dedication of all easements, parks, rights-of-way and other dedications to the public, which have heretofore been made by plat, deed or user within the annexed property. The City Engineer, the City Clerk and the Planning and Development Director are directed to include and show the property described herein upon the official maps and records of the City.

Section 3. This ordinance shall take effect immediately upon adoption. The City Clerk shall file certified copies of this ordinance, including the map attached hereto, with the Clerk of the Circuit Court and with the County Administrator of Pinellas County, Florida, within 7 days after adoption, and shall file a certified copy with the Florida Department of State within 30 days after adoption.

KEN BURKE, CLERK OF COURT AND COMPTROLLER PINELLAS COUNTY, FL INST# 2016274681 09/08/2016 at 08:25 AM OFF REC BK: 19332 PG: 1486-1488 DocType:GOV RECORDING: \$27.00

ł

AUG 1 7 2016

PASSED ON SECOND AND FINAL **READING AND ADOPTED** 

SEP 0 1 2016

-georiencretetos

George N. Cretekos Mayor

Attest:

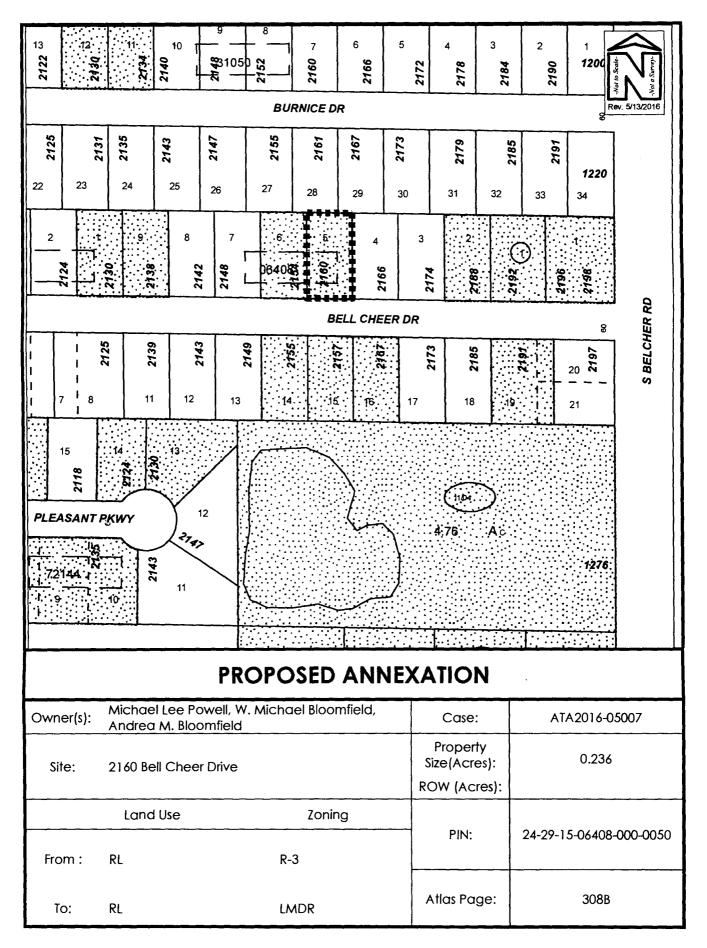
Approved as to form

Camilo A. Soto Assistant City Attomey

Jall XI

**Rosemarie Call** City Clerk





#### ORDINANCE NO. 8917-16

AN ORDINANCE OF THE CITY OF CLEARWATER. FLORIDA. ANNEXING CERTAIN REAL PROPERTY LOCATED ON THE NORTH SIDE OF LEVERN STREET APPROXIMATELY 95 FEET WEST OF RIDGE AVENUE. WHOSE POST OFFICE ADDRESS IS 1608 LEVERN STREET, CLEARWATER, FLORIDA 33755, TOGETHER WITH ALL ABUTTING RIGHT-OF-WAY OF LEVERN STREET, INTO THE CORPORATE LIMITS OF THE CITY, AND REDEFINING THE BOUNDARY LINES OF THE CITY INCLUDE SAID ADDITIONS; PROVIDING TO AN EFFECTIVE DATE.

WHEREAS, the owner of the real property described herein and depicted on the map attached hereto as Exhibit A has petitioned the City of Clearwater to annex the property into the City pursuant to the Interlocal Service Boundary Agreement authorized by Section 171.204, Florida Statutes, and the City has complied with all applicable requirements of Florida law in connection with this ordinance; now, therefore,

## BE IT ORDAINED BY THE CITY COUNCIL OF THE CITY OF CLEARWATER, FLORIDA:

<u>Section 1</u>. The following-described property is hereby annexed into the City of Clearwater and the boundary lines of the City are redefined accordingly:

The West 50 feet of Lot 7 and the East 40 feet of Lot 8, Block 3, Highland Pines Subdivision, according to the map or plat thereof as recorded in Plat Book 30, page 41 of the Public Records of Pinellas County, Florida; Together with all Right-of-Way of Levern Street abutting Lot 7 and Lot 8;

(ANX2016-05017)

The map attached as Exhibit A is hereby incorporated by reference.

Section 2. The provisions of this ordinance are found and determined to be consistent with the City of Clearwater Comprehensive Plan. The City Council hereby accepts the dedication of all easements, parks, rights-of-way and other dedications to the public, which have heretofore been made by plat, deed or user within the annexed property. The City Engineer, the City Clerk and the Planning and Development Director are directed to include and show the property described herein upon the official maps and records of the City.

Section 3. This ordinance shall take effect immediately upon adoption. The City Clerk shall file certified copies of this ordinance, including the map attached hereto, with the Clerk of the Circuit Court and with the County Administrator of Pinellas County, Florida, within 7 days after adoption, and shall file a certified copy with the Florida Department of State within 30 days after adoption.

KEN BURKE, CLERK OF COURT AND COMPTROLLER PINELLAS COUNTY, FL INST# 2016274682 09/08/2016 at 08:25 AM OFF REC BK: 19332 PG: 1489-1491 DocType:GOV RECORDING: \$27.00 .

PASSED ON SECOND AND FINAL READING AND ADOPTED

AUG 1 7 2016

SEP 0 1 2016

-georgeneretekos

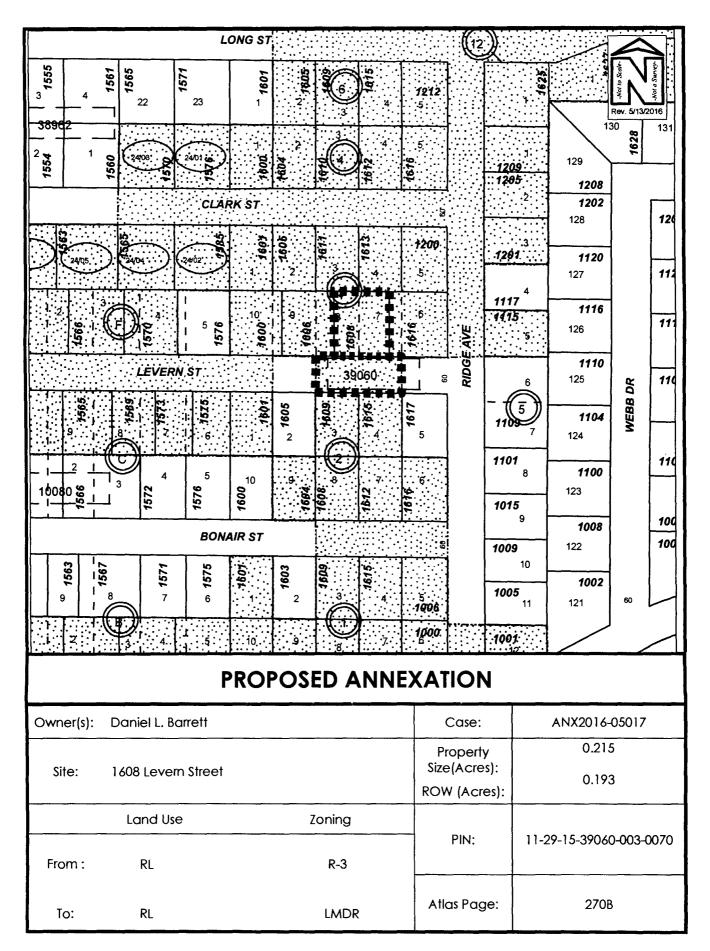
George N. Cretekos Mayor

Approved as to form

Attest:

Jall 21 asu **Rosemarie Call City Clerk** 

Camilo A. Soto Assistant City Attomey



#### **ORDINANCE NO. 8920-16**

AN ORDINANCE OF THE CITY OF CLEARWATER. FLORIDA, ANNEXING CERTAIN REAL PROPERTIES LOCATED GENERALLY SOUTH OF DRUID ROAD, EAST OF SOUTH HERCULES AVENUE. NORTH OF LAKEVIEW ROAD, AND WEST OF SOUTH BELCHER ROAD, WHOSE POST OFFICE ADDRESSES ARE 2112, 2138, AND BELL 2196/2198 CHEER DRIVE. ALL WITHIN CLEARWATER, FLORIDA 33764, INTO THE CORPORATE LIMITS OF THE CITY, AND REDEFINING THE BOUNDARY LINES OF THE CITY TO INCLUDE SAID ADDITIONS; PROVIDING AN EFFECTIVE DATE.

WHEREAS, the owners of the real properties described herein and depicted on the map attached hereto as Exhibit B have petitioned the City of Clearwater to annex the property into the City pursuant to Section 171.044, Florida Statutes, and the City has complied with all applicable requirements of Florida law in connection with this ordinance; now, therefore,

BE IT ORDAINED BY THE CITY COUNCIL OF THE CITY OF CLEARWATER, FLORIDA:

<u>Section 1</u>. The following-described properties are hereby annexed into the City of Clearwater and the boundary lines of the City are redefined accordingly:

See attached Exhibit A for legal descriptions

(ANX2016-05018)

The map attached as Exhibit B is hereby incorporated by reference.

Section 2. The provisions of this ordinance are found and determined to be consistent with the City of Clearwater Comprehensive Plan. The City Council hereby accepts the dedication of all easements, parks, rights-of-way and other dedications to the public, which have heretofore been made by plat, deed or user within the annexed property. The City Engineer, the City Clerk and the Planning and Development Director are directed to include and show the property described herein upon the official maps and records of the City.

Section 3. This ordinance shall take effect immediately upon adoption. The City Clerk shall file certified copies of this ordinance, including the map attached hereto, with the Clerk of the Circuit Court and with the County Administrator of Pinellas County, Florida, within 7 days after adoption, and shall file a certified copy with the Florida Department of State within 30 days after adoption.

KEN BURKE, CLERK OF COURT AND COMPTROLLER PINELLAS COUNTY, FL INST# 2016274683 09/08/2016 at 08:26 AM OFF REC BK: 19332 PG: 1492-1495 DocType:GOV RECORDING: \$35.50

PASSED ON SECOND AND FINAL READING AND ADOPTED

AUG 1 7 2016

SEP 0 1 2016

-georiencretetos


George N. Cretekos Mayor

Attest:

Approved as to form:

Camilo A. Soto Assistant City Attorney Eisemasa Call

Rosemarie Call City Clerk



Ordinance No. 8920-16

### LEGAL DESCRIPTIONS ANX2016-05018

,

÷

No. Parcel ID	Legal Description	Address	
1. 24-29-15-06444-000-0030	Lot 3	2112 Bell Cheer Drive	
ie above in SECOND ADDITION T	O BELL CHEER subdivision, as recorded in 1	PLAT BOOK 33. PAGE 70. of the	
blic Records of Pinellas County, Flor	,		
	,	2196/2198 Bell Cheer Drive	

The above in **BELL-CHEER** subdivision, as recorded in **PLAT BOOK 30, PAGE 60**, of the Public Records of Pinellas County, Florida;

	-т		·	Ş		8		
Го:	From :		Site:	Owner(s):			125	128
R	ᆋ	Land Use	2112 Bel 2138 Bel 2196/219	Multiple Owners			124 2109	80
		Use	I Cheer [ I Cheer [ 98 Bell Ch	Owners			123 2117 123	
			2112 Bell Cheer Drive 2138 Bell Cheer Drive 2196/2198 Bell Cheer Drive		PROPOSE	2125 2118 2125 2124 2124 2125 2122 2124 2124 2125 2124 2123 2131 2130	2125 <sup>12</sup> 2133	
			Ū		POS	2124 2139 2135 2134 2134	<sup>120</sup> 2141	2
LMDR	R-3	Zoning			D		ਛੋ 2149	Ű (
ž					ANNEXATION			S UNIV
					NE)	2155 2154	∃ 2165	UNIVERSITY DR
Atto			Pr Size	0	(AT	2197 F 2197	ਰ 2173	Y DR 2 2
Atlas Page:	PIN:		Property Size(Acres): ROW (Acres):	Case:	Ō	2167 H 2166 2166 2166	15 2181	
ge:			ŀy ∍s): res):		Z	2173 × 2174 <sup>w</sup> 2172 2172	7	2'
	24-2	24-:				₫ (‡) <sup>±</sup> 2185 2188 <sup>±</sup> 2179 2178 <sup>±</sup>	<u>2187</u> ਜ਼	
	29-15- 29-15-	29-15-		ANX		2 2185 2184 <sup>66</sup> -	2191 ੜ	21
308B	06408	06444	0.824	ANX2016-05018		2190 <sup>°°</sup>	2195	21 21
	24-29-15-06408-000-0090 24-29-15-06408-000-0010	H000-1	-	25018		2198 2198 2198 2198 2198 2198 2198 2198	-Not to Scale-	N
	0090	0030				S BELCHER RD	-Not a Survey-	V

Exhibit B

#### **ORDINANCE NO. 8926-16**

AN ORDINANCE OF THE CITY OF CLEARWATER, FLORIDA, ANNEXING CERTAIN REAL PROPERTIES LOCATED GENERALLY SOUTH OF DRUID ROAD, EAST OF SOUTH HERCULES AVENUE, NORTH OF LAKEVIEW ROAD, AND WEST OF SOUTH BELCHER ROAD, WHOSE POST OFFICE ADDRESS IS 2155 BELL CHEER DRIVE, ALONG WITH AN UNADDRESSED PARCEL LOCATED ON BELL CHEER DRIVE APPROXIMATELY 425 FEET WEST OF SOUTH BELCHER ROAD, ALL IN CLEARWATER, FLORIDA 33764, INTO THE CORPORATE LIMITS OF THE CITY, AND REDEFINING THE BOUNDARY LINES OF THE CITY TO INCLUDE SAID ADDITIONS; PROVIDING AN EFFECTIVE DATE.

WHEREAS, the owners of the real properties described herein and depicted on the map attached hereto as Exhibit A has petitioned the City of Clearwater to annex the property into the City pursuant to Section 171.044, Florida Statutes, and to the Interlocal Service Boundary Agreement authorized by Section 171.204, Florida Statutes, and the City has complied with all applicable requirements of Florida law in connection with this ordinance; now, therefore,

BE IT ORDAINED BY THE CITY COUNCIL OF THE CITY OF CLEARWATER, FLORIDA:

<u>Section 1</u>. The following-described properties are hereby annexed into the City of Clearwater and the boundary lines of the City are redefined accordingly:

Lots 14 and 15, BELL-CHEER SUBDIVISION, according to the map or plat thereof as recorded in Plat Book 30, Page 60, Public Records of Pinellas County, Florida;

#### (ANX2016-06019)

The map attached as Exhibit A is hereby incorporated by reference.

Section 2. The provisions of this ordinance are found and determined to be consistent with the City of Clearwater Comprehensive Plan. The City Council hereby accepts the dedication of all easements, parks, rights-of-way and other dedications to the public, which have heretofore been made by plat, deed or user within the annexed property. The City Engineer, the City Clerk and the Planning and Development Director are directed to include and show the property described herein upon the official maps and records of the City.

Section 3. This ordinance shall take effect immediately upon adoption. The City Clerk shall file certified copies of this ordinance, including the map attached hereto, with the Clerk of the Circuit Court and with the County Administrator of Pinellas County, Florida, within 7 days after adoption, and shall file a certified copy with the Florida Department of State within 30 days after adoption.

KEN BURKE, CLERK OF COURT AND COMPTROLLER PINELLAS COUNTY, FL INST# 2016274684 09/08/2016 at 08:26 AM OFF REC BK: 19332 PG: 1496-1498 DocType:GOV RECORDING: \$27.00

AUG 1 7 2016

PASSED ON SECOND AND FINAL **READING AND ADOPTED** 

SEP 0 1 2016

- Georie Acretetos

George N. Cretekos Mayor

Approved as to form

Attest:

all

**Rosemarie Call** City Clerk



Camilo A. Soto Assistant City Attorney

