

CITY OF CLEARWATER

Post Office Box 4748, Clearwater, Florida 33758-4748 City Hall, 112 South Oscfola Avenue, Clearwater, Florida 33756 Telephone (727) 562-4090 Fax (727) 562-4086

Official Records And Legislative Services

August 19, 2016

Ms. Diane Nelson
Pinellas County Tax Collector
315 Court Street
Clearwater, FL 33756

Dear Ms. Nelson:

Pursuant to Florida Statutes, Section 171.091, we have enclosed for filing copies of Ordinance No.'s 8901-16, 8904-16, 8907-16 and 8910-16 passed and adopted by the City Council of the City of Clearwater on August 4, 2016, annexing certain properties into the municipal boundaries of the City of Clearwater.

When known, the property address is indicated in the title of the first page of each ordinance. If you have any questions, please call me at (727) 562-4099.

Very truly yours,

Susan Chase

Documents & Records Specialist

Deisan (Maso

Enclosure(s)

Cc: Secretary of State Detzner - (Certified Copies)

State of FL, Exec Office of the Governor - Valerie Jugger

State of FL, FL Legislative Office of Economic & Demographic

Research -Pam Schenker

Supervisor of Elections Office - Nicole Foglio

Pinellas County Property Appraiser - Mapping Department

Pinellas Planning Council - Michael Schoderbock

County Administrator - Mark S. Woodard

Pinellas County Planning Dept. - Gordon Beardslee



ORDINANCE NO. 8901-16

AN ORDINANCE OF THE CITY OF CLEARWATER, FLORIDA, ANNEXING CERTAIN REAL PROPERTIES LOCATED GENERALLY SOUTH OF DRUID ROAD, EAST OF SOUTH HERCULES AVENUE, NORTH OF LAKEVIEW ROAD, AND WEST OF SOUTH BELCHER ROAD, WHOSE POST OFFICE ADDRESSES ARE 2191 BELL CHEER DRIVE AND 2130 PLEASANT PARKWAY, BOTH WITHIN CLEARWATER, FLORIDA 33764, INTO THE CORPORATE LIMITS OF THE CITY, AND REDEFINING THE BOUNDARY LINES OF THE CITY TO INCLUDE SAID ADDITIONS; PROVIDING AN EFFECTIVE DATE.

KEN BURKE, CLERK OF COURT AND COMPTROLLER PINELLAS COUNTY, FL INST# 2016244297 08/10/2016 at 02:52 PM OFF REC BK: 19298 PG: 1203-1206 DocType:GOV RECORDING: \$35.50

WHEREAS, the owners of the real properties described herein and depicted on the map attached hereto as Exhibit B have petitioned the City of Clearwater to annex the property into the City pursuant to Section 171.044, Florida Statutes, and the City has complied with all applicable requirements of Florida law in connection with this ordinance; now, therefore,

BE IT ORDAINED BY THE CITY COUNCIL OF THE CITY OF CLEARWATER, FLORIDA:

<u>Section 1</u>. The following-described properties are hereby annexed into the City of Clearwater and the boundary lines of the City are redefined accordingly:

See attached Exhibit A for legal descriptions

(ANX2016-04013)

The map attached as Exhibit B is hereby incorporated by reference.

Section 2. The provisions of this ordinance are found and determined to be consistent with the City of Clearwater Comprehensive Plan. The City Council hereby accepts the dedication of all easements, parks, rights-of-way and other dedications to the public, which have heretofore been made by plat, deed or user within the annexed property. The City Engineer, the City Clerk and the Planning and Development Director are directed to include and show the property described herein upon the official maps and records of the City.

<u>Section 3</u>. This ordinance shall take effect immediately upon adoption. The City Clerk shall file certified copies of this ordinance, including the map attached hereto, with the Clerk of the Circuit Court and with the County Administrator of Pinellas County, Florida, within 7 days after adoption, and shall file a certified copy with the Florida Department of State within 30 days after adoption.

JUN 1 6 2016 PASSED ON FIRST READING AUG 4 - 2016 PASSED ON SECOND AND FINAL **READING AND ADOPTED**

-geonencretekos

George N. Cretekos

Mayor

Approved as to form?

Camilo A. Soto

Assistant City Attorney

Attest:

Rosemarie Call City Clerk

arii Call

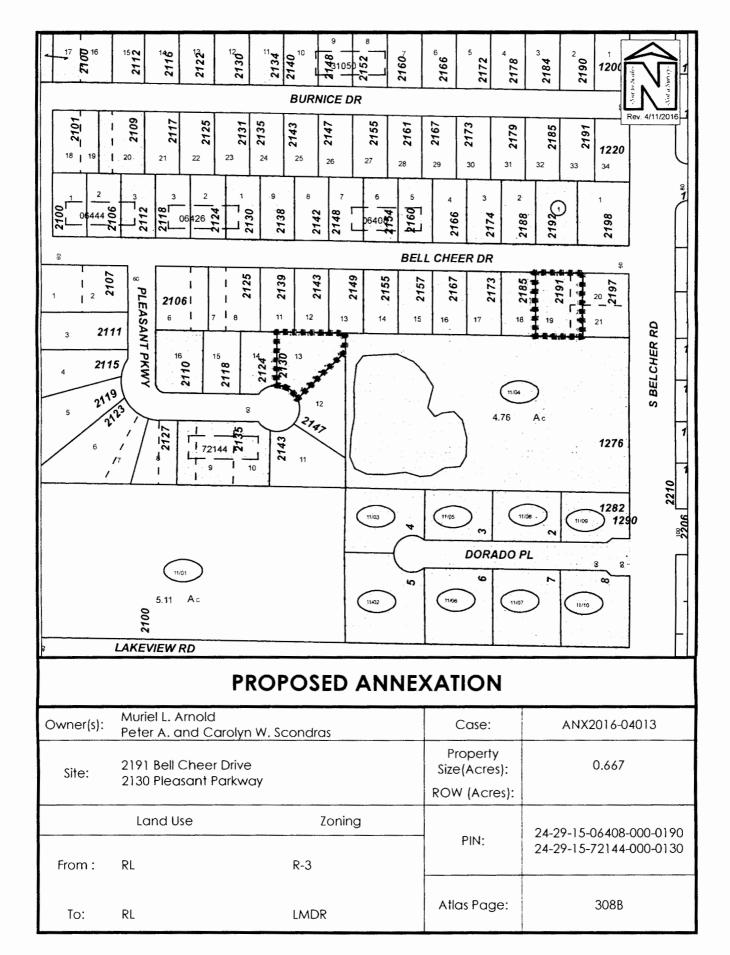
LEGAL DESCRIPTIONS ANX2016-04013

No. Parcel ID	Legal Description	Address
1. 24-29-15-72144-000-0130	Lot 13	2130 Pleasant Parkway

The above in PLEASANT RIDGE ESTATES subdivision, as recorded in PLAT BOOK 53, PAGE 71, of the Public Records of Pinellas County, Florida.

No. Parcel ID	Legal Description	Address	
2. 24-29-15-06408-000-0190	Lot 19 & West 27 ft of Lots 20 and 21	2191 Bell Cheer Drive	

The above in BELL-CHEER subdivision, as recorded in PLAT BOOK 30, PAGE 60, of the Public Records of Pinellas County, Florida.



ORDINANCE NO. 8904-16

AN ORDINANCE OF THE CITY OF CLEARWATER, FLORIDA, ANNEXING CERTAIN REAL PROPERTY LOCATED ON THE EAST SIDE OF EL TRINIDAD DRIVE EAST APPROXIMATELY 570 FEET NORTH OF SR 590, WHOSE POST OFFICE ADDRESS IS 1739 EL TRINIDAD DRIVE EAST, CLEARWATER, FLORIDA 33759, INTO THE CORPORATE LIMITS OF THE CITY, AND REDEFINING THE BOUNDARY LINES OF THE CITY TO INCLUDE SAID ADDITION; PROVIDING AN EFFECTIVE DATE.

WHEREAS, the owners of the real property described herein and depicted on the map attached hereto as Exhibit A have petitioned the City of Clearwater to annex the property into the City pursuant to Section 171.044, and the City has complied with all applicable requirements of Florida law in connection with this ordinance; now, therefore,

BE IT ORDAINED BY THE CITY COUNCIL OF THE CITY OF CLEARWATER, FLORIDA:

<u>Section 1</u>. The following-described property is hereby annexed into the City of Clearwater and the boundary lines of the City are redefined accordingly:

Lot 9, LESS AND EXCEPT the Easterly 32 feet thereof in Block 1 of VIRGINIA GROVE TERRACE, according to the map or plat thereof as recorded in Plat Book 37, Page 29 of the Public Records of Pinellas County, Florida;

(ANX2016-04014)

The map attached as Exhibit A is hereby incorporated by reference.

Section 2. The provisions of this ordinance are found and determined to be consistent with the City of Clearwater Comprehensive Plan. The City Council hereby accepts the dedication of all easements, parks, rights-of-way and other dedications to the public, which have heretofore been made by plat, deed or user within the annexed property. The City Engineer, the City Clerk and the Planning and Development Director are directed to include and show the property described herein upon the official maps and records of the City.

Section 3. This ordinance shall take effect immediately upon adoption. The City Clerk shall file certified copies of this ordinance, including the map attached hereto, with the Clerk of the Circuit Court and with the County Administrator of Pinellas County, Florida, within 7 days after adoption, and shall file a certified copy with the Florida Department of State within 30 days after adoption.

PASSED ON FIRST READING

PASSED ON SECOND AND FINAL READING AND ADOPTED

JUN 1 6 2016	
AUG 4 - 2016	

-geonencretekos

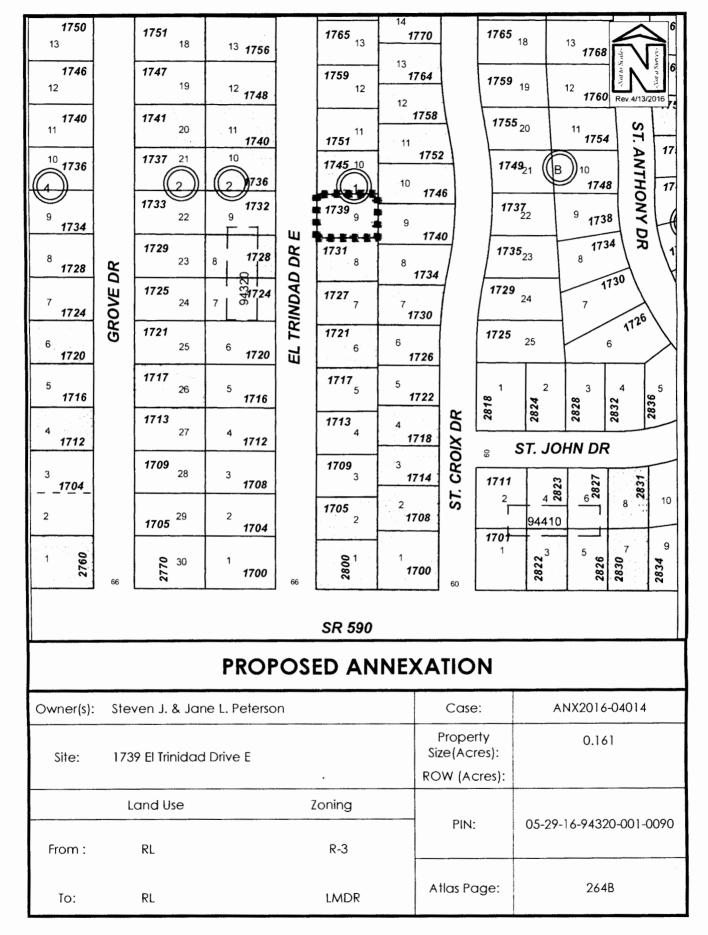
George N. Cretekos Mayor

Approved as to form:

Camilo A. Soto Assistant City Attorney Attest:

Rosemarie Call

City Clerk



ORDINANCE NO. 8907-16

AN ORDINANCE OF THE CITY OF CLEARWATER, FLORIDA, ANNEXING CERTAIN REAL PROPERTY LOCATED ON THE SOUTH SIDE OF SPRINGDALE STREET APPROXIMATELY 338 FEET EAST OF NORTH BETTY LANE, WHOSE POST OFFICE ADDRESS IS 1321 SPRINGDALE STREET, CLEARWATER, FLORIDA 33755, INTO THE CORPORATE LIMITS OF THE CITY, AND REDEFINING THE BOUNDARY LINES OF THE CITY TO INCLUDE SAID ADDITION; PROVIDING AN EFFECTIVE DATE.

WHEREAS, the owners of the real property described herein and depicted on the map attached hereto as Exhibit A have petitioned the City of Clearwater to annex the property into the City pursuant to Section 171.044, and the City has complied with all applicable requirements of Florida law in connection with this ordinance; now, therefore,

BE IT ORDAINED BY THE CITY COUNCIL OF THE CITY OF CLEARWATER, FLORIDA:

<u>Section 1</u>. The following-described property is hereby annexed into the City of Clearwater and the boundary lines of the City are redefined accordingly:

Lot 4, Block D, PINE RIDGE, according to the map or plat thereof, as recorded in Plat Book 28, Page 98, Public Records of Pinellas County, Florida;

(ANX2016-04015)

The map attached as Exhibit A is hereby incorporated by reference.

Section 2. The provisions of this ordinance are found and determined to be consistent with the City of Clearwater Comprehensive Plan. The City Council hereby accepts the dedication of all easements, parks, rights-of-way and other dedications to the public, which have heretofore been made by plat, deed or user within the annexed property. The City Engineer, the City Clerk and the Planning and Development Director are directed to include and show the property described herein upon the official maps and records of the City.

Section 3. This ordinance shall take effect immediately upon adoption. The City Clerk shall file certified copies of this ordinance, including the map attached hereto, with the Clerk of the Circuit Court and with the County Administrator of Pinellas County, Florida, within 7 days after adoption, and shall file a certified copy with the Florida Department of State within 30 days after adoption.

PASSED ON FIRST READING

PASSED ON SECOND AND FINAL READING AND ADOPTED

JUN 1 6 2016

AUG 4 - 2016

-georiencretekos

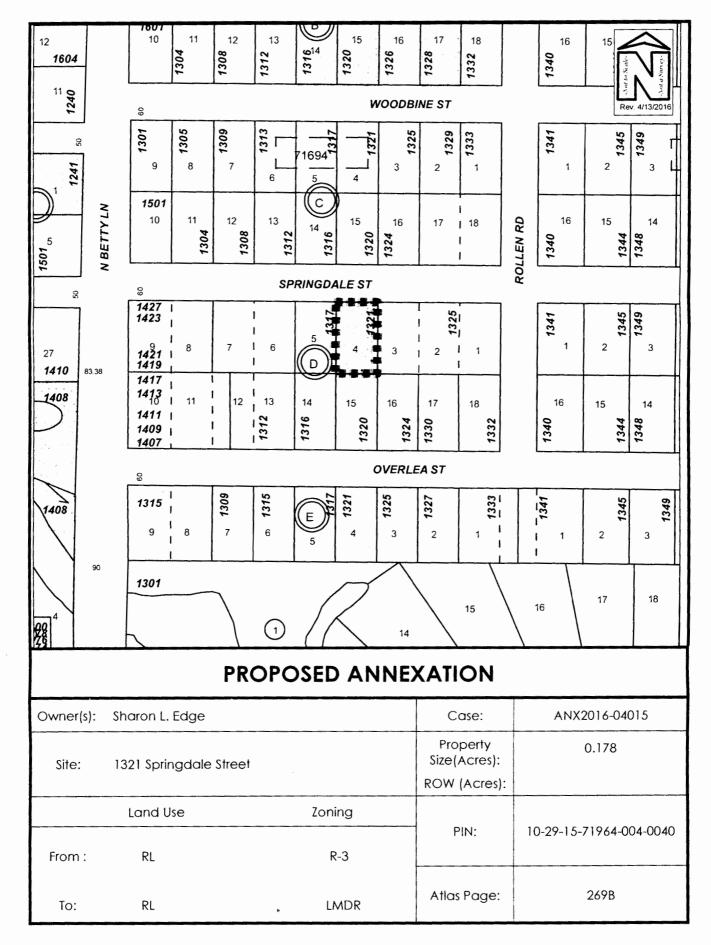
George N. Cretekos Mayor

Approved as to form

Camilo A. Soto Assistant City Attorney Attest:

Rosemarie Call

City Clerk



ORDINANCE NO. 8910-16

AN ORDINANCE OF THE CITY OF CLEARWATER, FLORIDA, ANNEXING CERTAIN REAL PROPERTY LOCATED ON THE SOUTHWEST CORNER OF LAKEVIEW ROAD AND FAIRFIELD DRIVE, WHOSE POST OFFICE ADDRESS IS 1300 FAIRFIELD DRIVE, CLEARWATER, FLORIDA 33764, INTO THE CORPORATE LIMITS OF THE CITY, AND REDEFINING THE BOUNDARY LINES OF THE CITY TO INCLUDE SAID ADDITION; PROVIDING AN EFFECTIVE DATE.

WHEREAS, the owner of the real property described herein and depicted on the map attached hereto as Exhibit A has petitioned the City of Clearwater to annex the property into the City pursuant to Section 171.044, Florida Statutes, and the City has complied with all applicable requirements of Florida law in connection with this ordinance; now, therefore,

BE IT ORDAINED BY THE CITY COUNCIL OF THE CITY OF CLEARWATER, FLORIDA:

<u>Section 1</u>. The following-described property is hereby annexed into the City of Clearwater and the boundary lines of the City are redefined accordingly:

Lot 1, Douglas Manor Park, a subdivision according to the plat thereof recorded at Plat Book 53, Page 19, in the Public Records of Pinellas County, Florida.

(ANX2016-04016)

The map attached as Exhibit A is hereby incorporated by reference.

Section 2. The provisions of this ordinance are found and determined to be consistent with the City of Clearwater Comprehensive Plan. The City Council hereby accepts the dedication of all easements, parks, rights-of-way and other dedications to the public, which have heretofore been made by plat, deed or user within the annexed property. The City Engineer, the City Clerk and the Planning and Development Director are directed to include and show the property described herein upon the official maps and records of the City.

Section 3. This ordinance shall take effect immediately upon adoption. The City Clerk shall file certified copies of this ordinance, including the map attached hereto, with the Clerk of the Circuit Court and with the County Administrator of Pinellas County, Florida, within 7 days after adoption, and shall file a certified copy with the Florida Department of State within 30 days after adoption.

PASSED ON FIRST READING

PASSED ON SECOND AND FINAL READING AND ADOPTED

JUN	1.6	2016
AUG	4 -	2016

Call

-georgencretelos

George N. Cretekos Mayor

Approved as to form

Camilo A. Soto Assistant City Attorney Attest:

Rosemarie Call City Clerk

