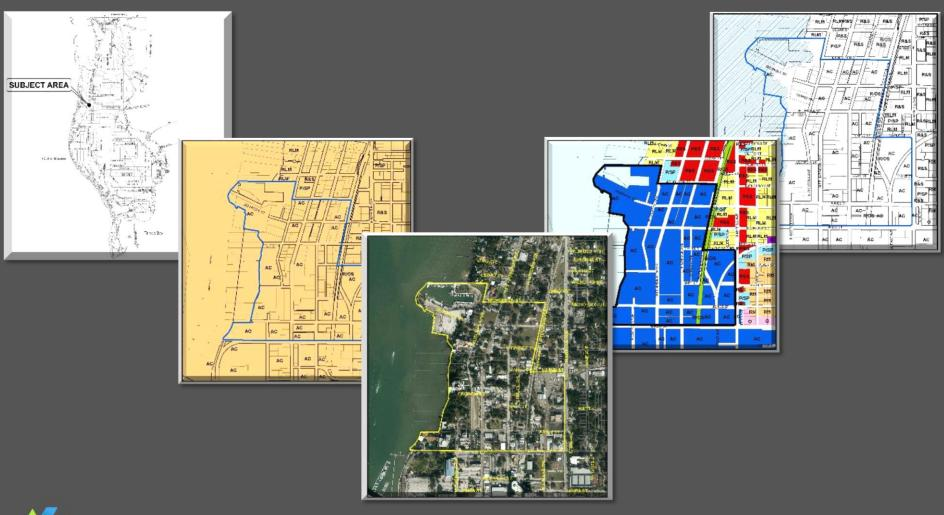


Countywide Planning Authority Countywide Plan Map Amendment

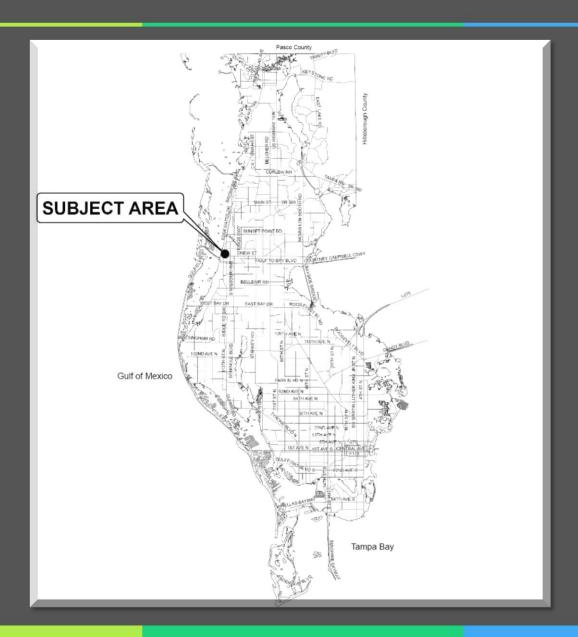
Case CW01-25 (Change No. 9-2016)
City of Clearwater
August 9, 2016

Location, Aerial, and Other Mapping



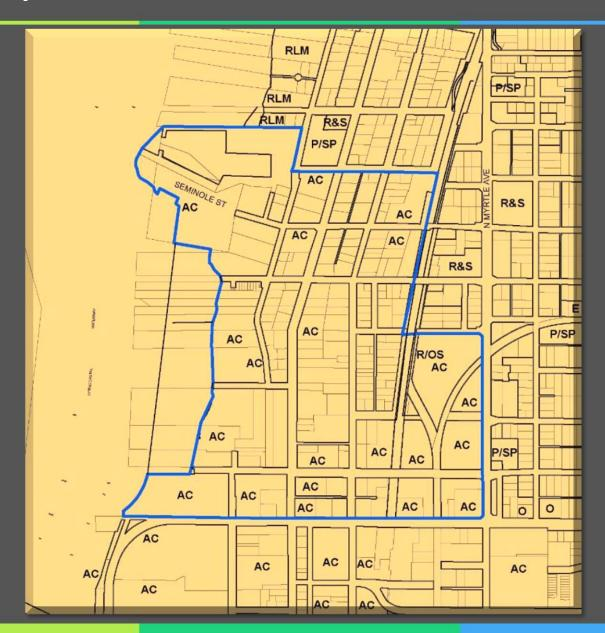


General Location





Site Map

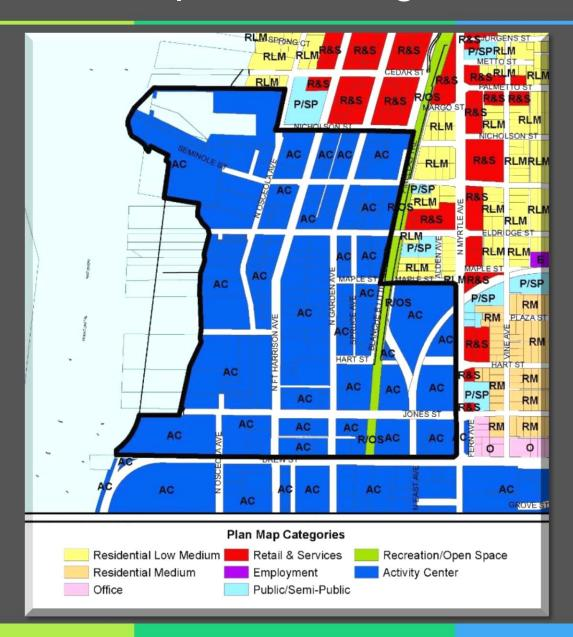




Aerial



Current and Proposed Categories





Coastal High Hazard Areas (CHHA)






Vacant Lot on Seminole St. and N. Osceola Ave.





Closed School North of Old Bay Character District





Property on Seminole Street





City Marina on west end of Seminole Street





Southeast of Seminole St. and N. Garden Ave.





Findings and Recommendation

- Staff recommends approval.
- Consistent with the Countywide Rules, and reviewed against the Countywide Considerations:
 - Consistent with the utilization of this category; and
 - Will not significantly impact other Countywide Considerations.

