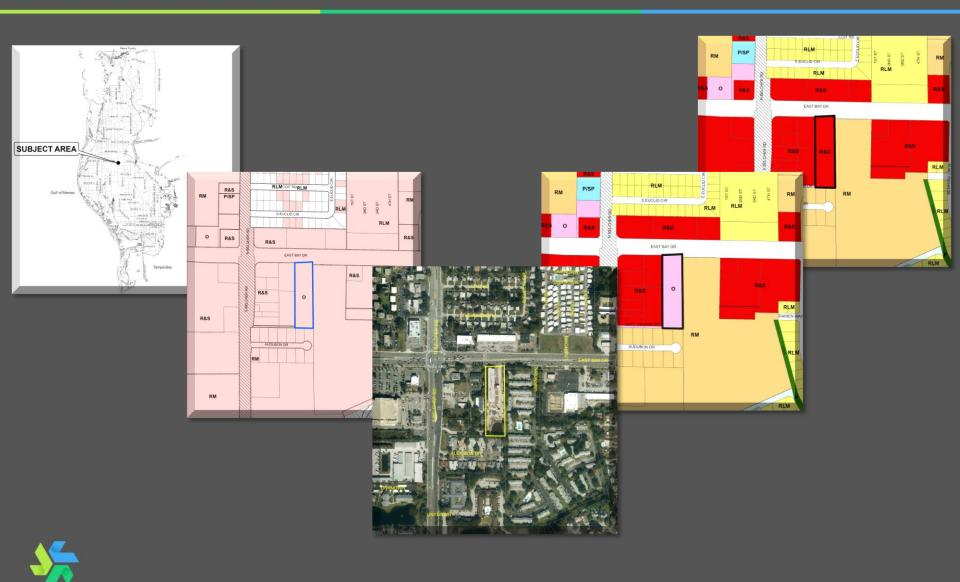


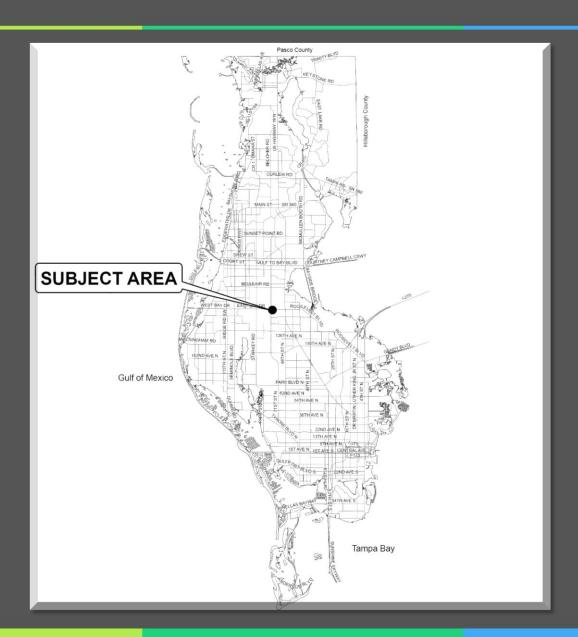
# Countywide Planning Authority Countywide Plan Map Amendment

Case CW16-20 City of Largo August 9, 2016

#### Location, Aerial, and Other Mapping

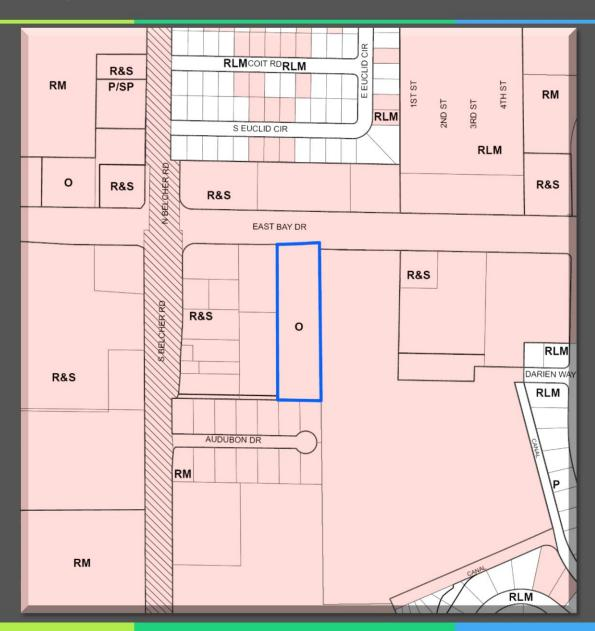


#### **General Location**



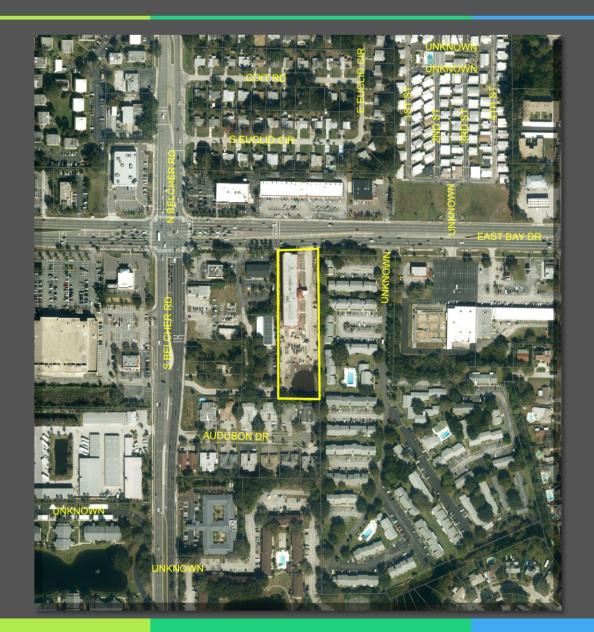


## Site Map (jurisdictions)



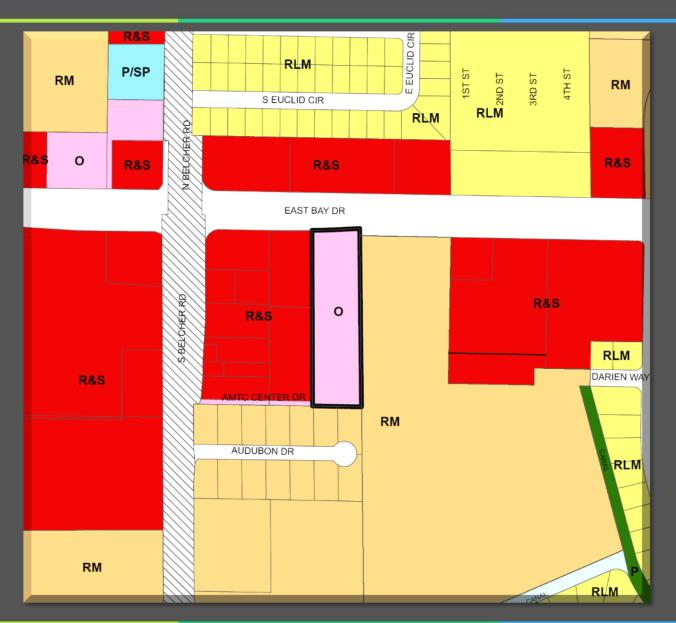


## Aerial





#### **Current Categories**





## Proposed Categories





#### Aerial





## Front Entrance of facility from East Bay Dr





## Transit shelters on property





## Property west of facility





## Second property west of facility





#### Looking west, secondary access to Belcher Rd





#### Property north of facility on East Bay Dr.





#### Findings and Recommendation

- Staff recommends approval.
- Consistent with the Countywide Rules, and reviewed against the Countywide Considerations:
  - Consistent with the utilization of this category; and
  - Will not significantly impact other Countywide Considerations.

