

# BOARD OF COUNTY COMMISSIONERS PINELLAS COUNTY, FLORIDA

315 Court Street Clearwater, FL 33756

Telephone: (727) 464-3458

FAX: (727) 464-4716

Ken Burke, CPA
Clerk of the County Court
Recorder of Deeds
Clerk and Accountant of the Board of County Commissioners
Custodian of County Funds
County Auditor

April 8, 2025

THAT PORTION OF ROBERTS ROAD EXTENSION (COUNTY ROAD NUMBER Re: 36); DECLARED TO BE A PUBLIC ROAD IN BOARD IN BOARD OF COUNTY COMMISSIONERS MINUTES BOOK 18. PAGE 464. FILED ON AUGUST 15. 1944. BEING 40 FEET IN WIDTH, LYING BETWEEN A LINE 20 FEET EAST OF THE WEST LINE OF LOT 57 SECTION 24-27-15, TAMPA & TARPON SPRINGS LAND COMPANY SUBDIVISION. PB H1. PAGE 116. PINELLAS COUNTY PUBLIC RECORDS, AND THE NORTH AND SOUTH CENTER LINE OF SECTION 24-27-15, PINELLAS COUNTY, FLORIDA; AND THAT PORTION OF MACKS WAY ROAD (COUNTY ROAD NUMBER 86), DECLARED TO BE A PUBLIC ROAD IN BOARD OF COUNTY COMMISSIONER'S MINUTES BOOK 6. PAGE 41. FILED ON MAY 18. 1926. BEING 66 FEET IN WIDTH. LYING SOUTH OF THE EAST AND WEST CENTERLINE OF SECTION 24-27-15, ALONG THE NORTH AND SOUTH CENTER LINE OF SECTION 24-27-15, AND LYING EAST OF PALM HARBOR BOULEVARD (US HIGHWAY 19A), ALONG THE SOUTH BOUNDARY OF SECTIONS 23-27-15 AND 24-27-15. PINELLAS COUNTY, FLORIDA.

#### Dear Petitioner:

Enclosed herewith are recorded documents as evidence that the Board of County Commissioners approved the Petition to Vacate, as submitted, during its meeting of March 25, 2025.

Very truly yours,

KEN BURKE, CLERK

Bv:

Christian Eres, Deputy Clerk

Christian Tres

Encls.

c: Dane Craft, Real Estate Management Scott Jansen, Property Appraiser

A RESOLUTION OF THE BOARD OF COUNTY COMMISSIONERS OF PINELLAS COUNTY, FLORIDA: VACATING THAT PORTION OF ROBERTS ROAD **EXTENSION** (COUNTY ROAD NUMBER DECLARED TO BE A PUBLIC ROAD IN BOARD OF **COUNTY COMMISSIONERS MINUTES BOOK 18, PAGE** 464, FILED ON AUGUST 15, 1944, BEING 40 FEET IN WIDTH, LYING BETWEEN A LINE 20 FEET EAST OF THE WEST LINE OF LOT 57 SECTION 24-27-15, TAMPA & TARPON SPRINGS LAND COMPANY SUBDIVISION, PB H1, PAGE 116, PINELLAS COUNTY PUBLIC RECORDS, AND THE NORTH AND SOUTH CENTER LINE OF SECTION 24-27-15, PINELLAS COUNTY, FLORIDA; AND THAT PORTION OF MACKS WAY ROAD (COUNTY ROAD NUMBER 86), DECLARED TO BE A PUBLIC ROAD IN BOARD OF COUNTY COMMISSIONER'S MINUTES BOOK 6, PAGE 41, FILED ON MAY 18, 1926, BEING 66 FEET IN WIDTH, LYING SOUTH OF THE EAST AND WEST CENTERLINE OF SECTION 24-27-15, ALONG THE NORTH AND SOUTH **CENTER LINE OF SECTION 24-27-15, AND LYING EAST** OF PALM HARBOR BOULEVARD (US HWY 19A), ALONG THE SOUTH BOUNDARY OF SECTIONS 23-27-15 AND 24-27-15, PINELLAS COUNTY, FLORIDA; AND PROVIDING AN EFFECTIVE DATE.

WHEREAS, Pinellas County ("County") has petitioned this Board of County Commissioners ("Board") to vacate the following described property:

# Lands described in the legal description in Exhibit "A" and "B", attached hereto and fully incorporated herein; and

WHEREAS, the Petitioner has shown that the portions of County road rights of way as depicted in Exhibits "A" and "B" will not affect the ownership or right of convenient access of persons owning other parts of the subdivision; and

WHEREAS, Section §336.09, Florida Statutes authorizes this Board to vacate roads and streets and any right of Pinellas County and the public in any land or interest therein; and

WHEREAS, the Board finds that the portions of the above-described property that are the subject of this Resolution no longer serve a public purpose and are a proper subject for vacation pursuant to Section §336.09, Florida Statutes. KEN BURKE, CLERK OF COURT

AND COMPTROLLER PINELLAS COUNTY, FL INST# 2025103555 04/08/2025 09:15 AM OFF REC BK: 23121 PG: 2536-2543 DocType:GOV

NOW THEREFORE, BE IT RESOLVED by the Board of County Commissioners of Pinellas County, Florida that:

- 1. The portions of County Road rights of way depicted in Exhibits "A" and "B" will be vacated, insofar as this Board has the authority to do so pursuant to Section 336.09, Florida Statutes.
- 2. To the extent that the vacated area overlaps with any other public easement or rights-ofway created by deed, plat, petition, maintenance, or otherwise, the subject vacation will have no effect thereon.
- 3. The Clerk will record this Resolution in the Public Records of Pinellas County, Florida.
- 4. This Resolution will become effective upon recordation in the public records of Pinellas County, Florida.

In a regular meeting duly assembled on the 25th day of March, 2025,			
Commissioner _	Eggers	offered the foregoing Re	solution and moved its adoption,
which was seconded by Commissioner		Scherer	, and upon roll call the vote was:
AYES:	Scott, Eggers, Latvala	a, Nowicki, and Scherer.	
NAYS:	None.		
Absent and not voting: Flowers and Peters.			

I, Kenneth P. Burke, Clerk of the Circuit Court and Clerk Ex-Officio, Board of County Commissioners, do hereby certify that the above and foregoing is a true and correct copy of the original as it appears in the official files of the Board of County Commissioners of Pinellas County.

Florida. Witness my hand and seal of said County FL this

20

KENNETH P. BURKE, Clerk of the Circuit Court Ex-Officio Clerk of the Board of County Commissioners, Pinellas County, Florida

7:50am ı SilDivisions\Survey\Survey\SFN Projects\sfn0945\sfn0945\_00184\Dwg\P001\_SD.dwg, Dec 02,

PINELLAS COUNTY PUBLIC WORKS SURVEY AND MAPPING DIVISION 22211 U.S. HIGHWAY 19 N. CLEARWATER, FLORIDA 33765-2328 PHONE # (727) 464-8904



## SECTION 24, TOWNSHIP 27 SOUTH, RANGE 15 EAST DESCRIPTION

That portion of Roberts Road Extension (County Road Number 36), declared to be a public road in Board of County Commissioners Minutes Book 18, Page 464, filed on August 15, 1944, being 40 feet in width, lying 20 feet on each side of the following described centerline:

Commence at the Northwest corner of Lot 57, lying in Section 24, Township 27 South, Range 15 East, TAMPA & TARPON SPRINGS LAND COMPANY SUBDIVISION. according to the plat thereof as recorded in Plat Book 1, Page 116, Public Records of Hillsborough County, Florida, of which Pinellas County was formerly a part; thence South, along the West line of said Lot 57, to the Southwest corner of said Lot 57; thence East, 20 feet along the South line of said Lot 57 to the POINT OF BEGINNING; thence continue East, along the South line of said Lot 57 to the intersection with the North and South centerline of said Section 24 and the POINT OF TERMINUS.

Additions or deletions by other than the Professional Surveyor and Mapper in responsible charge are prohibited. Sketch and/or Description has been electronically signed and sealed using a digital signature and date. Printed copies of this document are not considered signed and sealed and the signature must be verified on any electronic copies.

The above Sketch and Land description was prepared under my supervision and is true and correct to the best of my knowledge and belief.

7024.12.02 12:39:18 -05'00'

GEORGE A. SHIMP III. PROFESSIONAL SURVEYOR AND MAPPER LICENSE NUMBER: 6137, STATE OF FLORIDA


P.I.D.: S.F.N.: 0945\_00184 002411B

CALCULATED BY: AZ

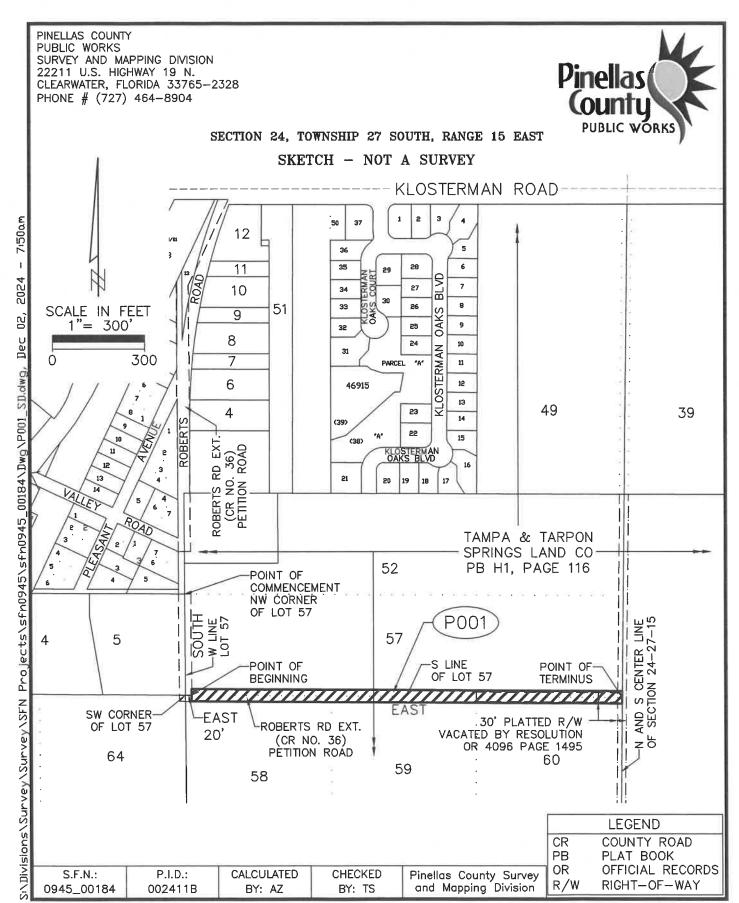
CHECKED BY: TS

Pinellas County Survey and Mapping Division

DATE



Parcel No.: P001 SHEET 01 OF 02



Parcel No.: P001

EXHIBIT "A"

SHEET 02 OF 02

7:51am 2024 0 0 0 SilDivisions\Survey\Survey\SFN Projects\sfn0945\sfn0945\_00184\Dwg\P002\_SD.dwg, Dec PINELLAS COUNTY PUBLIC WORKS SURVEY AND MAPPING DIVISION 22211 U.S. HIGHWAY 19 N. CLEARWATER, FLORIDA 33765-2328 PHONE # (727) 464-8904



## SECTIONS 24 & 25, TOWNSHIP 27 SOUTH, RANGE 15 EAST DESCRIPTION

That portion of Macks Way Road (County Road Number 86), declared to be a public road in Board of County Commissioners Minutes Book 6, Page 41, filed on May 18, 1926, being 66 feet in width, lying 33 feet on each side of the following described centerline:

BEGIN at the Center of Section 24, Township 27 South, Range 15 East, Pinellas County, Florida, on Klosterman Road; thence South 1/2 mile to the section line between Sections 24 and 25; thence West, along the section line between Sections 24 and 25 to Palm Harbor Boulevard (US Hwy 19A) formerly known as the Dixie Highway (State Road 15) and the POINT OF TERMINUS.

Additions or deletions by other than the Professional Surveyor and Mapper in responsible charge are prohibited. Sketch and/or Description has been electronically signed and sealed using a digital signature and date. Printed copies of this document are not considered signed and sealed and the signature must be verified on any electronic copies.

The above Sketch and Land description was prepared under my supervision and is true and correct to the best of my knowledge and belief.

TIT 2024.12.02 12:41:18 -05'00'

GEORGE A. SHIMP III, PROFESSIONAL SURVEYOR AND MAPPER

LICENSE NUMBER: 6137, STATE OF FLORIDA


CALCULATED S.F.N.: P.I.D.: 0945\_00184 002411B

BY: AZ

CHECKED BY: TS

Pinellas County Survey and Mapping Division

DATE



Parcel No.: P002 SHEET 01 OF 02

PINELLAS COUNTY PUBLIC WORKS SURVEY AND MAPPING DIVISION Pinellas 22211 U.S. HIGHWAY 19 N. CLEARWATER, FLORIDA 33765-2328 PHONE # (727) 464-8904 **PUBLIC WORKS** SECTIONS 24 & 25, TOWNSHIP 27 SOUTH, RANGE 15 EAST SKETCH - NOT A SURVEY E/W CENTER LINE OF KLOSTERMAN ROAD SECTION 24-27-15 7:51am POINT OF BEGINNING CENTER OF SEC. 24-27-15 30' PLATTED R/W 2024 VACATED BY RESOLUTION OR 4482 PG 1381 SCALE IN FEET 92, 15' UTILITY EASEMENT 1"= 500 OR 4488 PG 1731 Dec 39  $I \vdash \vdash \vdash$ 15' UTILITY EASEMENT 500 0 MILE SD.dwg, OR 4488 PG 1730 49 00184\Dwg\P002 OTAL HOUNT SO 유 5 56 52 SOUTH N/S CENTER LINE SECTION 24-27-1 SECTION 5 4 57 61 PINELLAS. jects\sfn0945\sfn0945\_ 30' PLATTED R/W VACATED BY RESOLUTION OR 4096 PG 1495 TAMPA & TARPON SPRINGS LAND COT 62 PB H1, PAGE 116 43 44 58 59 60 63 64 P002 PALM POINT OF Pro SECTION LINE **TERMINUS** SECTION 24 991191919191919 S:\Divisions\Survey\Survey\SFN SECTION WEST 26 MACKS WAY ROAD 15' & 30' PLATTED R/W SECTION 2 SECTION (CR NO. 86) & 66' R/W PETITION ROAD LEGEND VACATED BY RESOLUTION OR 11352 PG 1055 CR COUNTY ROAD OR OFFICIAL RECORDS BOOK PB PLAT BOOK PG(S) PAGE R/W RIGHT-OF-WAY SEC. **SECTION** P.I.D.: CALCULATED CHECKED S.F.N.: Pinellas County Survey 0945\_00184 and Mapping Division 002411B BY: AZ BY: TS

EXHIBIT \_\_\_\_

Parcel No.: P002 SHEET 02 OF 02 Serial Number 25-00951N



Published Weekly Clearwater, Pinellas County, Florida

COUNTY OF PINELLAS

#### STATE OF FLORIDA

Before the undersigned authority personally appeared Kelly Martin who on oath says that he/she is Publisher's Representative of the Business Observer a weekly newspaper published at Clearwater, Pinellas County, Florida; that the attached copy of advertisement,

being a Proposed Petition to Vacate

in the matter of Public Hearing on March 25, 2025 at 6:00pm

in the Court, was published in said newspaper by print in the

issues of 3/7/2025, 3/14/2025

Affiant further says that the Business Observer complies with all legal requirements for publication in chapter 50, Florida Statutes.

\*This Notice was placed on the newspaper's website and floridapublicnotices.com on the same day the notice appeared in the newspaper.

Sworn to and subscribed, and personally appeared by physical presence before me,

14th day of March, 2025 A.D.

by Kelly Whatin who is personally known to me.

Notary Public, State of Florida (SEAL)

Pamela A Nelson Comm.: HH 277515 Expires: Aug. 23, 2026 Notary Public - State of Florida PROPOSED PETITION TO VACATE

THAT PORTION OF ROBERTS, ROAD EXTENSION (COUNTY ROAD NUMBER 86), DECLARED TO BE A FIRLIC ROAD, IN BOARD OF COUNTY COMMISSIONERS MINUTES BOOK IS, PACE 464, PHED ON AUGUST 16, 1944, BEING 40 FEET IN WIMEL, LEING RUWERS A LINE 30 FEET EAST OF THE WEST TIME OF LOT 37 SECTION 32 27. 15. TANNA & TARRON SPEINGS, LAND COMMANS, SURDIVISION, PF SE, PACE 18, PINELIAS, COUNTY TUBLIC RECORDS, AND THE NORTH AND SOUTH CENTER LINE OF SECTION 32 27.45. PINELIAS, COUNTY FURLIAS, COUNTY SECTION 342745, AND THE LANGE, SOUTH OF THE EAST AND WEST CENTERLINE, OF SECTION 342745, AND THEN EAST OF PALM HARBOR BOULEVARD (US ENVY 194A), ALONG THE BOUTH BOUNDARY OF SECTIONS 28-27-16 AND 24-27-16, PINELLAS, COUNTY, FLORIDA.

UNEX. HURUM.

estima can be sent to the Pinellas County Building and Development Review Services Management Section, Johnson at Month Street, Routh Thorn Clearwater, all positiontovacate Cipinellas gover by calling (227) 364 4013.

KEV BURKE, CLERKETO.

March 7, 14, 2025

25-00951N

Serial Number 25-01461N



## Published Weekly Clearwater, Pinellas County, Florida

#### COUNTY OF PINELLAS

#### STATE OF FLORIDA

Before the undersigned authority personally appeared <u>Kelly Martin</u> who on oath says that he/she is Publisher's Representative of the Business Observer a weekly newspaper published at Clearwater, Pinellas County, Florida; that the attached copy of advertisement,

### being a Public Notice

in the matter of Resolution adopted on March 25, 2025 vacating property

in the Court, was published in said newspaper by print in the

issues of 4/4/2025

Affiant further says that the Business Observer complies with all legal requirements for publication in chapter 50, Florida Statutes.

\*This Notice was placed on the newspaper's website and floridapublicnotices.com on the same day the notice appeared in the newspaper.

#### PUBLIC NOTICE

You will please take notice that the Pinellas County Board of County Commissioners at its regular meeting of March 25, 2025, in 333 Chestnut Street, Palm Room, Pinellas County Communications Building, Clearwater, Florida 33756, adopted a resolution vacating the following legally described property as petitioned by Pinellas County.

THAT PORTION OF ROBERTS ROAD EXTENTION (COUNTY ROAD NUMBER 36), DECLARED TO BE A PUBLIC ROAD IN BOARD OF COUNTY COMMISSIONERS MINUTES BOOK B, PAGE 464, FILED ON AUGUST 15, 1944, BEING 40 FRET IN WIDTH, LYING BETWEEN A LINE 20 FRET EAST OF THE WEST LINE OF LOT 57 SECTION 24-27-15, TAMPA & TARPON SPRINGS LAND COMPANY SUBDIVISION, PB H1, PAGE 116, PINELLAS COUNTY PUBLIC RECORDS, AND THE NORTH AND SOUTH CENTER LINE OF SECTION 24-27-15, PINELLAS COUNTY, FLORIDA AND THAT PORTION OF MACKS WAY ROAD (COUNTY ROAD NUMBER 86), DECLARED TO BE A FUBLIC ROAD IN BOARD OF COUNTY COMMISSIONER'S MINUTES BOOK 6, PAGE 41, FILED ON MAY 18, 1926, BEING 66 FRET IN WIDTH, LYING SOUTH OF THE EAST AND WEST CENTERLINE OF SECTION 24-27-15, ALONG THE NORTH AND SOUTH CENTER LINE OF SECTION 24-27-15, AND LYING EAST OF PALM HARBOR BOULEVARD (US HWY 19A), ALONG THE SOUTH BOUNDARY OF SECTIONS 23-27-15 AND 24-27-15, FINELLAS COUNTY, FLORIDA.

KEN BURKE, CLERK TO THE BOARD OF COUNTY COMMISSIONERS By: Derelynn Revie, Deputy Clerk

April 4, 2025

25-01461N

Kelly Martin

Sworn to and subscribed, and personally appeared by physical presence before me,

4th day of April, 2025 A.D.

by Kelly Martin who is personally known to me.

Notary Public, State of Florida (SEAL)

