

# **Countywide Planning Authority**

Case CW 22-22 – Safety Harbor

December 13, 2022

# Local Government Request

### **Subject Property**

- Approximately 3.6 acres
- 3404 and 3406 Enterprise Road

#### Existing Countywide Plan Map Category (future land use)

Residential Very Low (3.6 acres)

#### Proposed Countywide Plan Map Category (future land use)

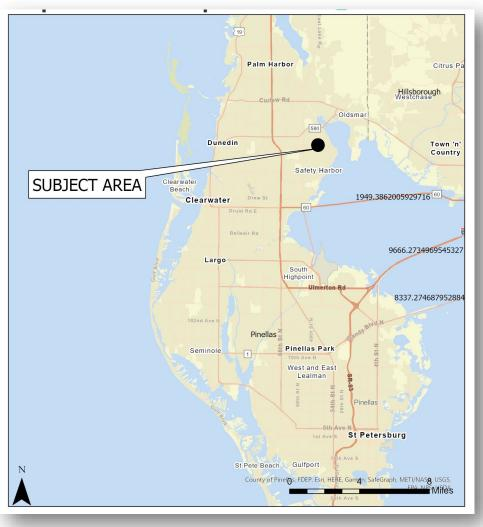
Residential Low Medium (3.6 acres)

Existing Use(s): Closed landscape nursery

**Proposed Use(s):** Single family detached residential dwellings



### Location







# **Site Aerial Photos**





### **Site Street Photos**



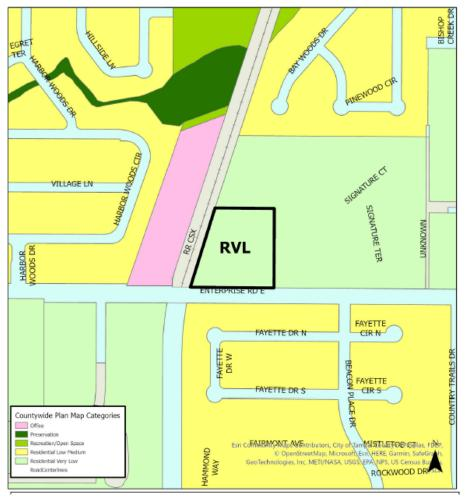
Looking northwest from Enterprise Road

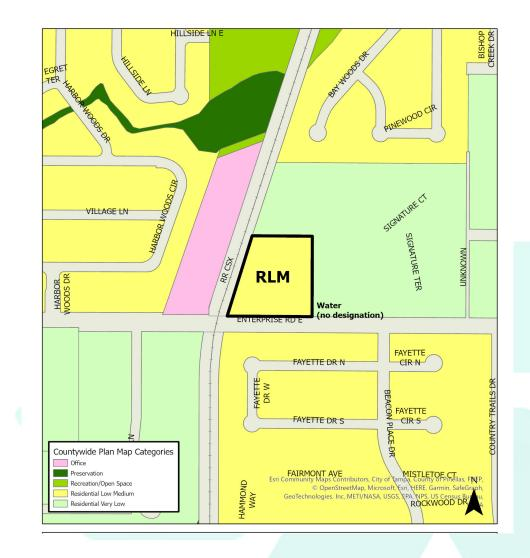


Looking northeast from Enterprise Road



# **Countywide Plan Map Designation**







### Recommendation

### **Proposed Countywide Plan Map Amendment**

- Surrounding area is consistent with the locational characteristics for the proposed category (mix of professional office and residential uses).
- Residential density standards are increasing but remain consistent with the low-density/large lot character of the area.
- Proposed map amendment is consistent with the relevant Countywide Considerations.

### Planners Advisory Committee recommends approval

Forward Pinellas Board recommends approval (11-0 vote)

