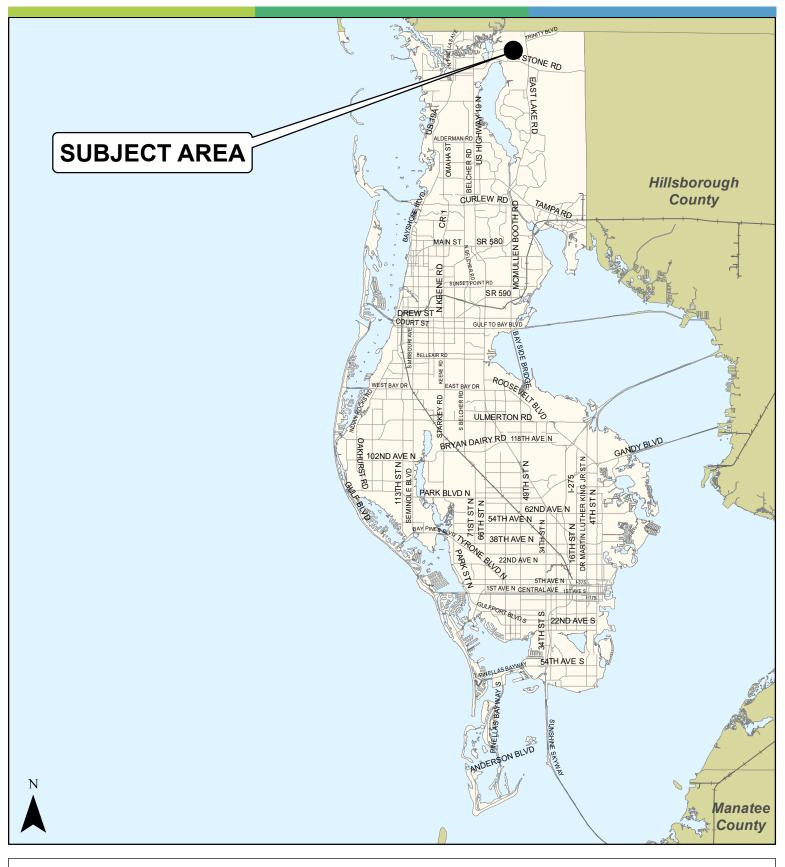
Case CW22-08 Map 1: Location Map

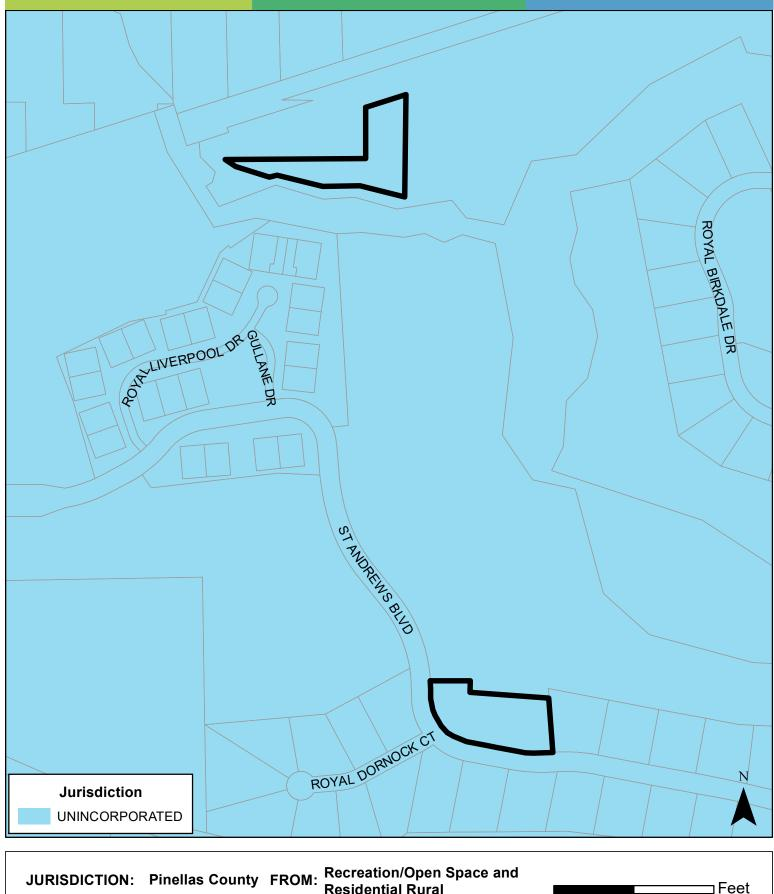




JURISDICTION: Pinellas County FR				Miles
AREA: 2.86 Acres (1.43 Acres Each)	TO: Residential Rural and Recreation/Open Space	0	4	8

Case CW22-08 Map 2: Jurisdictional Map





AREA: 2.86 Acres (1.43 Acres Each)

TO: Residential Rural TO: Residential Rural and Recreation/Open Space

		Fee
2	50	500

0

Case CW22-08 Map 3: Aerial Map

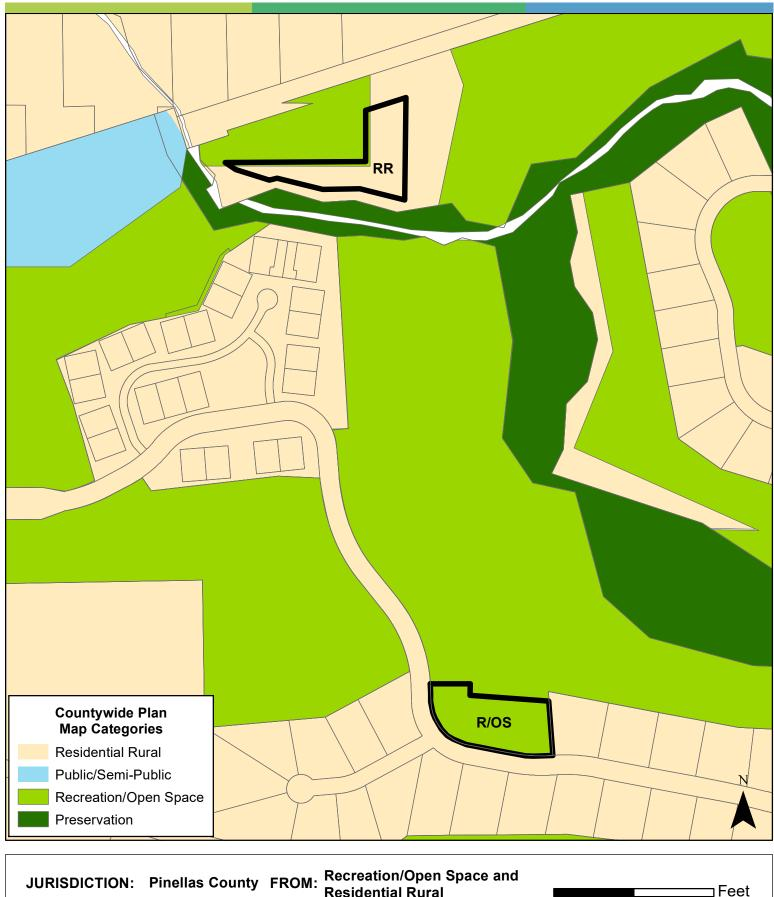




JURISDICTION: Pinellas County FROM	A: Recreation/Open Space and Residential Rural			Feet
AREA: 2.86 Acres (1.43 Acres Each) T	O: Residential Rural and Recreation/Open Space	0	250	500

Case CW22-08 Map 4: Current Countywide Plan Map





	AREA: 2.86 Acres (1.43 Ac	cres Each) TO: R
--	---------------------------	------------------

Residential Rural Residential Rural and Recreation/Open Space

250	500

0

Case CW22-08

Map 5: Proposed Countywide Plan Map



250

500

0



TO: Residential Rural and

Recreation/Open Space

AREA: 2.86 Acres (1.43 Acres Each)